



# 2021

**Provincial General Election** 

# REPORT



November 10, 2021

The Honourable Derek Bennett Speaker of the House of Assembly First Floor, East Block Confederation Building St. John's, NL A1B 4J6

#### Honourable Speaker:

In accordance with Section 214 of the **Elections Act, 1991**, I am pleased to submit my report on Newfoundland and Labrador's 51<sup>st</sup> General Election, the 22<sup>md</sup> since Confederation, held on February 13, 2021.

This statistical report includes an overview of the election, lists of election officials, candidates, elected MHA's, and electoral boundaries, as well as poll by poll results by electoral district.

The Election Finance Report respecting candidates' expenditures for the 2021 General Election will be tabled under separate cover.

Sincerely yours,

Bruce Chaulk Chief Electoral Officer

### **CONTENTS**

INTRODUCTION	
2021 Election Quick Facts	5
Election Timing	6
Order of an Election	8
Voting Options	11
Official List of Electors	12
Voting Statistics	
Official Results	14
Public Awareness —	
NEW INITIATIVES	
Online Special Ballot Application ————————————————————————————————————	15
New Electoral Management System ————————————————————————————————————	16
Engagement of External Call Center	
ELECTION COSTS	
ISSUES AND CHALLENGES	
Voting and Election Worker Safety & Confidence	
Weather-Related Impacts	
Special Ballot Voting	
Political Involvement with Special Ballot Process	22
LOOKING AHEAD	
ELECTION OFFICIALS	27
NOMINATED CANDIDATES	33
OFFICIAL ELECTION RESULTS	37
ELECTORAL DISTRICT MAPS, BOUNDARIES AND VOTING SUMMARIES	45
HISTORICAL GENERAL ELECTION STATISTICS (1949-2015)	
APPENDICES	
Appendix A	35

#### INTRODUCTION

Elections Newfoundland and Labrador (Elections NL), also referred to as the Office of the Chief Electoral Officer, is an independent, non-partisan, office of the House of Assembly responsible for the administration of provincial elections, by-elections and plebiscites. Elections NL administered the province's 51st provincial General Election (herein referred to as the 'election') on February 13, 2021.

This report summarizes the results of the election and provides a narrative of the procedures followed to execute Newfoundland and Labrador's first election under a global pandemic and the challenges experienced province-wide.

#### 2021 Election Quick Facts:

- On Friday, January 15, 2021, The Honourable Judy May Foote, P.C., O.N.L., Lieutenant Governor of Newfoundland and Labrador, dissolved the 49th General Assembly and issued a proclamation directing the Chief Electoral Officer to issue writs of election to all provincial Returning Officers.
- The date chosen for the election was Saturday, February 13, 2021.
- At the time of dissolution, there were 40 electoral districts in Newfoundland and Labrador
- Standings in the House of Assembly upon dissolution was: 19 Liberal Members, 15 Progressive Conservative Members, 3 New Democratic Members and 3 non-affiliated Members.
- The election was conducted based on the boundaries as defined in the Electoral Boundaries Act that received Royal Assent on June 18, 2015.
- For the February 13 General Election, there was a total of 127 officially nominated candidates: 40 from the Liberal Party, 40 from the Progressive Conservative Party, 33 from the New Democratic Party, six from the NL Alliance Party and eight non-affiliated candidates
- Of the 127 officially nominated candidates, 41 were women (32.3%), 85 were men (66.9%) and there was one non-binary candidate (0.8%).
- A total of 262 polling stations were used during the election (159 Advance Polls, 40 Election Day Special Ballot Polls<sup>1</sup>, 40 Special Ballot polls in each Returning Office, seven Satellite Special Ballot offices and 16 Remote Special Ballot offices).
- The election resulted in 22 Liberal Party candidates, 13 Progressive Conservative Party candidates, two New Democratic candidates, and

<sup>1</sup> The postponement of in-person voting on polling day (February 13) and subsequent move to Special Ballot voting resulted in the cancellation of approximately 1500 regular polls. In this special case and for the purpose of reporting, the Special Ballot vote has one Election Day poll per district, resulting in 40 Special Ballot polls.

three non-affiliated candidates being returned to the House of Assembly

- Of those elected, 31 are men (77.5%) and 9 are women (22.5%).
- 39 Members were officially sworn into office on April 12, 2021
- Ms. Alison Coffin requested a judicial recount on April 1 for the district of St. John's East Quidi Vidi as there was a difference of 53 votes between herself, the New Democratic Party candidate, and the Liberal Party candidate, Mr. John Abbott. The judicial recount application was rejected by the Supreme Court.
- The elected Member, Mr. John Abbott, was affirmed on May 18.
- A controverted election application was filed by Ms. Coffin on April 12 for the district of St. John's East Quidi Vidi.
- A controverted election application was filed by Mr. Jim Lester on April 14 for the district of Mount Pearl North.
- A controverted election application was filed by Sheila Fitzgerald on April 14 for the district of St. Barbe L'Anse aux Meadows.
- The Liberal Party received 86,180 votes (48.3% of the valid votes cast); the Progressive Conservative Party received 69,314 (38.8%); the New Democratic Party received 14,324 (8.0%); the NL Alliance received 557 (0.3%) and the non-affiliated candidates received 8,257 (4.6%);
- On the final revised voters list prepared for polling day, there were 372,037 registered electors. In total, 191,076 registered electors voted, which represents a turnout of 51.4%.

#### **Election Timing**

Newfoundland and Labrador has fixed date elections. Section 3 of the **House of Assembly Act** outlines the fixed date legislation:

- (2) A polling day at a general election shall be held on the second Tuesday in October, 2007 and afterward on the second Tuesday in October in the fourth calendar year following the polling day at the most recently held general election.
- (3) Notwithstanding subsection (2) and section 3.1, the polling day for a general election in 2015 shall be held on November 30, 2015.
- (4) Notwithstanding subsection (2), if, on April 1 in the year that a general election is to be held under that subsection, the Premier is of the opinion that the day that would be an ordinary polling day under that subsection is not suitable for that purpose because it overlaps

with a federal election, the Premier shall choose an alternative day in accordance with subsection (5) and shall provide advice to the Lieutenant-Governor that a general election be held on that alternative day.

(5) The last Monday in November in the fourth calendar year following the ordinary polling day for the most recently held general election is the alternative day referred to in subsection (4).

However, with the 2019 General Election resulting in a minority Liberal Government, the date of the next election was no longer certain. In addition, Premier Dwight Ball announced his intention to resign as Premier of Newfoundland and Labrador on February 17, 2020. The resignation then resulted in Section 3.1 of the House of Assembly Act to be invoked.

3.1 Where the leader of the political party that forms the government resigns his or her position as leader and as Premier of the province before the end of the third year following the most recent general election, the person who is elected by the party to replace him or her as the leader of the party and who is sworn in as the Premier of the province by the Lieutenant-Governor shall, not later than 12 months afterward, provide advice to the Lieutenant-Governor that the House of Assembly be dissolved and a general election be held.

Operating under the umbrella of the COVID-19 global pandemic, Elections NL began its pandemic election planning in March 2020. The plan was finalized in July 2020 and outlined procedures for in-person voting and polling station logistics; Special Ballot voting in the district offices and at Elections NL headquarters; election official training; and, general operations at Elections NL headquarters

Premier Ball officially left the role of Premier and Leader of the Liberal Party of Newfoundland and Labrador in August 2020, triggering a Liberal leadership race. Dr. Andrew Furey became the new leader of the Liberal Party of Newfoundland and Labrador. On August 19, 2020, Dr. Furey was sworn in as Newfoundland and Labrador's 14th Premier. In accordance with the **House of Assembly Act**, a general election was required to be called by August 19, 2021.

On September 7, 2020, Dwight Ball resigned as Member of the House of Assembly for the district of Humber – Gros Morne. A by-election was called immediately and was administered on October 6, 2020. The event marked Elections NL's first pandemic electoral election. Dr. Andrew Furey was elected as the new Member.

On January 15, 2021, Premier Andrew Furey visited Government House to request that Lieutenant Governor Judy Foote dissolve the 49th General Assembly and issue a proclamation directing the Chief Electoral Officer to issue writs of election to all provincial Returning Officers.

The election was to take place on Saturday, February 13, marking a 28 day writ period.

#### Order Of An Election

The issuance of election writs to all 40 provincial Returning Officers signals the beginning of the election period.

The Elections Act, 1991, prescribes several dates and deadlines. Specifically:

- Nomination day is held on the eighth day after the issuance of the proclamation. The deadline for the acceptance of nominations is 2:00 p.m. on nomination day. For the 2021 Provincial General Election, the deadline for nominations was 2:00 p.m. on Saturday, January 23.
- Advance Polls may be held on any of the seven days immediately preceding Election Day. The day for advance polling for the 2021 Provincial General Election was set as Saturday, February 6.
- In accordance with the Elections Act, 1991, Special Ballot applications may be accepted up to four weeks prior to the issue of the election writs. Special Ballot applications cannot be processed nor can Special Ballots be issued until the deadline for nominations has passed. For the 2021 Provincial General Election, Elections NL began accepting Special Ballot voting applications on Friday, January 15. Special Ballot applications began to be processed on Saturday, January 23 after 2:00 p.m. The original deadline to apply for a Special Ballot was Saturday, February 6 at 6:00 p.m.
- The Advance Polls were open throughout Newfoundland and Labrador on Saturday, February 6, 2021 from 8:00 a.m. until 8:00 p.m. (half an hour earlier in most of Labrador). Advance poll voting went smoothly and there was a significant increase in voting that day (approximately 58% more voters than at the Advance Polls in the 2019 General Election).
- On February 8, 9, 10 and 11, the province announced 11, 30, 53 and 100 new cases of COVID-19, respectively. On February 9, the Chief Medical Officer announced a two-week circut breaker effective February 10, 2021 at midnight for the St. John's metro area, and on February 12, new special measures orders for the St. John's vicinity and the province, as a whole, were announced. Public and media inquiries regarding the status of the election increased dramatically. Calls for the election to be postponed or cancelled dominated public discourse.
- On February 12, the Chief Electoral Officer invoked Section 10.1 of the Elections Act to suspend in person voting and to extend the deadline for Special Ballot voting (see appendix A). The election moved exclusively to vote-by-mail and Special Ballot voting was reopened. The new application deadline was Monday, February 15 at 8:00 p.m. The deadline to return a completed Special Ballot kit was Monday, March 1.
- On February 14, the Chief Electoral Officer extended the deadline to apply for a Special Ballot to Friday, February 19 at 8 p.m. The deadline to return voting packages was announced as Friday, March 5.

- After the deadline to apply for a Special Ballot passed (8:00 p.m. on February 19), the Chief Electoral Officer announced an extension to the time to return a completed Special Ballot kit. This came in response to concerns voiced from electors in more remote areas of the province where the potential for weather-related mail delays existed. Completed Special Ballot kits had to be post-marked by March 12 in order to be counted.
- On March 9, the Chief Electoral Officer announced the final deadline for receipt of a completed Special Ballot kit at Elections NL headquarters 4:00 p.m. on Thursday, March 25.
- The counting of Special Ballots began on March 6 at Elections NL headquarters. Ten teams of two people conducted the counting and scrutineers from three registered political parties were on site for the duration of the count. A video stream was made available for independent candidates who requested access to the count process for their own districts.
- The preliminary election results were announced on March 27, 2021.
- The Official Addition of the Votes took place on March 30, 2021. There were no changes to the results announced on March 27.

The following are the additional key dates that Elections NL established as its Election Calendar:

KEY DATES  2021 Provincial General Election				
Special Ballot Application Start Date (up to 4 weeks prior to the issuance of the Writ)	Officially began on January 15			
Election Writ Issued (based on 28 day election period)	Friday, January 15			
Official Nomination Day (Close of Nominations) (8th day after the issuance of the Writ)	Saturday, January 23 Deadline for nominations is 2:00 p.m.			
Special Ballot Voting Begins at Elections NL Special Ballot Voting Begins at District Returning Office	Saturday, January 23 after 3:00 p.m.			
Deadline to Apply for a Mail-In Ballot	Tuesday, February 2 at 4:00 p.m.			
Last Day to be Added to the Final Revised List	Saturday, February 6 @ 8:00 p.m.			
Advance Poll	<b>Saturday, February 6</b> 8:00 a.m 8:00 p.m.			
Deadline to apply for a Special Ballot at District Offices/Elections NL HQ	Saturday, February 6 @ 6:00 p.m.			
Deadline for Receipt of a Completed Special Ballot Kit at District Returning Offices	Sunday, February 7 @ 4:00 p.m.			
Deadline for Receipt of a Completed Special Ballot Kit at Elections NL	Tuesday, February 9 @ 4:00 p.m.			
Media Advertising Ends	Thursday, February 11 @ 11:59 p.m.			
Polling Day	<b>Saturday, February 13</b> 8:00 a.m 8:00 p.m.			
Official Addition of the Votes	Tuesday, February 16 @ 9:00 a.m.			

#### **Voting Options**

- Vote by mail Special Ballot applications were accepted beginning on January 15
- 159 Advance Polls were held on February 6
- 40 Special Ballot polls held at each district Returning Office
- 7 Satellite Special Ballot Offices were held in locations that met specific population criteria
- 16 Remote Special Ballot Offices were open in locations that met specific geographical and population criteria

In-person voting for the regular polls was cancelled and voting moved to strictly Special Ballot voting on February 12.

Advance polls were open for in-person voting on February 6 from 8:00 a.m. until 8:00 p.m. (half hour earlier in most of Labrador).

Seven Satellite Special Ballot Offices operated in the communities of:

- Springdale
- Bonavista
- Carbonear
- Deer Lake
- Lewisporte
- Marystown
- Glovertown

Satellite Special Ballot office hours were as follows:

Monday, Tuesday, Friday 9:00 a.m. -4:00 p.m. Wednesday, Thursday 9:00 a.m. -7:00 p.m. Saturday 11:00 a.m. -4:00 p.m. Sunday 1:00 p.m. -4:00 p.m.

Sixteen Remote Special Ballot offices operated in the communities of:

- Ramea
- Burgeo
- Cartwright
- L'Anse au Loup

159
Advance Polling locations

- Bell Island
- Centreville
- Fogo
- St. Alban's
- Buchans
- Trout River
- Churchill Falls
- Port Saunders
- Nain

Remote offices were open on Wednesdays and Thursdays from 3:00 p.m. – 7:00 p.m. and on Saturdays from 1:00 p.m. – 5:00 p.m.

#### **Official List Of Electors**

The Official Revised List of Electors for the 2021 General Election was certified on February 9. The revised list contained 372,037 total eligible electors across all 40 electoral districts.

A total of 17,611 electors were sworn in during the election. (38,491 were sworn in during the 2019 General Election.)



17,611

Number of new electors sworn in during the 51st General Election

#### **Voting statistics**

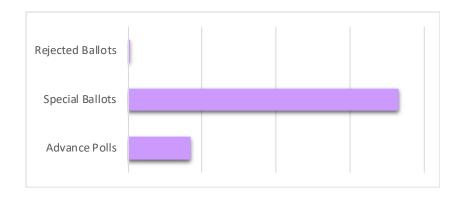
The total number of votes cast for the election was 191,076 with a voter turnout of 51.4 per cent.

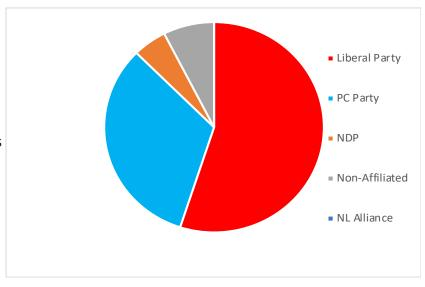
•	33,584	votes cast at <b>159</b> advance polls
•	157,492	total Special Ballot issued
•	191,076	total votes cast
•	145,141	Special Ballots Counted
•	1,282	rejected ballots
•	1,464	rejected blue declaration envelopes
•	480	received after deadline
•	78	received incomplete
•	9,047	Special Ballots issued but not returned
•	157,492	total Special Ballots issued

The election returned 22 Liberal, 13 Progressive Conservative, three Non-Affiliated, two New Democratic members to the House of Assembly. The vote was distributed as follows:

1. Liberal Party	48.3%
2. Progressive Conservative Party	38.8%
3. New Democratic Party	8.0%
4. Non-Affiliated	4.6%
5. NL Alliance	0.3%

Of those elected, 31 are men (77.5%) and nine are women (22.5%).





#### **Official Results**

The official addition of the votes, held three days after the election, is a legislatively required procedure that, typically, the Returning Officer for each district oversees. During the official addition, the official documents on which the election results were recorded in the polls on election night are removed from each ballot box and are re-calculated to provide the official election results.

For the 2021 General Election, the official addition of the votes was held at Elections NL headquarters in St. John's. The results of all 40 districts were officiated on March 30 with no changes to the preliminary results released on March 27.

Thirty-nine Members were sworn into office on April 12. The Member for St. John's East – Quidi Vidi, John Abbott, was later affirmed on May 18.

#### **Public Awareness**

Elections NL successfully administered its first pandemic event in September 2020 – a by-election in the district of Humber - Gros Morne. The by-election received significant public and media interest as Premier Andrew Furey was running to secure a seat in the legislature. As a result,

Elections NL was able to publicize its pandemic preparedness and resulting success.

Elections NL created an advertising strategy which included the slogan, "Vote Early, Vote Your Way." The thought behind this messaging was an acknowledgment of public reluctance and safety concerns around voting during a pandemic and encouraging early voting by Special Ballot or Advance Polls. This message was used consistently in advertisements on radio, in print, in online ads and on Twitter.

COVID-19's presence in Newfoundland and Labrador rapidly worsened during the election writ period. As a result, Elections NL had to adjust its advertising plan numerous times to update key dates and deadlines.



- Vote at the Advance Poll on Saturday, February 6
- · Vote on Election Day on Saturday, February 13

To find out how to vote by mail or for more information on these voting options, call 1-877-729-7987 or visit www.elections.gov.nl.ca

#### **NEW INITIATIVES**

After the 2019 Provincial General Election resulted in a minority government, Elections NL consciously maintained most processes and procedures to ensure electoral readiness. Improvements were made where needed; any significant changes were in response to the COVID-19 pandemic.

#### Increased Staff at Elections NL Headquarters, District Office and Voting Locations

Additional staff were hired at Elections NL headquarters in several different capacities: to coordinate with the district offices, to facilitate the

mailing of Special Ballot kits to applicants and to coordinate warehouse operations and local deliveries.



District office staff were given COVID-19 training modules and were able to hire additional staff for both their Returning Office locations and their polling stations. The extra staff at the Returning Office included an extra administrative role, to facilitate social distancing, provide hand sanitizer, prepare the voting booth and assist electors with completing Special Ballot applications.

Additional staff at the polling stations were called Poll Assistants. There was one Poll Assistant assigned at the entrance of each voting location who was responsible for providing hand sanitizer to all electors and

masks to anyone who needed them. They also assisted in directing electors inside and managing social distancing. Additionally, there was one Poll Assistant assigned to each polling station inside the building. These people were responsible for sanitizing the voting booth and removing used pencils after each voter.

#### **Online Special Ballot Application**

Prior to the 2021 general election, an elector could not apply to vote by Special Ballot on the Elections NL website. The process required the elector to complete a form and then submit an image of the form with the required identification as attachments in an email. To streamline this process, Elections NL worked with the Office of the Chief Information Officer (OCIO) to create a web form to allow an elector to complete the application and attach identification through the website.

New Initiatives 15

#### **New Electoral Management System**

Elections NL deployed a new Electoral Management System during the 2021 General Election to meet the demands of Special Ballot voting, particularly after the suspension of in-person voting. VoterView is an election management software used by other provincial and municipal election agencies across Canada. The software provided faster Special Ballot application processing times than the existing election management software and allowed elections staff to safely process applications remotely.

During the counting of Special Ballots, the VoterView software allowed Elections NL to use scanners to electronically strike electors as having voted. In addition, the software identified duplicate ballots or if a ballot had been flagged for any follow-up prior to being counted. Prior to the implementation of VoterView, these tasks were performed manually and would have extended the time required to count Special Ballots significantly.

Between electoral events, VoterView provides enhanced data management of the voters list and automates many functions that were previously done manually by Voter Registry. VoterView allows Voter Registry staff to focus on activities that add greater value to the upkeep and administration of the Voter's List.




#### **Engagement of an External Call Centre**

After announcing the suspension of in-person voting on February 12, 2021, Elections NL engaged the services of Telelink to handle all incoming calls for ballot applications on the toll free and local lines. The Elections NL call center, which had been operating as an incoming and outgoing call center, transitioned to an outbound call center only.

Telelink provided a call answering service only. Each day Telelink provided Elections NL with a daily report of all incoming calls which were then actioned as either special ballot applications or callbacks. Election NL's internal call centre handled the callback items.

Telelink provided operators between 8:00a.m. to 8:00p.m., but the volume of incoming calls remained significant, resulting in long wait times for electors.



On February 16, 2021 Elections NL engaged Elections Canada to request the use of their call center to assist with managing the incoming call volumes. Elections Canada agreed to provde support.

Like Telelink, Elections Canada provided Elections NL with a daily report of all incoming calls and those calls were actioned by Elections NL staff.

The call centers based at Elections Canada and Telelink worked in tandem until February 19, 2021. At that point, Telelink operators were pulled from the Elections NL contract as they were needed to conduct Covid-19 contact tracing for the Department of Health and Community Services. All incoming calls were then routed to Elections NL through the Elections Canada call center. The call center with Elections Canada remained in place until March 26, 2021.

New Initiatives 17

#### **ELECTION COSTS**

To date, the breakdown of direct costs attributable to the 2021 general election totals approximately \$8,037,411.89.

	\$	
Salaries	3,638,700	
Transportation/Communications	2,007,200	
Supplies	267,200	
Professional Services	0	
Purchased Services	1,232,700	
Property/Furnishings/Equipment	97,600	
Grants & Subsidies	800,000.00	estimated*
Total	8,037,400	

Salary costs represent payment to the approximately 4,500 temporary election workers and staff who were hired and trained to work at polling stations, Returning Offices, Special Ballot Offices, and at Elections NL headquarters. As part of our COVID procedures, Elections NL hired additional staff for each office and polling stations to sanitize voting areas and high touch surfaces. After the suspension of polls on February 12, 2021 additional Special Ballot Officers were hired to process and assemble Special Ballots as part of the mail-out ballot process.

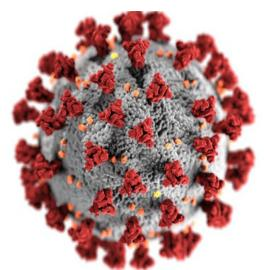
Election Costs 19

<sup>\*</sup>The figure for Grants and Subsidies payments is an estimate as processing of campaign filings is ongoing and not finalized at the time this report has been prepared. The estimate provides for payment of campaign audit subsidies totaling \$70,000 and candidate campaign subsidies totaling \$730,000.

#### **ISSUES & CHALLENGES**

#### **Voter & Election Worker Safety & Confidence**

When its pandemic election planning began in early 2020, Elections NL anticipated increased voter concern and apprehension due to COVID-19. Election planning forecasted an increase in Special Ballot voting as people avoided public spaces and mass gatherings.



Elections NL advertised early voting options through its 'Vote Early, Vote Your Way' campaign, as referenced previously in this report. COVID-19 safety measures for in-person voting were also heavily promoted to ease public concern. The Chief Electoral Officer participated in many media interviews in an attempt to assure electors that voting safely was possible.

However, the rapid escalation of the province's COVID-19 cases and alert level during the writ period caused sheer panic and hysteria among both the electorate and election workers. Though Elections NL maintained confidence in its ability to administer the election safely, the eventual mass resignations by election workers throughout the province became devastating and the Chief

Electoral Officer decided there was no option but to suspend in-person voting and invoke Section 10.1 of the Elections Act to extend the time for mail-out ballots..

#### Weather-Related Impacts

Weather had an enormous impact on the efficiency of this election. Snow, wind and ice conditions caused significant interruptions to Elections NL's operations in terms of:

- travel around the island and to Labrador to transport election materials to district
  offices (many district offices had to begin servicing electors without having received all
  of their materials)
- mail delays which impacted both the mailing out and return of Special Ballots
- telecommunication delays and the establishment of internet services, telephone and fax lines (many offices were open for a significant length of time without internet or phones)



Issues & Challenges 21

#### **Special Ballot Voting**

Special Ballot voting, specifically the mail-in option, was a pillar of Election NL's plan for conducting an election during the COVID-19 pandemic. As observed in other provincial elections, and during the Humber - Gros Morne by-election, electors wanted an alternative to in-person voting.

While Special Ballot voting has been available for many years, it has never before been used as the primary voting method. In the 2019 General Election there were 9, 313 votes cast by Special Ballot, the majority of which were in person from personal care homes, hospitals or district Returning Offices.

Elections NL planned and resourced for up to 60,000 Special Ballot votes in the 2021 General Election. Additional staff were hired in each district Returning Office, while 16 full-time and five part-time staff were added to Elections NL headquarters to process and prepare Special Ballot kits. Prior to the suspension of in-person voting on February 12, 2021, Elections NL had issued 34,344 Special Ballot kits to electors, a 369 per cent increase over the number of Special Ballots issued in 2019.

Changes to the Elections Act, 1991, in 2017 made Special Ballot voting significantly more restrictive. An elector can only vote by Special Ballot after the deadline for nominations has past. While Special Ballot applications can be received prior to that date, ballot kits cannot be issued until after nominations close, which is 8 days after the election has been called.

If using the mail system, sufficient time is required to mail the Special Ballot kits to electors and allow those electors to return their ballots to Elections NL. All returned ballots must be properly adjudicated and counted before Election Day. This results in a voting window of only 12-14 days, which is very restrictive for electors.

Special Ballot kits sent by mail to Labrador, even with return Expresspost shipping, have a standard delivery service of 10 business days. As mentioned previously, weather often interrupts Special Ballot voting, either through office closures, or delay of delivery kits. As a result, the typical return rate of mailed out Special Ballot kits not returned is approximately 10 per cent.

Special Ballot voting was designed to enhance voter enfranchisement. However, as a result of the 2017 amendments made to the Elections Act, 1991, Special Ballot voting is now a restrictive, resource heavy, and expensive voting alternative that does not service as many electors as was originally intended.

#### **Political Involvement with Special Ballot Process**

Feedback from the 2021 General Election from electors and candidates indicated that many Special Ballot applications were completed on behalf of electors by campaign workers or candidates. Many electors allowed campaign workers to photograph drivers licenses, MCP cards, credit cards, and

other forms of identification.

When personal information is collected by Election Officials with Elections NL, the information is used only for the purposes of administering an election under the Elections Act, 1991, and is stored and discarded in accordance with rules for handling personal information. Candidates and/or political party volunteers may not have the same standard of privacy protection.

Electors should be aware of the following when providing this information to campaigns:

- Care and control of their application is left with another individual.
- Errors could be made when the application is completed.
- The application could be submitted late.
- The application could be lost. The best way to apply for a Special Ballot is by applying directly to Elections NL.

Elections NL is also aware of an instance of one candidate attempting to intercept Special Ballot kits at a Canada Post outlet in one community. Canada Post alerted Elections NL of the candidate's activities and corrective action was taken at the outlet to prevent further interference by the candidate.

Issues & Challenges 23

#### **LOOKING AHEAD**

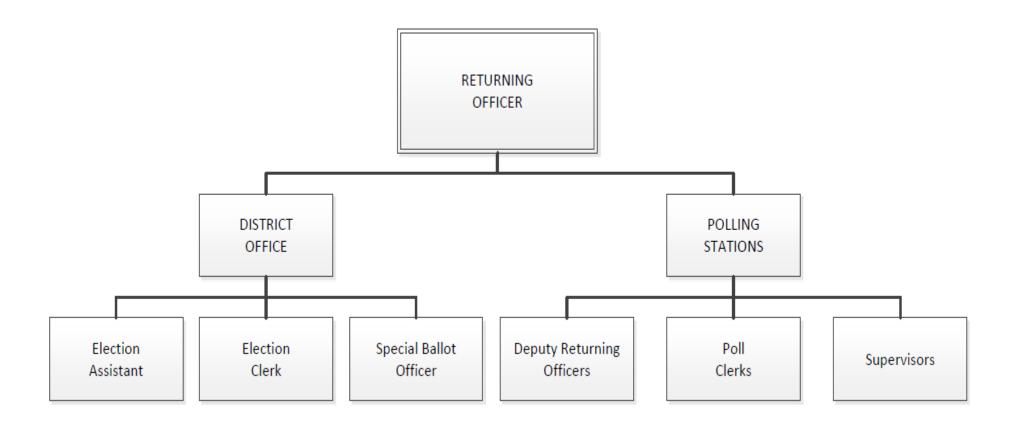
While maintaining election readiness, Elections NL will continue to work on new initiatives and enhancements to the voting process.

During the 2021 election, Elections NL committed to providing materials for future elections in the province's indigenous languages and in French. Work began on this initiative immediately after the election ended.

Additionally, it is becoming increasingly difficult to recruit qualified individuals to fill the roles of Returning Officer and Election Clerk in the district Returning Offices. These election workers are currently paid a fixed stipend for the election period and Elections NL is in the process of examining renumeration models for Returning Officers and Election Clerks.

Finally, Elections NL is currently reviewing its operations with a view to adding capacity to the Special Ballot voting division.

Looking Ahead 25



# **2021 DISTRICT ELECTION OFFICIALS**

ELEC	TORAL DISTRICT	RETURNING OFFICER	ELECTION CLERK	ELECTION ASSISTANT	RETURNING OFFICE SPECIAL BALLOT OFFICERS	SATELLITE SPECIAL BALLOT OFFICER	REMOTE SPECIAL BALLOT OFFICER
1	BAIE VERTE – GREEN BAY	Catherine Chazalon	Jaime Gray	Ashley Ward	Lottie Hamlyn	SPRINGDALE:	
	GREEN BAT				Debbie Burton	Gail Turner	
						Bonnie Rowsell	
2	BONAVISTA	Lisa Mouland	Lisa Cullimore-	Mariah Jane Ivany	Lori Foley	BONAVISTA:	
			Harris		Lori Short	Aletha Ricketts	
						Annie Stagg	
3	BURGEO – LA POILE	Dinah Carter	Beverly Bragg	Classie Hilliard	Jessie Ford		RAMEA:
					Shirley Ingram		Nicholas Cutler
							BURGEO:
							Rita Green
_	BURIN – GRAND	Mary Francis	Ethel O'Keefe		Margaret Pittman		
4	BANK				Elizabeth Francis		
5	CAPE ST. FRANCIS	Mary King	Theresa Hickey	Catherine O'Donnell	Daphne Manning		
					Elaine Fitzpatrick		
6	CARBONEAR –	Adella Oliver	Maureen Oliver	Ruth George	Cynthia Oliver	CARBONEAR:	
	TRINITY – BAY DE VERDE				Mary Woodfine	Ellen Merrigan	
						Eugene Hurley	

Election Officials 27

ELEC	TORAL DISTRICT	RETURNING OFFICER	ELECTION CLERK	ELECTION ASSISTANT	RETURNING OFFICE SPECIAL BALLOT OFFICERS	SATELLITE SPECIAL BALLOT OFFICER	REMOTE SPECIAL BALLOT OFFICER
7	CARTWRIGHT –	Mary L. Penney	-	Vanessa Strugnell	Ruth Burden		CARTWRIGHT:
	L'ANSE AU CLAIR				Ruth Penney		Samara Holwell
							L'ANSE AU LOUP:
							Victoria Roberts
8	CONCEPTION BAY	Judy Lockyer-Shields	Wallace Penney	Kevin McDonald	Gerard Power		BELL ISLAND:
	EAST – BELL ISLAND				Kerry McDonald		Amelia Highmore
9	CONCEPTION BAY	Eva Dwyer	Tracie Dwyer		Leona Harvey		
	SOUTH				Paula Corcoran		
10	CORNER BROOK	John Edgar	Catherine Chaisson	Lorraine Rowe	Vicki Crocker		
			Chaisson		Pat Whelan		
11	EXPLOITS	Linda Elliott	Joan Byrne	Madonna Roberts	Violet Mills		
					Mazie Champion		
12	FERRYLAND	Jean Doyle	Lois Berrigan		Marissa O'Connell		
		_			Felicity Crane		
13	FOGO ISLAND – CAPE FREELS	Audrey Whiteway	Dallas Tulk		David Tulk		CENTERVILLE:
	CAPE FREELS				Dianne Mouland		Juanita L. Hoben
							FOGO:
							Belinda Payne
14	FORTUNE BAY – CAPE LA HUNE	Joanna Green	Susan Skinner	Martha Snook	Greta Jensen		ST. ALBANS:
	CAFE LA HONE				Donna Snook		Margaret Collier

ELEC	TORAL DISTRICT	RETURNING OFFICER	ELECTION CLERK	ELECTION ASSISTANT	RETURNING OFFICE SPECIAL BALLOT OFFICERS	SATELLITE SPECIAL BALLOT OFFICER	REMOTE SPECIAL BALLOT OFFICER
15	GANDER	Marion Stratton	Helen Adams	Donna Pike	Colin Morris		
			_		Donald Tibbo		
16	GRAND FALLS-	Helen Bouzane	Dorothy Fewer	Brenda Pike	Joanne Quilliam		BUCHANS:
	WINDSOR – BUCHANS				Colin Quilliam		Elizabeth Fournier
17	HARBOUR GRACE -	Dennis Brown	Ted Murphy	Beverly Earle	Mary Lou Grant		
	PORT DE GRAVE				Deborah Reynolds		
18	HARBOUR MAIN	Agnes Furey	Faye Avery-Fagan	Fronie Sparkes	Patricia Doran		
					Mary Rose		
19	HUMBER – BAY OF	Carol Lahey	Gertrude (Trudy)	Rose Temple	Dianne Hearn		
	ISLANDS		Neil		Brenda Marlene Winsor		
20	HUMBER – GROS	Millicent Payne	Irene Blanchard	Samantha Brown	Elaine J. Mortimer	DEER LAKE:	TROUT RIVER:
	MORNE					Duane Tompkins	Lisa Brake
						Lenora Cooper	
21	LABRADOR WEST	Beverly Fry	Elizabeth Harnett	Miriam Kelly	Hilda Pelley		
		_			Ruth Follett		
22	LAKE MELVILLE	Henry Windeler	James Wiseman	Roberta Benefiel	Lori-Anne Burton		CHURCHILL
					Marina Penney		FALLS:
			12 11 2 11				Gail Stamp
23	LEWISPORTE - TWILLINGATE	J. Sterling Elliott	David Granville	Marion Chaffey	Bonnie Parsons	LEWISPORTE:	
					Tammy Gillett	Marilyn Beaton	
						Elizabeth Woolfrey	
24	MOUNT PEARL NORTH	Gary Finn	Margaret Piercy	Bernice Collins	Violet Daniels		
	INOKIH				Christine Westcott		

Election Officials 29

ELEC	TORAL DISTRICT	RETURNING OFFICER	ELECTION CLERK	ELECTION ASSISTANT	RETURNING OFFICE SPECIAL BALLOT OFFICERS	SATELLITE SPECIAL BALLOT OFFICER	REMOTE SPECIAL BALLOT OFFICER
25	MOUNT PEARL - SOUTHLANDS	Claude Pike	Carol Medd	Sharon Newport	Mary Cooper		
					Diana Ryan		
26	MOUNT SCIO	Nathaniel Sheppard	Barbara Cox	Wallace Gregory	Cynthia Whelan		
					Carla Thoms		
27	PLACENTIA – ST. MARY'S	Ann Marie McGrath	Glenys Walters		Cecilia McFarlane		
					Rose Barron		
28	PLACENTIA WEST - BELLEVUE	Una Eddy	Catherine Bailey- Reid	Ann Elmore	Dianne Barrett	MARYSTOWN:	
	BELLEVOL		, neid			Jeannette Lundrigan	
						Audrey Pike	
29	ST. BARBE – L'ANSE AUX MEADOWS	Robert Mesher	Percy Manuel	Josephine O'Dell	Pamela Mitchell		RODDICKTON:
	AOX WEADOWS				Rhonda Green		Theresa Hancock
							PORT SAUNDERS: Korina House
30	ST. GEORGE'S -	Amy Snook	Ann Marie Young	Linda Williams	Joyce Blanchard-McLean		
	HUMBER				Florence Young		
31	ST. JOHN'S CENTRE	Lloyd Laing	Barbara Morgan	Dorothy Kelland	Diane Kennedy		
				Laing	Carolynn Browne		
32	ST. JOHN'S EAST – QUIDI VIDI	Sherry Morrissey	Lana Collins	Rosalind Squires	Andrea Hiscock		
					Christine Casey		
33	ST. JOHN'S WEST	George Trainor	Cathie Collins	Mary S. Devereaux	Douglas Laing		
					Kerry Griffiths		

ELECTORAL DISTRICT		RETURNING OFFICER	ELECTION CLERK	ELECTION ASSISTANT	RETURNING OFFICE SPECIAL BALLOT OFFICERS	SATELLITE SPECIAL BALLOT OFFICER	REMOTE SPECIAL BALLOT OFFICER
34	STEPHENVILLE – PORT AU PORT	David Murphy	Jane Ann Roberts	Diane Murphy	Doreen Noseworthy Joanne Targett		
35	TERRA NOVA	Elizabeth Elford	Jennifer Rideout	Pamela Pelley	Chesley Stanford Roy Bonnell	GLOVERTOWN: Kathy Parsons Kimberley Holloway	
36	TOPSAIL - PARADISE	Daisy Carroll	Karen Simon	Emily Pennell	Desmond Simon Judith Hynes		
37	TORNGAT MOUNTAINS	Jack Shiwak	Inez Shiwak		Zoe Shiwak		NAIN: Henry Broomfield
38	VIRGINIA WATERS - PLEASANTVILLE	Gemma Langor	Wayne Connors	Linda Spurrell	Donna Petley Maureen Sheppard		
39	WATERFORD VALLEY	Robin Kemp	Cheryl Hawkins	Karen Breen	Robert Snow Judy Roche		
40	WINDSOR LAKE	Herbert Pack	Sandra Conway	Barbara Pynn	Daniel Shea Fred Hicks		

Election Officials 31

127

40
Liberal Party

officially nominated candidates

40 PC Party

**33** 

6 NL Alliance

8 Non-affiliated

#### **NOMINATED CANDIDATES**

## February 13, 2021 Provincial General Election


No.	Electoral District	ral District Candidates					
1	Baie Verte - Green Bay	PADDOCK, Lin PC	WARR, Brian LIB				
2	Bonavista	GILL, Christine LIB	KING, Neil	PARDY, Craig PC	WHEY, Timothy V. NDP		
3	Burgeo - La Poile	PARSONS, Andrew LIB	VANTA, Judy NDP	WHEELR-PARK, Ethan Maxwell PC			
4	Burin - Grand Bank	BANFIELD, Alvin NDP	DODGE, Fred R. PC	PIKE, Paul LIB			
5	Cape St. Francis	FLEMING, Phyllis NDP	LANE, Ryan NL Alliance	WALL, Joedy PC	WHITTLE, Peter L. LIB		
6	Carbonear - Trinity - Bay de Verde	BUTT, Frank PC	COLE, Edward Thomas	CROCKER, Steve M. LIB	SMITH, Matt NDP		
7	Cartwright - L'Anse au Clair	DEMPSTER, Lisa V. LIB	NOLAN, Joshua PC				
8	Conception Bay East - Bell Island	BRAZIL, David PC	HAMMOND, Lynn LIB	WILL, Gavin NDP			
9	Conception Bay South	BUTLER, Warrick NL Alliance	LOVELL, Andrew NDP	MOORES, Shelley L. LIB	PETTEN, Barry PC		
10	Corner Brook	BYRNE, Gerry LIB	STEWART, Tom PC				
11	Exploits	FORSEY, Pleaman PC	MERCER, Rodney LIB				
12	Ferryland	MURPHY, Paul F. NDP	O'BRIEN, Cheryl LIB	O'DRISCOLL, Loyola PC			
13	Fogo Island - Cape Freels	BRAGG, Derrick LIB	COLLINS, Sue PC	GILL, Jim NDP			
14	Fortune Bay - Cape La Hune	JOE, Noel NDP	LOVELESS, Elvis LIB	WALSH, Charlene PC			

Nominated Candidates 33

No.	Electoral District	Candidates				
15	Gander	HAGGIE, John LIB	HARNUM, Jamie PC	LAHEY, Dawn NDP		
16	Grand Falls-Windsor - Buchans	BALL, Debbie LIB	PIKE, Holly NDP	TIBBS, Chris PC		
17	Harbour Grace - Port de Grave	HYNES, Dion NDP	PARSONS, Pam LIB	SPARKES, ROY PC		
18	Harbour Main	CHADWICK, Tony NDP	CONWAY OTTENHEIMER, Helen PC	MURPHY, George LIB		
19	Humber - Bay of Islands	FLYNN, Stelman LIB	JOYCE, Eddie	MARCHE, Robert PC		
20	Humber - Gros Morne	FUREY, Andrew LIB	GOUDIE, Jim PC	LERMAN, Sheina NDP		
21	Labrador West	BROWN, Jordan NDP	BUTTON, Wayne LIB	McGRATH, Nick PC		
22	Lake Melville	ABASS, Andrew T.	BAIKIE, Michelle LIB	NORMAN, AMY NDP	TOBIN, Shannon John PC	TRIMPER, Perry
23	Lewisporte - Twillingate	BENNETT, Derek John LIB	SIMMS, Rhonda PC			
24	Mount Pearl North	LESTER, Jim PC	McCREATH, Jennifer J. G. NDP	NEVILLE, William NL Alliance	STOYLES, Lucy S. LIB	
25	Mount Pearl - Southlands	GRANT, Cindy PC	HAYWARD, Karla LIB	LANE, Paul	WINSOR, Cara Krista NDP	
26	Mount Scio	BORNE, Larry G.	FOLLETT, Damian PC	NEWBURY, Andrea NL Alliance	O'LEARY, Sheilagh NDP	STOODLEY, Sarah LIB
27	Placentia - St. Mary's	GAMBIN-WALSH, Sherry LIB	MANNING, Calvin PC	WHITTLE, Clem J. NL Alliance		
28	Placentia West - Bellevue	DAVIS, Carolyn A. NDP	DWYER, Jeff PC	SYNARD, Sam LIB		
29	St. Barbe - L'Anse aux Meadows	FITZGERALD, Sheila PC	HOWELL, Krista Lynn LIB	McCLUSKY, John NDP	MITCHELMORE, Fred	
30	St. George's - Humber	BISHOP, Gary W. PC	REID, Scott LIB	SAMMS, Melissa Lindsey NDP	SNOOK, Shane NL Alliance	
31	St. John's Centre	DINN, Jim NDP	HICKEY, Gemma LIB	LEGROW, Robyn PC		

No.	Electoral District	Candidates			
32	St. John's East - Quidi Vidi	ABBOTT, John LIB	COFFIN, Alison NDP	HAMMOND, Vaughn PC	
33	St. John's West	COADY, Siobhan LIB	ENNIS, Kristina H. PC	WALSH, Brenda NDP	
34	Stephenville - Port au Port	AYLWARD, Kevin LIB	RUBY, Jamie NDP	WAKEHAM, Tony PC	
35	Terra Nova	ANONSEN, Anne Marie NDP	DENTY, Steve LIB	PARROTT, Lloyd PC	
36	Topsail - Paradise	BURT, Kathleen Ellen NDP	CARTER, Ken LIB	DINN, Paul C. PC	
37	Torngat Mountains	EVANS, Lela PC	JOHNSON-CASTLE, Patricia NDP	RYAN, Devon LIB	
38	Virginia Waters - Pleasantville	DAVIS, Bernard LIB	DEON, Jenn NDP	LAWLOR, Vic PC	
39	Waterford Valley	HOLDEN, Michael PC	OSBORNE, Tom LIB	YOUNG, Peter J. NDP	
40	Windsor Lake	CROSBIE, Ches PC	HOGAN, John LIB	SHEA, Tomás NDP	

Nominated Candidates 35



22 Liberal Party

13 PC Party

2 NDP

3 Non-affiliated

## **OFFICIAL ELECTION RESULTS**

## February 13, 2021 Provincial General Election

LIB: Liberal Party

N-A: Non-Affiliated

**NDP:** New Democratic Party

**NL ALL:** NL Alliance

**PC:** Progressive Conservative Party

No.	Electoral District	Candidate	Party	Votes	% of Popular Vote	Eligible Voters Revised List	Total Votes Counted	Rejected Votes	Total Cast
1	Baie Verte - Green Bay	PADDOCK, Lin WARR, Brian	PC LIB	1,987 2,158	47.9% 52.1%	9,906	4,145	26	4,171
2	Bonavista	GILL, Christine KING, Neil E.J. PARDY, Craig WHEY, Timothy V.	LIB N-A PC NDP	944 562 2,117 70	25.6% 15.2% 57.3% 1.9%	9,169	3,693	19	3,712
3	Burgeo - La Poile	PARSONS, Andrew VANTA, Judy WHEELER-PARK, Ethan Maxwell	LIB NDP PC	1,992 60 235	87.1% 2.6% 10.3%	6,839	2,287	7	2,294
4	Burin - Grand Bank	BANFIELD, Alvin DODGE, Fred R. PIKE, Paul	NDP PC LIB	169 1,639 2,666	3.8% 36.6% 59.6%	8,905	4,474	27	4,501
5	Cape St. Francis	FLEMING, Phyllis LANE, Ryan WALL, Joedy WHITTLE, Peter L.	NDP NL ALL PC LIB	449 65 3,476 1,571	8.1% 1.2% 62.5% 28.2%	9,604	5,561	21	5,582
6	Carbonear - Trinity - Bay de Verde	BUTT, Frank COLE, Edward Thomas CROCKER, Steve SMITH, Matt	PC N-A LIB NDP	1,596 14 3,892 261	27.7% 0.2% 67.5% 4.5%	11,246	5,763	34	5,797

Official Election Results 37

No.	Electoral District	Candidate	Party	Votes	% of Popular Vote	Eligible Voters Revised List	Total Votes Counted	Rejected Votes	Total Cast
7	Cartwright - L'Anse au Clair	DEMPSTER, Lisa V. NOLAN, Joshua	LIB PC	973 49	95.2% 4.8%	2,914	1,022	6	1,028
8	Conception Bay East - Bell Island	BRAZIL, David J. HAMMOND, Lynn WILL, Gavin	PC LIB NDP	3,215 1,893 614	56.2% 33.1% 10.7%	11,569	5,722	76	5,798
9	Conception Bay South	BUTLER, Warrick LOVELL, Andrew MOORES, Shelley L. PETTEN, Barry	NL ALL NDP LIB PC	136 225 1,941 3,063	2.5% 4.2% 36.2% 57.1%	9,738	5,365	43	5,408
10	Corner Brook	BYRNE, Gerry STEWART, Tom	LIB PC	2,593 1,304	66.5% 33.5%	10,284	3,897	56	3,953
11	Exploits	FORSEY, Pleaman MERCER, Rodney	PC LIB	2,641 2,178	54.8% 45.2%	9,447	4,819	46	4,865
12	Ferryland	MURPHY, Paul F. O'BRIEN, Cheryl O'DRISCOLL, Loyola	NDP LIB PC	216 2,696 3,197	3.5% 44.1% 52.3%	10,467	6,109	34	6,143
13	Fogo Island - Cape Freels	BRAGG, Derrick COLLINS, Sue GILL, Jim	LIB PC NDP	2,511 1,507 95	61.1% 36.6% 2.3%	10,132	4,113	15	4,128
14	Fortune Bay - Cape La Hune	JOE, Noel LOVELESS, Elvis WALSH, Charlene	NDP LIB PC	89 1,868 781	3.3% 68.2% 28.5%	5,385	2,738	8	2,746

No.	Electoral District	Candidate	Party	Votes	% of Popular Vote	Eligible Voters Revised List	Total Votes Counted	Rejected Votes	Total Cast
15	Gander	HAGGIE, John HARNUM, Jamie LAHEY, Dawn	LIB PC NDP	3,358 1,228 148	70.9% 25.9% 3.1%	9,935	4,734	20	4,754
16	Grand Falls-Windsor - Buchans	BALL, Debbie PIKE, Holly TIBBS, Chris	LIB NDP PC	1,776 106 2,735	38.5% 2.3% 59.2%	9,715	4,617	22	4,639
17	Harbour Grace - Port de Grave	HYNES, Dion PARSONS, Pam SPARKES, Roy	NDP LIB PC	215 3,404 1,169	4.5% 71.1% 24.4%	10,835	4,788	17	4,805
18	Harbour Main	CHADWICK, Tony CONWAY OTTENHEIMER, Helen MURPHY, George	NDP PC LIB	228 3,180 2,430	3.9% 54.5% 41.6%	11,004	5,838	71	5,909
19	Humber - Bay of Islands	FLYNN, Stelman JOYCE, Eddie MARCHE, Robert	LIB N-A PC	741 2,988 444	17.8% 71.6% 10.6%	10,399	4,173	91	4,264
20	Humber - Gros Morne	FUREY, Andrew GOUDIE, Jim LERMAN, Sheina	LIB PC NDP	2,838 1,492 107	64.0% 33.6% 2.4%	9,948	4,437	23	4,460
21	Labrador West	BROWN, Jordan BUTTON, Wayne McGRATH, Nick	NDP LIB PC	1,359 780 577	50.0% 28.7% 21.3%	6,289	2,716	3	2,719

Official Election Results

No.	Electoral District	Candidate	Party	Votes	% of Popular Vote	Eligible Voters Revised List	Total Votes Counted	Rejected Votes	Total Cast
22	Lake Melville	ABBASS, Andrew T. BAIKIE, Michelle NORMAN, Amy TOBIN, Shannon John TRIMPER, Perry	N-A LIB NDP PC N-A	17 306 279 547 1,143	0.7% 13.4% 12.2% 23.9% 49.9%	6,353	2,292	20	2,312
23	Lewisporte - Twillingate	BENNETT, Derek J. SIMMS, Rhonda Lee	LIB PC	2,593 1,560	62.4% 37.6%	10,166	4,153	21	4,174
24	Mount Pearl North	LESTER, Jim McCREATH, Jennifer J.G. NEVILLE, William STOYLES, Lucy S.	PC NDP NL ALL LIB	2,319 337 116 2,428	44.6% 6.5% 2.2% 46.7%	10,531	5,200	28	5,228
25	Mount Pearl - Southlands	GRANT, Cindy HAYWARD, Karla LANE, Paul WINSOR, Cara Krista	PC LIB N-A NDP	797 1,386 3,445 152	13.8% 24.0% 59.6% 2.6	10,647	5,780	34	5,814
26	Mount Scio	BORNE, Larry G. FOLLETT, Damian NEWBURY, Andrea O'LEARY, Sheilagh STOODLEY, Sarah	N-A PC NL ALL NDP LIB	18 1,152 60 1,074 2,011	0.4% 26.7% 1.4% 24.9% 46.6%	9,356	4,315	64	4,379
27	Placentia - St. Mary's	GAMBIN-WALSH, Sherry MANNING, Calvin WHITTLE, Clem J.	LIB PC NL ALL	2,552 2,336 131	50.8% 46.6% 2.6%	9,303	5,019	32	5,051

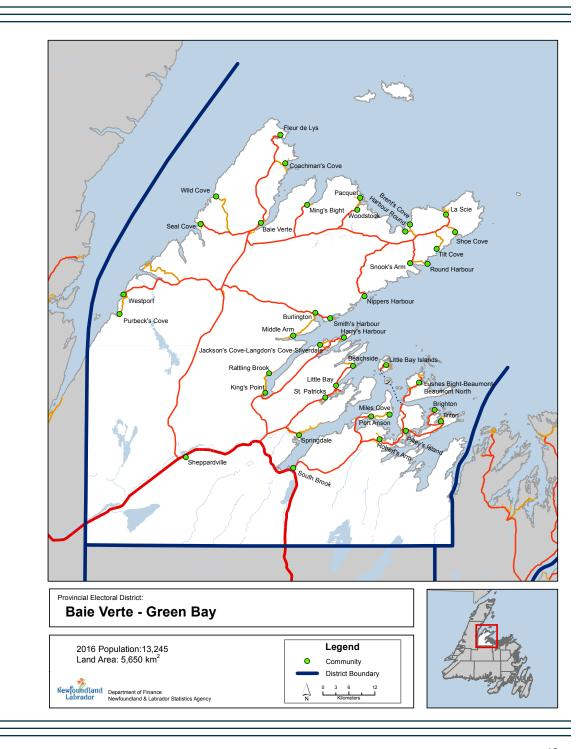
No.	Electoral District	Candidate	Party	Votes	% of Popular Vote	Eligible Voters Revised List	Total Votes Counted	Rejected Votes	Total Cast
28	Placentia West - Bellevue	DAVIS, Carolyn A. DWYER, Jeff SYNARD, Sam	NDP PC LIB	189 2,965 2,304	3.5% 54.3% 42.2%	9,674	5,458	41	5,499
29	St. Barbe - L'Anse aux Meadows	FITZGERALD, Sheila HOWELL, Krista Lynn McCLUSKY, John MITCHELMORE, Ford	PC LIB NDP N-A	2,159 2,375 38 70	46.5% 51.2% 0.8% 1.5%	9,078	4,642	15	4,657
30	St. George's - Humber	BISHOP, Gary W. REID, Scott SAMMS, Melissa Lindsey SNOOK, Shane	PC LIB NDP NL ALL	1,474 2,420 191 49	35.7% 58.5% 4.6% 1.2%	9,545	4,134	37	4,171
31	St. John's Centre	DINN, Jim HICKEY, Gemma LEGROW, Robyn	NDP LIB PC	1,991 1,277 533	52.4% 33.6% 14.0%	9,864	3,801	38	3,839
32	St. John's East - Quidi Vidi	ABBOTT, John COFFIN, Alison HAMMOND, Vaughn	LIB NDP PC	2,447 2,394 856	43.0% 42.0% 15.0%	11,299	5,697	38	5,735
33	St. John's West	COADY, Siobhan ENNIS, Kristina H. WALSH, Brenda C.	LIB PC NDP	2,679 1,484 470	57.8% 32.0% 10.2%	9,516	4,633	43	4,676

Official Election Results 41

No.	Electoral District	Candidate	Party	Votes	% of Popular Vote	Eligible Voters Revised List	Total Votes Counted	Rejected Votes	Total Cast
34	Stephenville - Port au Port	AYLWARD, Kevin RUBY, Jamie WAKEHAM, Tony	LIB NDP PC	1,574 103 2,481	37.9% 2.5% 59.7%	9,618	4,158	17	4,175
35	Terra Nova	ANONSEN, Anne Marie DENTY, Steve PARROTT, Lloyd K.	NDP LIB PC	173 2,323 2,837	3.2% 43.6% 53.2%	10,057	5,333	22	5,355
36	Topsail - Paradise	BURT, Kathleen Ellen CARTER, Ken DINN, Paul C.	NDP LIB PC	440 2,525 3,036	7.3% 42.1% 50.6%	10,977	6,001	102	6,103
37	Torngat Mountains	EVANS, Lela M. JOHNSON-CASTLE, Patricia RYAN, Devon	PC NDP LIB	420 37 16	88.8% 7.8% 3.4%	2,133	473	6	479
38	Virginia Waters - Pleasantville	DAVIS, Bernard DEON, Jenn LAWLOR, Vic	LIB NDP PC	3,481 1,135 1,224	59.6% 19.4% 21.0%	10,393	5,840	66	5,906
39	Waterford Valley	HOLDEN, Michael OSBORNE, Tom YOUNG, Peter J.	PC LIB NDP	1,348 3,592 438	25.1% 66.8% 8.1%	10,274	5,378	47	5,425
40	Windsor Lake	CROSBIE, Ches HOGAN, John SHEA, Tomás	PC LIB NDP	2,154 2,688 472	40.5% 50.6% 8.9%	9,444	5,314	39	5,353
						371,988	178,632	1,375	180,007

POLLING DIVISION
RECAPITULATION OF VOTES
FOR THE ELECTORAL DISTRICT OF
BAIE VERTE – GREEN BAY

February 13, 2021 Provincial General Election



### **ELECTORAL DISTRICT OF BAIE VERTE - GREEN BAY: SUMMARY OF POLLING DIVISIONS** Total number of Polling Divisions in District: 48 Total Number of Registered Electors in District: 9,906 **Boundary Descriptions** Registered Electors BRIGHTON: The Town of Brighton including Bridger's Road; Cemetery Road; Church Road; Cobblers Road; Main Street; and Thain Place. 155 TRITON: Anstey's Lane; Brighton Road; Circular Drive; Harbour Road; Hill Road; James Avenue; Locke's Avenue; Main Street (Odd and even numbers 2 216 337 to 558); Maple Ridge Court; Newman's Point; Poplar Road; Vincent's Lane; Vincent's Point; and Winsor Road. TRITON: Arena Road; Badger Street; Badger Bay Boulevard; Bayview Heights (Including Winsor's Apartments, 26 Bayview Heights); Cards Harbour Road; Eighth Avenue; Evans Place; Fifth Avenue; First Avenue; George Avenue; Harvey Road; Henstridge Avenue; Hibbs Avenue; Jims Cove Crescent; 270 Lush's Road; Mount Tan Heights; Ocean Drive; Park Avenue; Pier Street; Robert's Lane; Second Avenue; Simms Lane; and Stanley Avenue. TRITON: Main Street (Odd and even numbers 1 to 336, including Fudge's Apartments, 295 Main Street). 228 PILLEY'S ISLAND: The Town of Pilley's Island including Bight Road; Cemetery Road; Church Road; Forestry Road; Harbour View Road; Load A Bats 242 Road; Main Street; Mine Road; Mine's Pond Road; Pittman's Road; Rice's Lane; Spencer's Dock; Stricklands Lane; Water Street; and Whelan's Road. LUSHES BIGHT-BEAUMONT-BEAUMONT NORTH: The Town of Lushes Bight-Beaumont-Beaumont North including Blackhead Road; Burnt Head Road; Colbourne's Lane; Harbour View Road; Main Street; Mercer's Lane; Paddock's Cove Road; Parson's Road; Quinton's Cove Road; Rideout's Cove Road; 167 Rowbottom's Road; Slade's Lane; and Waterfront Road. ROBERT'S ARM: Anthony's Avenue; Campbell's Crescent; Church Road; Citadel Lane; Frontier Road (Including Roberts Arm Seniors Manor, 7 Frontier 316 Road); Main Street; Middle Road; Paddock's Avenue; Parsons Avenue; Water Pond Road; and Waterfront Road. ROBERT'S ARM: Berg Street; Crescent Avenue; Lakeview Drive; Miller's Avenue; Old Bottom Road; Orlando Road; Pilleys Island Road; Port Anson 280 Road; Recreation Lane; Route 380; School Road; Sunset Lane; and Tommy's Arm Road. PORT ANSON and MILES COVE: The Town of Port Anson including Cemetery Road; Cottage Road; Country Road; Fowlow's Point; Lobster Harbour Road; Main Street; Rowsells Point; Selby's Road; and Smith's Point Road. The Town of Miles Cove including Birchy Lane; Densil Hill Road; Hewlett's 289 Road; Hilltop Drive; Loop Road; Main Street; Miles Pond Road; Morey's Road; Normore's Lane; Oceanview Road; Rowsell's Road; Spruce Lane; and Wharf Road. The resettled community of Little Bay Islands. SOUTH BROOK: Bayview Road; Boyle's Lane; Central Street; Circular Road; Hopkins Road; Loon Pond (Cabin area); Memorial Street; Premier Drive; 224 Riverside Drive; Robert's Arm Road; Spencers Lane; and Spring Cove Road. SOUTH BROOK: Aspen Street; Birchview Drive; Burnt Berry Pond (Cabin area); Burnt Berry Farm Road; Hydroville; Kona Beach Park; Main Street (Including Highway 390, from Indian Brook to the Trans-Canada Highway); South Pond (Cabin area); Springdale Junction; Trans-Canada Highway; West 312 Bottom (Cabin area); West Pond (Cabin area). HARRY'S HARBOUR: The community of Harry's Harbour including Back Cove Road; Bayview Road; Country Road; England's Road; Gillard's Lane; Har-

12

bour Road; Harry's Harbour Road; King's Road; and Upward's Road.

70

#### **ELECTORAL DISTRICT OF BAIE VERTE - GREEN BAY: SUMMARY OF POLLING DIVISIONS** Total number of Polling Divisions in District: 48 Total Number of Registered Electors in District: 9,906 **Boundary Descriptions** Registered Electors JACKSON'S COVE, SILVERDALE, LANGDON'S COVE, and NICKEY'S NOSE COVE: The community of Jackson's Cove. The community of Silverdale. The 102 13 community of Langdon's Cove. The community of Nickey's Nose Cove. RATTLING BROOK: The community of Rattling Brook including Main Street. 86 14 KING'S POINT: Fudge's Road; Gillingham Lane; Hillcrest Road; Hollett's Road; Industrial Road; King's Point Road; Main Street; Rideout's Lane; Squire's 241 Road; and Tom's Lane. KING'S POINT: Bayside Drive; Church Lane; Church Lane Extension; Farm Road; Harry's Harbour Road; High Street; Janes' Lane; Mill Road; Newtown 283 16 Road; North Street; Park Street; Richard's Lane; Spruce Road; and Witch Hazel Road. SPRINGDALE: Boyle's Crescent; Brown's Avenue; Circular Road; Clarke Place; CPL. S. Bouzane Boulevard (Including Green Bay Retirement Living, 103 CPL. S. Bouzane Blvd); Davis Brook Drive; Earle's Drive; Highway 390 (From Springdale to Indian Brook); Hydro Road (Cabin Area); Industrial Park; 542 17 Little Bay Road (Including Springdale Retirement Centre, 97 Little Bay Road); Matthew's Place; Noel's Place; Pollett's Farm Road; Riverside Crescent; Riverwood Drive; Riverwood Landing; Shearboom Road; and Vista Place. SPRINGDALE: Aspen Lane; Brinex Avenue; Cherry Crescent; Dogberry Road; Elm Street; Fosters Road; Grant Avenue; Randells Road; and Recreation 18 268 Road. SPRINGDALE: Main Street (Odd and even numbers 1 to 190); and Wells Lane. 239 SPRINGDALE: Ash Street; Batstone Road; Bayview Road; Birch Street; Cedar Lane; Fir Street; Forest Road; Gillard's Road; Hemlock Road; Hickory Lane; 20 261 Huxter's Lane; Juniper Road; Normore's Road; Peter's Lane; Simms Street; Smith Road; Waterfront; Wheeler's Road; and Winsor's Road. SPRINGDALE: Valley Vista Senior Citizens Home, 292 Main Street, and Valley Vista Cottages (Those located on Main Street even numbers 294 to 298B 88 and Seniors Lane). SPRINGDALE: Bog Road; Booth Avenue; Critch's Lane; Dalley's Place; Evan's Drive; Jenkin's Lane; Noble's Place; Orange Lane; Pelley Drive; Pittman's 229 22 Lane; Redwood Road; Spruce Street; Sycamore Street; Taylor's Road; Tom's Lane; Trailer Court; Walnut Road; and Willow Lane. SPRINGDALE: Main Street (Odd and even numbers 277 to 482, excluding Valley Vista Senior Citizens Home, 292 Main Street; Valley Vista Cottages, 258 Main Street even numbers 294 to 298B; and Seniors Lane); Oxford Place; Saunder's Lane; Sullivan's Road; and Whitehorne's Place;. SPRINGDALE: Blacklers Lane; Factory Lane; Hospital Road; Larch Street; MacLean's Place; Main Street (Odd and even numbers 191 to 276, including Green Bay Health Centre, 275 Main Street); Maple Street; Maple Street Extension; Mulberry Lane; Oak Street; Paddocks Lane; Pine Street; Poplar 246 Road; Power House Hill; and Spencer's Lane. LITTLE BAY, COFFEE COVE, and ST. PATRICKS: The Town of Little Bay (Notre Dame Bay) including Aspen Lane; Bayview Road; Captain's Lane; Circular Road; Dillon's Road; Hearn's Road; Line Road; Main Street; Mines Road; Townsite Road; and Well's Road. The community of Coffee Cove. The community of St. Patricks including Baker's Lane; Curran's Road; Hayes Lane; and Main Street.

#### **ELECTORAL DISTRICT OF BAIE VERTE - GREEN BAY: SUMMARY OF POLLING DIVISIONS** Total number of Polling Divisions in District: 48 Total Number of Registered Electors in District: 9,906 **Boundary Descriptions** Registered Electors LITTLE BAY ISLANDS: As a result of a recent resettlement, this community is included in Poll 9 effective November 1, 2020. The poll will be removed 0 26 after the next provincial General Election. BEACHSIDE: The Town of Beachside including Backcove Road; Bayview Road; Bennett's Lane; Brookside Lane; Cherry Lane; Circular Road; Duet Lane; 107 Luff's Hill; Main Street; Parsonage Road; and Pumphouse Road. SHEPPARDVILLE and Birchy Lake East (cabin area): The community of Sheppardville including Church Road; Greenwood Avenue; Main Street; and 28 84 Newtown Road. Birchy Lake East (Cabin area). WESTPORT and PURBECK'S COVE: The Town of Westport including Andrew's Road; Brook Road; Burton's Road; Gale's Road; Garden Road; Hurley's Road; Jacob's Road; Loop Road; Main Road; Ocean View Road; Old Post Office Road; Poole's Road; Pound Cove Road; Pound Point Road; Purbeck's 170 Cove Road; Ricketts' Road; Warren's Road. The community of Purbeck's Cove. MIDDLE ARM: Access Road; Back Road; Chipp's Hill; Clifford Road; Falls Road; High Street; J. Thomas Road; Main Street; Marsh Road; Robinson Road; 30 349 and Veteran's Lane. SMITH'S HARBOUR: The community of Smith's Harbour including Church Street; Cobb's Lane; Main Street; Southshore Drive; and Squires Lane. 102 BURLINGTON: The Town of Burlington including Bridge Street; Colbourne's Road; Harbourview Road; Lush's Lane; Noble's Lane; Old Church Road; 32 231 Robert's Lane; Thistle's Lane; and Young's Lane. FLEUR DE LYS: The Town of Fleur De Lys including Barrett's Lane; Barrett's Lane Extension; Billy's Lane; Dorset Trail; Ford's Road; Gulch Road; Harbour 219 View Road; Lewis's Lane; Quigley's Road; Shea's Road; Stage Road; Tobin's Lane; Traverse's Road; and Water Front Avenue. 76 COACHMAN'S COVE: The Town of Coachman's Cove including Breen's Road; Church Road; Cove Road; Downeys Road; and Main Street. BAIE VERTE: Bennett Terrace; Cottage Road; G.P. Small Crescent; Laura Lewis Avenue; Newtown Road; Pioneer Avenue; Southshore Drive; and Terra 291 Nova Road. BAIE VERTE: Centre Street; Church Street; Diagonal Street; Downey's Lane; Harbour View Terrace; Hoskins Terrace; Lodge Road; Main Street; Mayor 232 Avenue; North Street; Pumphrey's Lane; Shea Crescent; and Water Street. BAIE VERTE: Barn Hill Road; Flatwater Pond; Hasty Avenue; High Street; Highway 410 (including White Bay Retirement Living, 276A Highway 410); Highway 412 (Also known as Seal Cove Road, from the intersections of Highway 412 to Highway 419); Pte Justin Jones Avenue (Including the Baie 338 Verte Peninsula Health Centre, 1 Pte Justin Jones Avenue); Pump House Road; and Rattling Brook Terrace. SEAL COVE (White Bay): The Town of Seal Cove including Andrews Lane; Circular Road; Council Road; First Avenue; Harry's Road; Highway 412 (Also known as Seal Cove Road); Jenning's Road; Main Street; Newtown Road; Rice's Lane; Robinson's Lane; Second Avenue; South West Road; Third Av-234 enue; and White's Road. WILD COVE: The community of Wild Cove including Birch Lane; Main Street; Millie's Lane; Old Church Road; Pardy's Lane; Piney's Road; and Seaside 46 Drive.

#### **ELECTORAL DISTRICT OF BAIE VERTE - GREEN BAY: SUMMARY OF POLLING DIVISIONS** Total number of Polling Divisions in District: 48 Total Number of Registered Electors in District: 9,906 **Boundary Descriptions** Registered Electors MING'S BIGHT: The Town of Ming's Bight including Church Street; Farm Road; Forest Road; Henry Dyer Road; Hillview Road; Lorenzo Road; Main 40 262 Street; New Town Road; New Town Road Extension; Rice's Road; Sacrey's Road; School Road; Trailer Court Road; Trimms Road; and Water Street. WOODSTOCK: The Town of Woodstock including Back Road; Main Street; Pacquet Road; and Park Street. 137 PACQUET: The Town of Pacquet including Bowers Lane; Cemetary Road; Church Road; Harvey's Lane; Lake Road; Main Street; Newtown Road; Nor-136 man's Lane; Pratt Sacrey Road; Pratt's lane; Sacrey's Hill; Sacrey's Lane; and Water Street. NIPPERS HARBOUR: The Town of Nippers Harbour including Bayview Road; Bower's Lane; Brookside Road; Extension Road; Harbourview Road; Loop 56 Road; Main Street; Proles Lane; and Water Street. BRENT'S COVE: The Town of Brent's Cove including Butler's Lane; Main Street; Martin's Hill; Matthew's Lane; Plant Road; and Water Street. 112 HARBOUR ROUND: The community of Harbour Round including Giles Lane; Highway Road; Johnson's Lane; Local Road; Payne's Lane; and Skinner's 45 143 Lane. 140 SHOE COVE: The community of Shoe Cove. LA SCIE and TILT COVE: Boones Lane; Brookside Road; Budgell's Lane Extension; Burton's Road; George Andrews Lane; Greenham's Drive; Harbourview Road; Loder's Lane; Martin's Hill; Morey's Lane; Reg Burton's Road; Saunder's Lane; Sheppard's Lane; Sheppard's Lane Extension; Shoe Cove 329 Road; Slipway Road; Stakes Pond Road; Tilley's Road; Union Jack Avenue; Water Street (Odd and even Number 1 to 89, west of Boone's Lane); and West Field Road. The Town of Tilt Cove including Main Street. LA SCIE: Apartment Road; Budgell's Lane; Butt's Lane; Church Lane; Council Road; Critch-Foster Road; Critch's Lane; Don's Road; Farm Road; Foster-Bawn Road; Foster-Ward Road; Foster-Ward Road; Veteran's Lane; Stadium Road; Thomas Road; Veteran's 330 Lane; Water Street (Even and odd numbers 90 to 185, east of Boone's Lane); and Whalen's Road.

	ELECTORAL DISTRICT OF BAIE VERTE - GREEN BAY: OFFICIAL RESULTS											
No.	Poll	Eligible Vot	ers	Ballots Counted								
		Revised 2021 List	Number of Swear Ins at the Polls	PADDOCK, Lin PC	WARR, Brian H. LIB	Rejected Ballots	Total Ballots					
1	Advance Poll	9,827	46	277	305	2	584					
2	Special Ballots	9,906	-	1,710	1,853	24	3,587					
				1,987	2,158	26	4,171					

## **ELECTORAL DISTRICT OF BAIE VERTE - GREEN BAY VOTER TURNOUT RESULTS**

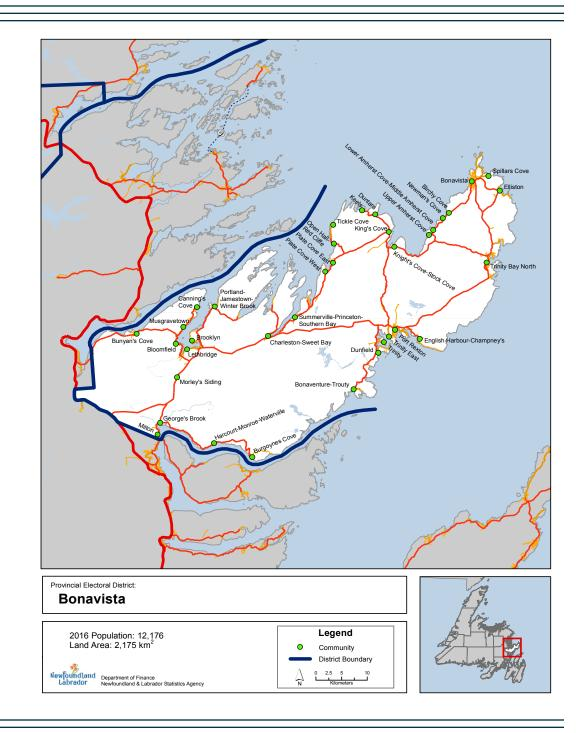
No.	Polling Division	No. of Electors	Advance Polls	Special Ballot Round One	Special Ballot Round Two	Total Voted	Turnout (%)
01	Baie Verte - Green Bay	159	3	10	68	81	50.94%
02	Baie Verte - Green Bay	217	0	6	87	93	42.86%
03	Baie Verte - Green Bay	289	5	13	110	128	44.29%
04	Baie Verte - Green Bay	234	2	5	95	102	43.59%
05	Baie Verte - Green Bay	253	9	10	95	114	45.06%
06	Baie Verte - Green Bay	171	0	8	47	55	32.16%
07	Baie Verte - Green Bay	345	58	24	104	186	53.91%
08	Baie Verte - Green Bay	292	56	15	109	180	61.64%
09	Baie Verte - Green Bay	274	4	15	77	96	35.04%
10	Baie Verte - Green Bay	225	4	3	86	93	41.33%
11	Baie Verte - Green Bay	338	21	22	136	179	52.96%
12	Baie Verte - Green Bay	78	3	7	44	54	69.23%
13	Baie Verte - Green Bay	106	3	4	46	53	50.00%
14	Baie Verte - Green Bay	85	2	2	36	40	47.06%
15	Baie Verte - Green Bay	252	3	8	83	94	37.30%
16	Baie Verte - Green Bay	292	1	5	114	120	41.10%
17	Baie Verte - Green Bay	557	51	109	161	321	57.63%
18	Baie Verte - Green Bay	282	27	23	103	153	54.26%
19	Baie Verte - Green Bay	241	32	12	51	95	39.42%
20	Baie Verte - Green Bay	275	33	15	93	141	51.27%
21	Baie Verte - Green Bay	88	2	19	13	34	38.64%
22	Baie Verte - Green Bay	246	24	15	76	115	46.75%
23	Baie Verte - Green Bay	260	20	11	65	96	36.92%
24	Baie Verte - Green Bay	262	45	17	81	143	54.58%

## **ELECTORAL DISTRICT OF BAIE VERTE - GREEN BAY VOTER TURNOUT RESULTS**

No.	Polling Division	No. of Electors	Advance Polls	Special Ballot Round One	Special Ballot Round Two	Total Voted	Turnout (%)
25	Baie Verte - Green Bay	175	4	2	69	75	42.86%
27	Baie Verte - Green Bay	110	2	2	53	57	51.82%
28	Baie Verte - Green Bay	85	2	3	34	39	45.88%
29	Baie Verte - Green Bay	181	1	3	51	55	30.39%
30	Baie Verte - Green Bay	359	0	2	117	119	33.15%
31	Baie Verte - Green Bay	105	0	4	25	29	27.62%
32	Baie Verte - Green Bay	240	1	0	75	76	31.67%
33	Baie Verte - Green Bay	223	0	3	73	76	34.08%
34	Baie Verte - Green Bay	83	0	1	47	48	57.83%
35	Baie Verte - Green Bay	306	24	19	113	156	50.98%
36	Baie Verte - Green Bay	244	34	10	66	110	45.08%
37	Baie Verte - Green Bay	356	47	59	90	196	55.06%
38	Baie Verte - Green Bay	234	0	2	65	67	28.63%
39	Baie Verte - Green Bay	44	1	0	22	23	52.27%
40	Baie Verte - Green Bay	263	2	2	74	78	29.66%
41	Baie Verte - Green Bay	136	3	0	34	37	27.21%
42	Baie Verte - Green Bay	134	0	1	33	34	25.37%
43	Baie Verte - Green Bay	58	1	3	15	19	32.76%
44	Baie Verte - Green Bay	113	0	0	15	15	13.27%
45	Baie Verte - Green Bay	144	0	0	23	23	15.97%
46	Baie Verte - Green Bay	148	0	8	74	82	55.41%
47	Baie Verte - Green Bay	339	33	9	82	124	36.58%
48	Baie Verte - Green Bay	334	23	16	80	119	35.63%

# POLLING DIVISION RECAPITULATION OF VOTES FOR THE ELECTORAL DISTRICT OF BONAVISTA

February 13, 2021 Provincial General Election



	ELECTORAL DISTRICT OF BONAVISTA: SUMMARY OF POLLING DIVISIONS	
	Total number of Polling Divisions in District: 45	
	Total Number of Registered Electors in District: 9,169	
Poll	Boundary Descriptions	Registered Electors
1	TRINITY BAY NORTH (LITTLE CATALINA): Alexander Road; Atlantic View Road; Branch Road; Bridgets Crescent; Canada Drive; Carlton Creek Road; Church Road; Circular Road; Dalton's Road; Dayton Road; Duke's Road; Elizabeth Avenue; Farm Road; Forest Road; Garland's Road; Goodyear's Road; Harbour View Road; Harvey's Path; Hillview Road; Ivany's Lane; James Road; Jim's Place; Kings Road; Little Catalina Road; Lookout Drive; Maidment's Hill; Main Road; Mars Meadow Crescent; Memorial Drive; Piercey's Lane; Piercey's Place; Rennies Hill; River Road; River of Sticks Road; Stagg's Road; Tippett's Road; Townsview Road; Valley View Road; and Water Street.	311
2	TRINITY BAY NORTH (CATALINA): Abbott's Lane; Barbour's Road; Duggan's Road; East Point Road; Elizabeth Drive; Gullage Road; Main Street; Marine Drive; Sailors Hill; Sandy Point Road; Seaview Drive; Sheppard's Cove Road; Stead's Road; Sydney Avenue; and Tower Road.	332
3	TRINITY BAY NORTH (CATALINA): Astor Avenue; Ayles Road; Bakers Lane; Bond Street; Broderick's Lane; Chard's Road; Charles Granger Memorial Drive; Chaulk's Road; Church Avenue; Churchill Avenue; Coleridge Road; Collins' Lane; Discovery Trail (Even numbers 246 to 540, odd numbers 245 to 583, including Shirley's Haven 312 Discovery Trail); Frederick Avenue; Guy's Lane; Harbour View Drive; Hart's Road; Hiscock's Lane; Jeans Hill; Johnson's Place; Joy Place; Lookout Park Road; Manual's Hill; Mason Place; McCormick Crescent; Montgomery Crescent; Mount Batten Avenue; Primrose Avenue; Ryan's Road; Simms Road; Snows Road; Thorburn Road; White's Lane; Wood's Road; and Wood's Road Extension.	299
4	TRINITY BAY NORTH (PORT UNION): Blackmore Road; Bungalow Hill; Coaker Drive; Discovery Trail (Even numbers 100 to 244, odd numbers 101 to 243); Duffett's Hill; Forester's Lane; Harbour View Road; Lodge's Lane; Look Out Hill; Main Street South; Norman's Hill; Reid Road (Including St. Catherines Haven); River Road; Sims Road; Southside Road; Station Lane; Sutton Road; Thompson Avenue; and Wiltshire's Road.	295
5	TRINITY BAY NORTH (Melrose): Club Road; Harbour Road; Humphrey's Road; Mackey's Lane; Main Road; New Road; Rock Hill Road; Route 230; and Shore Road.	200
6	ENGLISH HARBOUR, CHAMPNEY'S EAST, CHAMPNEY'S WEST and CHAMPNEY'S ARM: The community of English Harbour. The community of Champney's East. The community of Champney's West. The community of Champney's Arm including Champney's West Road; Main Road; and Randell's Point.	139
7	PORT REXTON and TRINITY EAST: The Town of Port Rexton including Bailey's Head; Ballett's Lane; Bannister's Lane; Batson's Road; Berry Hill Road; Brook Road; Butler's Lane; Church Road; Devil's Cove Road; Dog Cove Road; Fisher's Lane; Gun Hill; Halfway Hill Road; Level Road; Long Lane; Main Road; Middle Brook Road; Mill Road; Mint Brook Hill Road; Mouland's Lane; Piercey's Loop; Randell's Lane; Ridge Road; Robin Hood Road; Rocky Hill Road; Sam's Hill; Ship Cove Road; Slipway Road; Smoke Alley; Station Road; Stock Cove Road; World Pond Road; and Yellow Marsh Lane. The community of Trinity East.	305
8	TRINITY (Trinity Bay): The Town of Trinity including Ash's Lane; Bayley's Hill; Bugden's Lane; Church Road; Clinch's Lane; Cookeyley's Road; Court House Road; Cross's Lane; Dandy Lane; Discovery Trail (Also known as Route 230); Dock Lane; Fleet Street; Gallavan's Lane; Garland Road; Hannah Hiscock's Hill; High Street; Hill Street; Hunt's Loop; Jenkins Road; Junction Road; Main Road; Pye Corners; Railway Road; Route 239; Station Road; Stoneman's Lane; Taverner's Path; Trinity Access Road; Victoria Road; Water Street; and West Street.	110

#### **ELECTORAL DISTRICT OF BONAVISTA: SUMMARY OF POLLING DIVISIONS** Total number of Polling Divisions in District: 45 Total Number of Registered Electors in District: 9,169 **Boundary Descriptions** Registered Electors GOOSE COVE, DUNFIELD, and TROUTY: The community of Goose Cove including Hewitt's Lane; and Main Street. The community of Dunfield including ACW Hall Road; Beach Road; Clarke's Road; Main Road; Miller's Road; Road to Fort Point; Spurrell's Road; and Woolridge Road. The 161 community of Trouty. 70 NEW BONAVENTURE and OLD BONAVENTURE: The community of New Bonaventure. The community of Old Bonaventure. KEELS: The Town of Keels. 49 DUNTARA: The Town of Duntara. 32 BONAVISTA: Baker's Marsh Road; Bishop's Lane; Butt's Lane; Doody's Hill; Fifield's Lane; Folley Hill; Ford's Hill; Maidment's Lane; Marine Centre Road; 230 13 Old Catalina Road; Old Quarry Road; Russell's Lane; Ryan's Hill; Saints Lane; Sheppard's Dock Road; Stagg's Lane; Tom Paul's Hill; and Whiterock Road. BONAVISTA: Anderson Crescent (Including Golden Heights Cottages, 5 to 7 Anderson Crescent); Bakepot Pond Road; Carroll's Lane; Caufield's Lane; Grant's Lane; Hospital Road (Including the Bonavista Peninsula Health Centre Chronic Care); Joy's Lane; Look Out Road; Marshfields Hill; River Styx 232 Road; Sexton's Hill; and Sweeney's Lane. BONAVISTA: Beaver Pond Road; Canon Bayley Road; Church Street; Confederation Drive (Including Bonavista Retirement Home, 127 Confederation Drive); Forbes Street; Humby's Lane; Lench Lane; Long Pond Road; Mount Prospect Street; Norman's Lane; Route 230 (Including Paradise Farm); 288 Rutherford Crescent; Ryder's Lane; Shelley's Road; Temperance Street; Templeman's Lane; and White's Lane. BONAVISTA: Ackerman's Lane; Adam Pardy Drive; Alexander Road; Campbell Street (Including Golden Heights Manor, 27 to 43 Campbell Street); Candow's Lane; Chapel Hill; Coster Street; Dwyer Street; Elliston Road; Etsell's Lane; Jubilee Lane; Lawrence Lane; Michael Ryder Place; Miles Lane; 280 Neck Road; Randell's Road; Reader's Lane; Russelltown Road; Station Road; and Strathies Road. ELLISTON, MABERLY, and THE NECK: The community of Elliston including Ack's Lane; Bonavista Road; Brook Road; Catalina Road; Circular Road; Coles Road; Cove Road; Crewe's Lane; Dunn's Road; East Road; Farm Road; George's Road; Henry Street; Klondike Road; Maberly Road; Main Street; Main 233 Street North; Norwest Road; Old Road; Pearce's Lane; Pier Road; Point Road; Porters Road; Sandy Cove Road; Shore Road; and Trickem Road. The community of Maberly. The community of The Neck. BONAVISTA and SPILLARS COVE: Bon Moor Road; Chard's Hill; Collier's Pond Road; Cooper's Hill; Edmund's Lane; Faulkner's Hill; Faulkner's Hill 18 334 Extension; Heath Lane; Keel's Road; Sebastian Drive; Whiffen Place; and Windlass Drive. The community of Spillars Cove including Spillars Cove Road. BONAVISTA: Abbott's Lane; Bakeapple Marsh Road; Benny's Road; Groves Lane; Henry's Lane; Little Lane; Mayne Lane; Oakley's Lane; Squarrey Lane; 250 Swyers Hill: Tremblett's Hill: and Way's Road. BONAVISTA: Cape Shore Road; Cellar Hill Road; Durdle's Lane; Fisher's Lane; Linthorne's Lane; Mouland's Lane; Phillip's Lane; Power's Lane; Short's 239 20 Lane; and Winsor Place. BONAVISTA: Bayview Hill; Butler Crescent; Carpenter's Lane; Dunn's Road; Ellis Lane; Hayward's Place; House Lane; Lander's Lane; Marsh Road; 21 216 Meade Hill Road; Mullay's Lane; Red Cove Road; Red Point Road; and Ward Crescent.

#### **ELECTORAL DISTRICT OF BONAVISTA: SUMMARY OF POLLING DIVISIONS** Total number of Polling Divisions in District: 45 Total Number of Registered Electors in District: 9,169 **Boundary Descriptions** Registered Electors BONAVISTA: Ayles Road; Ayles Road South; Beach Lane; Bland's Lane; Bob's Lane; Breakwater Lane; Chard's Place; Dyke's Lane; Fitzgerald's Lane; Hunt's Hill; Jasmine Lane; Long Beach Road; Long Drung; Mifflin's Lane; Mockbeggar Road; Moses Point Road; Newman's Point Place; O'Connell's 222 Lane; Old Days Road; Powell's Lane; Rolling Cove Road; Roper Street; Smith Lane; Soper's Lane; Sweetland's Hill; Thompson's Lane; and Warren's Lane. BONAVISTA: Birchy Place; Brown's Hill; Burge Place; Canaille Road; Davis Lane; Downey's Lane; Harris Street; Hawkins Lane; John Cabot Drive; Long 297 Lane; Robbins' Lane; Rocky Drung; Rocky Drung; Extension; Rolls' Hill; Sharpe's Lane; Skiffington's Lane; Spruce Grove Road; and Well's Road. BIRCHY COVE, NEWMANS COVE and AMHERST COVE: The community of Birchy Cove. The community of Newmans Cove including Highway 235. The 24 190 community of Lower Amherst Cove. The community of Middle Amherst Cove. The community of Upper Amherst Cove. KNIGHTS COVE, STOCK COVE and KING'S COVE: The community of Knights Cove. The community of Stock Cove. The Town of King's Cove. 146 OPEN HALL, RED CLIFF (Bonavista Peninsula) and TICKLE COVE: The community of Open Hall. The community of Red Cliff. The community of Tickle 97 26 Cove. PLATE COVE EAST and PLATE COVE WEST: The communities of Plate Cove East and Plate Cove West. 27 208 SUMMERVILLE, PRINCETON and SOUTHERN BAY: The community of Summerville including Summerville Road. The community of Princeton. The 28 269 community of Southern Bay. CHARLESTON: The community of Charleston including Art Fry's Road; Branch Road; Discovery Trail (Also known as Route 230); Frank's Place; Legion 93 Road; Mary Jane's Place; Pike's Road; Station Road; and The Loop. SWEET BAY: The community of Sweet Bay including Bill's Place; Blueberry Hill; Bob's Place; Dalton Place; Dock Brook Place; Dooley's Lane; Harbour 73 View Road; Jerry's Place; Kelly's Lane; Mahoney Hill; Nolans Hill; and O'Neil's Place. BROOKLYN: The community of Brooklyn including Bear Cove Road; Birch Place; Hancock's Place; Main Road; Mill Road; Ocean View Crescent; Pablo's 150 31 Place; Palmer's Place; Peacock Place; Skiffington Place; Tom Brown Place; and Waterview Place. PORTLAND and JAMESTOWN: The community of Portland including Birch Hollow; Curtis Place; Gillcup Place; Holloway Meadow; Juniper Place; Main Road; Maxwell Place; Mill Place; Pike Place; and Portland Drive. The community of Jamestown including Aspen Place; Birch Place; Frye's Place; Han-150 cock Place; Island View Drive; Jack's Place; Long Beach Road; Main Road; Moss Place; Pye's Place; Well's Place; and Wharf Road. WINTERBROOK: The community of Winterbrook including Church Hill; Gould's Place; Harbour Side Drive; Line Road; Ralph's Place; Roger's Place; 50 Russell's Place; and Welshes Brook Road. BLOOMFIELD: The community of Bloomfield including Alex Holloway's Road; Main Road; Parson's Road; Sexton's Hill; Sexton's Road; Skiffington's 410 34 Road; Wharf Road; and Wiseman's Road.

### **ELECTORAL DISTRICT OF BONAVISTA: SUMMARY OF POLLING DIVISIONS** Total number of Polling Divisions in District: 45 Total Number of Registered Electors in District: 9,169 **Boundary Descriptions** Registered Electors MUSGRAVETOWN: Abby Road; Anglican Cemetery Road; Bayview Estates; Brown's Lane; Bunyan's Cove Road; Church Lane; Faith's Lane; Garden Path Road; Grandview Drive; Greening Place; Greening's Road; Gulliford's Lane; Humby Drive; Islandview Drive; John Deere Road; Lonz's Hill; Matthew's Lane; Max's Lane; Northwest Road; Oakley's Lane; Pond Road; Post Office Lane; Skiffington's Lane North; Skiffington's Lane South; Skipper's Lane; 205 Stagg Steady Drive (Including Greenwoods Seniors Citizens Home, 22 Stagg Steady Drive); Twin Garden Drive; United Church Cemetery Road; Vincent's Lane; Well's Road; Windsor's Lane; and Wiseman's Lane. MUSGRAVETOWN: Daisey Lane; Goose Bay Drive (Also known as Main Road); Jack Russell's Lane; Keat's Lane; Skippy Drive; Templeman's Lane; Upper 216 Garden Lane; Waterside Drive; and Young's Lane. CANNINGS COVE: The community of Cannings Cove including Brook Road; Chatman's Hill; Joe's Lane; Long Tom's Cove Road; Main Road; Mesh Road; 199 Penny's Road; and Recreation Lane. BUNYANS COVE: The community of Bunyans Cove including Chatmans Road; Church Road; Gords Road; Hobbs Road; Keats Road; Line Road; Main 329 Road; Myles Hill; Penneys Road; Spare Road; and Walts Road. LETHBRIDGE: Beach Place; Blundon's Point; Harris Place; Holloway Place; Main Road (From the United Church going west to end of Town); 210 Oceanview; Old Branch Road; Osmond Place; Pardy Place; and Russell Place. LETHBRIDGE and MORLEY'S SIDING: The community of Lethbridge (From the Unitied Church going east to the Fire Hall) including Albert Holloway's Road; Alder Place; Diamond's Road; Driftwood Place; Farm Path; Fire Hall Road; Fred Gould's Road; Heritage Place; Highway 234 (To Brooklyn Road); Main Street (From the United Church to the Fire Hall, including the bottom of the Arm and Cabot Highway to Twelfth Mile); Mitchell's Lane; Paul 268 Langdon's Road; Spruce Lane; Station Road; and Tucker's Hill. The community of Morley's Siding including Discovery Trail; Humby's Road; and Templeman's Road. GEORGE'S BROOK-MILTON: The community of George's Brook including Bailey's Road; Blackmore Road; Church Road; Ellis Road; Fred's Lane; 248 Highway 230; Mill Road; Ploughman Road; Spruce Hill; Stanley's Crescent; Stanley's Road; and Trinity Drive. GEORGE'S BROOK - MILTON: The community of Milton including Adam's Estates; Adam's Road; Baker's Lane; Bar Road; Bennett Drive; Blundon's Lane; Brickyard Road; Cormack Place; Lawrence's Lane; Maidment's Road; Penney's Lane; Random View Road; Stringer's Lane; Trinity Drive; and 248 Wallace's Road. HARCOURT and BARTON: The community of Harcourt. The community of Barton. 172 MONROE, WATERVILLE, GIN COVE and WHITE ROCK: Monroe. The community of Waterville. The community of Gin Cove. The community of White 44 60 Rock.

BURGOYNE'S COVE, NEW BURNT COVE, CLIFTON and HODDER'S COVE: The community of Burgoyne's Cove. The community of New Burnt Cove. The

community of Clifton. The community of Hodder's Cove.

54

	ELECTORAL DISTRICT OF BONAVISTA: OFFICIAL RESULTS										
No.	Poll	Eligible	Voters			Ballots (	Counted				
		Revised 2021 List	Number of Swear Ins at the Polls	GILL, Christine LIB	KING, Neil E.J. N-A	PARDY, Craig PC	WHEY, Timothy V. NDP	Rejected Ballots	Total Ballots		
1	Advance Poll	9,110	34	144	91	270	7	0	512		
2	Special Ballots	9,169	-	800	471	1847	63	17	3,198		
				944	562	2,117	70	19	3,710		

## **ELECTORAL DISTRICT OF BONAVISTA VOTER TURNOUT RESULTS**

No.	Polling Division	No. of Electors	Advance Polls	Special Ballot Round One	Special Ballot Round Two	Total Voted	Turnout (%)
01	Bonavista	318	4	5	102	111	34.91%
02	Bonavista	347	11	28	114	153	44.09%
03	Bonavista	312	6	30	129	165	52.88%
04	Bonavista	298	11	15	105	131	43.96%
05	Bonavista	201	4	5	69	78	38.81%
06	Bonavista	139	5	5	34	44	31.65%
07	Bonavista	313	35	11	88	134	42.81%
08	Bonavista	127	2	12	56	70	55.12%
09	Bonavista	164	0	24	39	63	38.41%
10	Bonavista	72	1	6	23	30	41.67%
11	Bonavista	52	0	0	17	17	32.69%
12	Bonavista	32	0	1	13	14	43.75%
13	Bonavista	232	27	25	57	109	46.98%
14	Bonavista	241	22	24	48	94	39.00%
15	Bonavista	291	13	28	58	99	34.02%
16	Bonavista	286	24	40	47	111	38.81%
17	Bonavista	236	9	13	65	87	36.86%
18	Bonavista	333	32	26	72	130	39.04%
19	Bonavista	249	13	8	64	85	34.14%
20	Bonavista	249	10	8	65	83	33.33%
21	Bonavista	218	8	13	56	77	35.32%
22	Bonavista	224	13	12	43	68	30.36%
23	Bonavista	302	28	28	68	124	41.06%
24	Bonavista	190	8	4	42	54	28.42%
25	Bonavista	150	6	10	37	53	35.33%

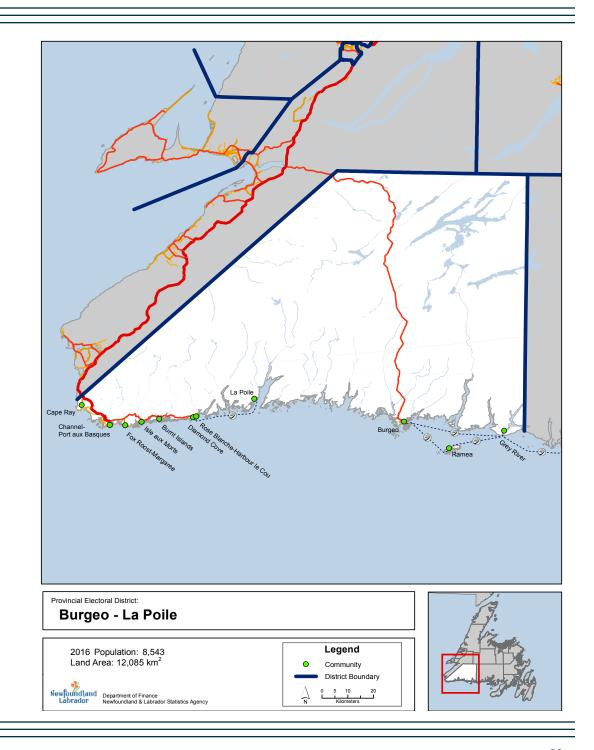
#### **ELECTORAL DISTRICT OF BONAVISTA VOTER TURNOUT RESULTS** Special Ballot Special Ballot Advance No. of **Polling Division** Turnout (%) No. **Total Voted** Polls Round One **Round Two** Electors Bonavista 47.96% Bonavista 52.36% Bonavista 40.99% Bonavista 41.67% 39.47% Bonavista 42.36% Bonavista 41.67% Bonavista Bonavista 73.68% Bonavista 39.10% Bonavista 49.08% Bonavista 47.93% 30.50% Bonavista 37.50% Bonavista 43.84% Bonavista 54.74% Bonavista Bonavista 41.02% Bonavista 47.19% Bonavista 39.88% Bonavista 56.14%

67.61%

Bonavista

POLLING DIVISION
RECAPITULATION OF VOTES
FOR THE ELECTORAL DISTRICT OF
BURGEO - LA POILE

February 13, 2021 Provincial General Election



## **ELECTORAL DISTRICT OF BURGEO - LA POILE: SUMMARY OF POLLING DIVISIONS**

Total number of Polling Divisions in District: 29

	Total Number of Registered Electors in District: 6,839							
Poll	Boundary Descriptions	Registered Electors						
1	GREY RIVER: The community of Grey River.	100						
2	RAMEA: Beach Road; Beachside Road; Cemetery Road; D.O.T. Road; Dominey Lane; Eavis Lane; Fisheries Road; Harbour Lane; Hospital Lane; Lookout Road; Neil's Lane; Organ's Lane; Point Road; Richard's Harbour Road; Scott's Cove Road; and Teal Pond Road.	201						
3	RAMEA: Augustus Lane; Church Road; Clayhole Road; Cookhouse Road; Hillcrest Road; Keepings Lane; Kendall's Lane; Lodge Road; Main Street; Man of War Road; Muddyhole Road; School Road; Swimming Pool Road; and Valley Road.	206						
4	BURGEO: Centennial Street; Cutlers Lane; Harbour View Crescent; Hare's Road; Ingrams Lane; Matthews Lane; Samway's Lane; Short's Lane; Small Island Road; and Webbs Road.	265						
5	BURGEO: Bobbetts Island Road; Church Road; Clements Place; Clements Road; Colliers Lane; Furbers Harbour Road; Goodyear Place; Hatcher Place; Hiscock's Lane; Main Street; Muddy Hole Road; Randell Place; Warren's Lane; and West Muddy Hole Road.	277						
6	BURGEO: Anderson's Lane; Clothier's Place; Inspiration Avenue; Inspiration Place; Messieur Place; Messieur's Road; Park Road; and Spencer's Road.	309						
7	BURGEO: Burgeo Place; Fish Plant Road; Lushman's Lane (Including Sou' West Seniors Complex, 4 Lushman's Lane); Park Place; Parsons Place; Peddle Place (Including Calder Health Care Centre, 7 Peddle Place); Peter Stride Park (Cabin area, Highway 480); Reach Place; Reach Road; School Road; Wooden Tilt Brook (Cabin area, Highway 480).	306						
8	LA POILE: The community of La Poile.	79						
9	ROSE BLANCHE: Big Bottom Road; Gulsh Road; Lighthouse Road; School Road; Styles Lane; Tunnel Road; and Water Bottom Road.	147						
10	ROSE BLANCHE, HARBOUR LE COU, and DIAMOND COVE: Rose Blanche: Highway 470; Lower Crow Cove Road; Main Street; Ministers Lane; Parsons Point; Savoury Heights; and Upper Crow Cove Road. The community of Harbour Le Cou Including Bucklands Lane; Clarkes Crescent; and Harbour Le Cou Road. The community of Diamond Cove.	250						
11	BURNT ISLANDS: Bottom's Lane; Church Street; Francis Lane; High Street; Hill Street; Main Street (Odd numbers); Rile Street; St. George's Lane; and Taylor's Lane.	238						
12	BURNT ISLANDS: Bay Road; Causeway Extension; Fox Roost Road; Harris Lane; Highway 470 (Odd and even numbers 143 to 316); Main Street (Even numbers); Plant Road; and West Street.	276						
13	ISLE AUX MORTS: Back Cove Road; Bens Road; Cemetery Road; Colemans Road; Elizabeth Street; Fanny Foots Road; Farm Road; Framptons Road; Harveys Road; Hiscocks Road; Hulans Road; Kings Road; Legallais Street; and Water Street.	258						
14	ISLE AUX MORTS: Barachois Road; Bush Point Road; Cotters Road; Cross Road; Highway 470 (Odd numbers 15 to 135, even numbers 22 to 96); Lafosses Lane; Lefrense Road; Lorie Pond Road; Marine Drive; Queens Road; and Ridgeview Crescent.	283						

## **ELECTORAL DISTRICT OF BURGEO - LA POILE: SUMMARY OF POLLING DIVISIONS**

Total number of Polling Divisions in District: 29

## Total Number of Registered Electors in District: 6,839

	lotal Number of Registered Electors in District: 6,839					
Poll	Boundary Descriptions	Registered Electors				
15	MARGAREE-FOX ROOST: The community of Margaree-Fox Roost including Main Street.	253				
16	CHANNEL-PORT AUX BASQUES: Feltham Avenue; Lawrence Lane; Legallais Street (Even numbers); Mackay Avenue; and Water Street East.	192				
17	CHANNEL-PORT AUX BASQUES: Bragg's Lane; Currie Avenue; Hillside Lane; Knott's Lane; Legallais Street (Odd numbers); Lillington Avenue; MacDonald Drive; and Stadium Road.	221				
18	CHANNEL-PORT AUX BASQUES: Baird Street; Clement Crescent; East Avenue; Forsey's Lane; Knox Avenue; and Water Street West.	206				
19	CHANNEL-PORT AUX BASQUES: Bennett's Lane; Charles Street; Irving's Lane; Main Street; Savoury's Lane; and Sheaves Lane.	278				
20	CHANNEL-PORT AUX BASQUES: Avalon Lane; Avalon Lane Extension; Bungay's Avenue; Church Lane; Citadel Street; Collier's Lane; Elizabeth Avenue; Legion Road; Nelson Avenue; Norman Avenue; Pleasant Street; Read Street; Vardy's Lane; and Walters Lane.	274				
21	CHANNEL-PORT AUX BASQUES: Base Road; Bedrock Avenue; Blackmore's Road; Bryne's Lane; Buttons Road; Gale Street; Hardy's Arterial; McNeil's Lane; Oceanview Lane; Regional Street (Even numbers); and Whites Road.	296				
22	CHANNEL-PORT AUX BASQUES: Chaulk's Lane; First Avenue; Harbour Lane; Lakeshore Road; Musseau's Lane; Osmond's Lane; Regional Street (Odd numbers); Seaview Lane; Second Avenue; and Warren's Road.	287				
23	CHANNEL-PORT AUX BASQUES: Anderson's Lane; Bayview Crescent; Brook Srteet; Brookside Lane; Caribou Road; Gullage's Drive; Harry's Lane; High Street; Hilltop Lane; Marine Drive; Midway Road; Park Lane; Rowe Street; Seaward's Lane; Shorts Lane; Skeard's Lane; Taylor's Lane; and Young's Lane.	240				
24	CHANNEL-PORT AUX BASQUES: Allen's Road; Carter's Lane; Grand Bay Road (All even Numbers); Grandview Crescent; Lomond's Lane; and Wharf Road.	182				
25	CHANNEL-PORT AUX BASQUES: Buttery Lane; Dowding's Lane; George's Road; Gilbert Place; Grand Bay Road (All odd numbers, including Gateway Gottages; Gateway Apartments, 1 Grand Bay Road; and Dr. Charles L. LeGrow Health Centre, 1 Grand Bay Road); Kettle's Lane; Kettle's Lane Extension; Leriche Street; Matthew's Road; Payne Street; and Wilson's Lane.	227				
26	CHANNEL-PORT AUX BASQUES: Legrow Street; and Sunset Drive.	232				
27	CHANNEL-PORT AUX BASQUES: Bay Street; Carson Crescent; and Cox Avenue.	181				
28	CHANNEL-PORT AUX BASQUES: Bar Haven Drive (Including Mountain Hope Manor, 2 Bar Haven Drive); Brigus Drive; Cabot Street; Dennis Road; Edna's Road; Grand Bay West Road; Hopedale Avenue; Kyle Lane; Morris Street; Smallwood Drive; and Tavernor Drive.	297				
29	CAPE RAY: The community of Cape Ray including Hill Top Road; Lighthouse Road; Main Street; Old Red Rock Road; and Park Road.	278				

	ELECTORAL DISTRICT OF BURGEO - LA POILE: OFFICIAL RESULTS										
No.	Poll	Eligible \	Voters	Ballots Counted							
		Revised 2021 List	Number of Swear Ins at the Polls	PARSONS, Andrew LIB	VANTA, Judy NDP	WHEELER- PARK, Ethan Maxwell PC	Rejected Ballots	Total Ballots			
1	Advance Poll	6,827	12	158	6	25	1	190			
2	Special Ballots	6,839	-	1,834	54	210	6	2,104			
				1,992	60	235	7	2,294			

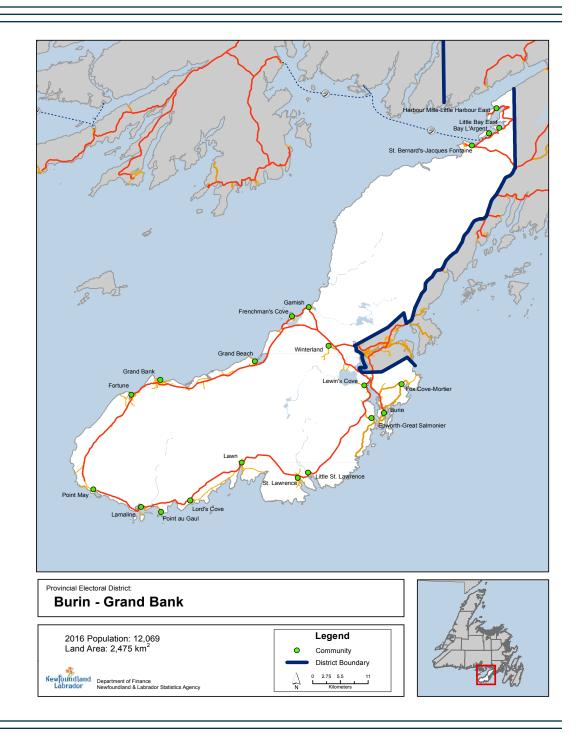
## **ELECTORAL DISTRICT OF BURGEO - LA POILE VOTER TURNOUT RESULTS**

No.	Polling Division	No. of Electors	Advance Polls	Special Ballot Round One	Special Ballot Round Two	Total Voted	Turnout (%)
01	Burgeo - La Poile	100	0	0	18	18	18.00%
02	Burgeo - La Poile	197	0	18	59	77	39.09%
03	Burgeo - La Poile	204	0	20	52	72	35.29%
04	Burgeo - La Poile	264	13	13	75	101	38.26%
05	Burgeo - La Poile	278	13	18	78	109	39.21%
06	Burgeo - La Poile	310	15	10	85	110	35.48%
07	Burgeo - La Poile	308	9	14	75	98	31.82%
08	Burgeo - La Poile	79	0	0	17	17	21.52%
09	Burgeo - La Poile	149	0	2	36	38	25.50%
10	Burgeo - La Poile	251	1	5	74	80	31.87%
11	Burgeo - La Poile	237	2	7	73	82	34.60%
12	Burgeo - La Poile	283	0	7	77	84	29.68%
13	Burgeo - La Poile	262	0	4	56	60	22.90%
14	Burgeo - La Poile	289	0	6	103	109	37.72%
15	Burgeo - La Poile	254	0	10	75	85	33.46%
16	Burgeo - La Poile	192	9	22	43	74	38.54%
17	Burgeo - La Poile	219	11	24	23	58	26.48%
18	Burgeo - La Poile	206	11	34	44	89	43.20%
19	Burgeo - La Poile	283	9	35	49	93	32.86%
20	Burgeo - La Poile	281	18	28	49	95	33.81%
21	Burgeo - La Poile	297	10	31	63	104	35.02%
22	Burgeo - La Poile	287	14	37	68	119	41.46%
23	Burgeo - La Poile	243	9	35	53	97	39.92%
24	Burgeo - La Poile	191	12	21	49	82	42.93%
25	Burgeo - La Poile	232	3	27	56	86	37.07%

ELECTORAL DISTRICT OF BURGEO - LA POILE VOTER TURNOUT RESULTS										
No.	Polling Division	No. of Electors	Advance Polls	Special Ballot Round One	Special Ballot Round Two	Total Voted	Turnout (%)			
26	Burgeo - La Poile	237	15	30	68	113	47.68%			
27	Burgeo - La Poile	184	7	44	43	94	51.09%			
28	Burgeo - La Poile	311	6	47	88	141	45.34%			
29	Burgeo - La Poile	287	3	8	70	81	28.22%			

# POLLING DIVISION RECAPITULATION OF VOTES FOR THE ELECTORAL DISTRICT OF BURIN - GRAND BANK

February 13, 2021 Provincial General Election



# **ELECTORAL DISTRICT OF BURIN - GRAND BANK: SUMMARY OF POLLING DIVISIONS**

Total number of Polling Divisions in District: 35

	Total Number of Registered Electors in District: 8,905						
Poll	Boundary Descriptions	Registered Electors					
1	FOX COVE-MORTIER and BURIN (PORT AU BRAS): FOX COVE-MORTIER, The Town of Fox Cove-Mortier including Antle's Hill Road; Beachy Cove Road; Brown's Hill Road; Dimmer's Lane; Garrison Point Road; Long's Road; Long's Point Road; Main Road; and Tides Point Road. BURIN (PORT AU BRAS): Church Street; Mud Lane; and South Side Road.	339					
2	BURIN: Brushett's Road; Burin Bay Crescent; Collins Lane; Collins Cove Drive; Daltons Lane; Darby's Road; Dock Lane; Footes Lane; Main Street (even numbers 470 to 494, odd numbers 641 to 663); Monroe Place; Oceanview Crescent; Oceanview Place; Parsons Point; Penneys Pond Heights; Penneys Pond Road; Police Road; Rocky Lane; Seaview Drive (even numbers 94 to 116, odd numbers 99 to 115); Seaview Drive (odd and even numbers 1 to 93); Ship Cove Crescent; and Union Road.	341					
3	BURIN: Bayview Drive; Clearview Drive; Clover Crescent; Fir Tree Road; Harbourview Drive; Inlet Road; Jorgenson's Road; Keel Street; Lefeuvres Road; Long Cove Square; Main Street (even numbers 358 to 468, odd numbers 519 to 639); Spar Crescent; and Topsail Road.	332					
4	BURIN: Coady's Place; Evergreen Crescent; Greenhill Crescent; Greenhill Road; Long Pond Road; Lundrigan's Lane; Main Street (even numbers 224 to 356, odd numbers 277 to 517); Pleasantview Road; Reggae Road; Ropewalk Lane; and Woody Lane.	368					
5	BURIN: Augustus Drive; Berryhill Drive; Clearwater Place; Greens Road; Hillview Heights; Juniper Lane; Legge's Road; Main Street (odd numbers 177 to 275, even numbers 116 to 222); Mitchell's Road; and Pike's Lane.	253					
6	BURIN: Brenton's Road; Bridget Estates; Eagle Road; Lupine Road; Main Street (odd numbers 1 to 175, even numbers 2 to 114 including Burin Peninsula Health Care Centre, 51-85 Main Street); Salt Pond Drive; Spelling Hill Place; Sugarloaf Road; Warren's Drive; and Winterland Road (odd numbers 1 to 129, even numbers 2 to 204).	279					
7	LEWIN'S COVE: Freshwater Pond Road; Hawse's Road; Main Road (even numbers); Pike's Road; Smith's Loop; and Wiscombe's Place.	246					
8	LEWIN'S COVE, BIG SALMONIER and EPWORTH: Gerald's Lane; Hollett's Place; Hollett's Road; Inkpen's Lane; Main Road (odd numbers); Manse Road; Parsons Road; Playground Loop. BIG SALMONIER: The community of Big Salmonier including Main Road. EPWORTH: The community of Epworth including Bugden's Point; Claudies Cove Road; Corbin Road; and Main Street (also known as Highway 220).	290					
9	LITTLE ST. LAWRENCE: The community of Little St. Lawrence including Burke's Road; Cove Road; Main Street; and Wharf Road.	81					
10	ST. LAWRENCE: Blue Beach Heights; Corporation Place; Hogan Street; Kelly's Lane; King's Lane; Lighthouse Road; Mannix Causeway; Marion Drive; Pollux Crescent; Riverside Drive; Seaview Street; St. Matthew Street; Turpin Street; Water Street East (also known as Herring Cove); and Water Street West.	308					
11	ST. LAWRENCE: Becks Lane; Director Drive; Iron Springs Road; Laurentian Avenue; Newfluor Crescent; Notre Dame Street; Pike's Drive; Pike's Lane; Salt Cove Brook; Slaneyvale; and Truxton Place.	317					
12	ST. LAWRENCE: Council Place; Fairview Avenue; Fairview Crescent (also known as Trailer Court); Mayor Avenue; Memorial Drive (including U.S. Memorial Community Health Centre, 38 Memorial Drive; and Kingsway Living, 20A Memorial Drive); Park Lane; Route 220; and St. Cecelia Street.	266					

#### **ELECTORAL DISTRICT OF BURIN - GRAND BANK: SUMMARY OF POLLING DIVISIONS** Total number of Polling Divisions in District: 35 Total Number of Registered Electors in District: 8,905 **Boundary Descriptions** Registered Electors LAWN: Bayview Lane; Cox's Road; Drake's Road; Drake's Road Extension; Edward's Lane; Harbour Drive; Harbour Drive Extension; Joe's Road; 255 13 Powerhouse Road; Quarry Road; and Shamrock Drive. LAWN: Brookside Road; Hickman Drive; Main Highway; Matthew Place; Price Avenue; Sandy Point Road; Strangside Road; Webber's Road; and 252 Webber's Road Extension. LORD'S COVE: The Town of Lord's Cove including Back Road; Graveyard Road; Lane Road; Loop Road; Main Road; Pond Road; Raybeck's Road; and 15 132 Slaney's Road. 69 POINT AU GAUL AND TAYLOR'S BAY: The Town of Point au Gaul. The community of Taylor's Bay including Main Street. 16 LAMALINE: The Town of Lamaline including Allan's Island Road; American Road (also know as Military Road); Chapel Path; Doyle's Lane; Grotto Road; 225 17 Hardwood Road; Hill Road; Hummick Road; Lamaline East Road; Lodge Road; Lodge Road North; and Main Road. POINT MAY: The Town of Point May including Calmer's Road; Cemetery Road (also known as Grave Yard); Church Lane; Main Road (also known as 175 18 Highway 220); Mayor's Road; Mick's Cove Road; Pie Duck Cove Road; Sesame Street; and Strickland's Road. FORTUNE: Benson Street; Bunkerhill Road; Cabot Place; Clouter's Lane; Community Street; Eldon Street; Forest Road; Forsey Road; Frank's Lane; Gaultois Place; Haddon's Lane; Harbour View Drive; Hayter Street; Hillier Street; Hornhouse Road; Lake Street; Lamaline Highway; Legion Road; 19 319 Mallard Road; Miles Road; Patten Place; Piercey Street; Rose's Lane; Snook's Road; Snook's Road Extension; Sunset Crescent; Temple Street; and Water Street. FORTUNE: Bennett Place; Brookfield Road; Brookside Road; Brunette Avenue; Ceko Place; Church Street; Collier Place; Cooper Lane; Dixon Street; Elford Street; Femme Road; Inkpen Place; Kelly's Place; King Street; Lafosse Road; Logwood Road; Miller's Road; Noseworthy Place; Pushthrough 314 Crescent; Ramea Place; and Springhill Road. FORTUNE: Bayview Street; Booth Place; Bradley Crescent; Centennial Street; Confederation Street; Evergreen Avenue; Farm Road; Haddock Road; 21 351 Haddock Road Extension; Hickman Place; Outer Drive; and Pinchmarsh Road. GRAND BANK: Bayview Place; Beckley Place; Burke Drive; Burke Place; Burt's Lane; Butlers Lane; Camp Street; Christian's Road; Citadel Road; College Street; Corkum Place; Courtney Place; Culp Place; Dunton Street; Emberley Place; Evans Street; Gough Place; Grandy's Road; Lower Water Street; 412 Main Street; Pleasant Street; Schooner Drive; Stanley Place; and Water Street. GRAND BANK: Atlantic Avenue; Blackburn Road; Charlotte Street; Church Street; Circular Place; Forsey Road; Forward's Lane; George Street; Hawkins 255 23 Street; Mullins Lane; Plumer Drive; Ralph Street; Seaview Road; Stoodley Place; Warrens Lane; West Street; and West Street Extension. GRAND BANK: Coronation Street; Elizabeth Avenue (including Blue Crest Interfaith Senior Cottages, 39 Elizabeth Avenue); Hyde Street; Jamieson 326 24 Avenue; Pearson Place; Smallwood Drive; and Stone's Place. GRAND BANK: Alsatian Drive; Beach Avenue; Brookview Place; Butt Street; Chilcott Place; Crowley's Lane; Handrigan Place; Hickman Street; Lee's Lane; Mistywave Crescent; Old Road; Patten Street; Plant Road; Riverside East; Riverside West; Rose Place; Senior Citizens Place (including The Blue 335

Crest Nursing Home, 1 Senior Citizens Place); and Tim's Lane.

#### **ELECTORAL DISTRICT OF BURIN - GRAND BANK: SUMMARY OF POLLING DIVISIONS** Total number of Polling Divisions in District: 35 Total Number of Registered Electors in District: 8,905 **Boundary Descriptions** Registered Electors GRAND BANK: Administrix Place; Allenby Place; Cemetery Road; Edwin Street; Grand View Boulevard (also known as Grand Bank Highway or Route 220 including The Grand Bank Retirement Living, 51A Grand View Boulevard); Greenwood Avenue; Hatcher Place; Hillview Street; Mable Dorothy 401 Boulevard; Malcolm Boulevard; Marine Drive; Oceanview Street; and Partanna Place. The cabin areas of Fraggle Rock, Grouse, Gumbo, Lance au Loup, Little Barasway (cabin area around Little Barasway), Molliers Road and Tomcod Path. FRENCHMAN'S COVE (Fortune Bay) and GRAND BEACH: The Town of Frenchman's Cove including Be's Lane; Church Road; Church Road Extension; Evergreen Lane; Golf Course Road; Lundrigan's Road; Main Street; Miles Road; Muddy Hole; Parkside Lane; Pump House Road; Route 210; and Stage 181 Head Road. The community of Grand Beach including Highway 210 (from Grand Beach intersection to residence of Sandy Cooper); Main Road; and Stern Pond. GARNISH: Barrisway Road; Captains Lane; Caranza Place; Church Street; Green Hill Road; Holley's Lane; Little Brook Road; Marsh's Road; Mayer Avenue; Mayo's Lane; Pardy's Point Road (including Ocean View Manor, 27 Pardy's Point Road; Partanna Street; Point Bully Place; Point Rosie Place; 222 River Drive; River Drive Extension; Seaview Drive; Short Road; Waterfront Road; Waterline Road; Well Path Road; and White's Lane. 218 GARNISH: Long Ridge Place; Rocky Lane; and Sunset Drive (also known as Main Road). WINTERLAND and TIDES BROOK (cabin area): The Town of Winterland including Branch Road; Burin Bay Road; Collins Crescent; Golden Sands Road; Highway 210 (also known as Burin Peninsula Highway; Route 210; and Main Highway); Kimberley Farm Drive; Marshall's Road; Northwest Brook 286 Road; Old Highroad; and Pioneer Drive. The area known as Tides Brook (cabin area); Lower Pony's Pond Road; Old Tides Brook Road; Our Cove Road; Pony's Pond Road; Tides Brook; Tides Brook Road; and Winterland Road (also known as Main Road). 91 HARBOUR MILLE and LITTLE HARBOUR EAST: The community of Harbour Mille and the community of Little Harbour East (Fortune Bay). LITTLE BAY EAST: The Town of Little Bay East including Baker's Lane; Cemetery Road; Crossroad; Factory Road; Harbour Road; Main Street; Punky 32 101 Drong; Spruce Avenue; and Water Street. BAY L'ARGENT: The Town of Bay L'Argent including Banfield Place; Bayview Street; Church Road; Harbour Road; Hilltop Road; House's Place; Main 191 Street; Pop Joe's Lane; Rail Road; Senior's Lane; Strawberry Lane; Sugarloaf Road; Top Road; Water Street; and Windy Circle. ST. BERNARD'S: The town of St. Bernard's including Anne's Hill; Ballfield Road; Bank Road; Cerf Path; Hackett's Lane; Hodder's Hill; Johnson's Road; 276 Lange De Cerf Road; Main Road; Nix's Road; Raymond's Road; Slide Path; Synard's Drive; and Whittle's Drive. JACQUES FONTAINE: The town of Jacques Fontaine including Allen's Lane; Barachois Crescent; Johnny Jim's Road; Main Road; and Seaview Drive. 98

	ELECTORAL DISTRICT OF BURIN - GRAND BANK: OFFICIAL RESULTS										
No.	Poll	Eligible Vo	oters	Ballots Counted							
		Revised 2021 List	Number of Swear Ins at the Polls	BANFIELD, Alvin NDP	DODGE, Fred R. PC	PIKE, Paul LIB	Rejected Ballots	Total Ballots			
1	Advance Poll	8,863	47	26	166	409	0	601			
2	Special Ballots	8,905	-	143	1,473	2,257	27	3,900			
				169	1,639	2,666	27	4,501			

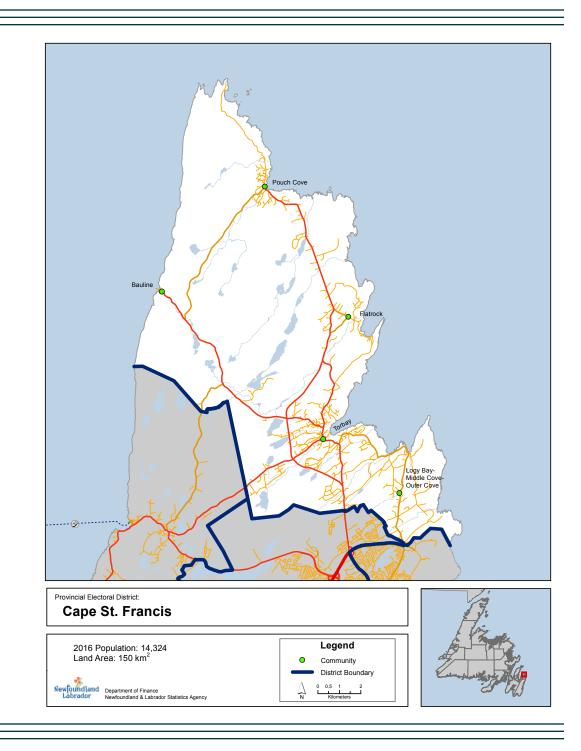
## **ELECTORAL DISTRICT OF BURIN - GRAND BANK VOTER TURNOUT RESULTS**

No.	Polling Division	No. of Electors	Advance Polls	Special Ballot Round One	Special Ballot Round Two	Total Voted	Turnout (%)
01	Burin - Grand Bank	361	5	17	137	159	44.04%
02	Burin - Grand Bank	351	18	16	119	153	43.59%
03	Burin - Grand Bank	349	7	9	118	134	38.40%
04	Burin - Grand Bank	372	40	40	119	199	53.49%
05	Burin - Grand Bank	265	21	9	109	139	52.45%
06	Burin - Grand Bank	291	36	22	112	170	58.42%
07	Burin - Grand Bank	255	12	22	79	113	44.31%
08	Burin - Grand Bank	288	18	15	90	123	42.71%
09	Burin - Grand Bank	83	12	3	32	47	56.63%
10	Burin - Grand Bank	314	63	16	120	199	63.38%
11	Burin - Grand Bank	329	75	11	149	235	71.43%
12	Burin - Grand Bank	270	28	46	100	174	64.44%
13	Burin - Grand Bank	264	0	6	140	146	55.30%
14	Burin - Grand Bank	258	4	7	110	121	46.90%
15	Burin - Grand Bank	130	0	3	54	57	43.85%
16	Burin - Grand Bank	68	0	0	20	20	29.41%
17	Burin - Grand Bank	225	1	4	96	101	44.89%
18	Burin - Grand Bank	176	4	7	67	78	44.32%
19	Burin - Grand Bank	335	26	13	143	182	54.33%
20	Burin - Grand Bank	320	41	9	136	186	58.13%
21	Burin - Grand Bank	376	38	18	154	210	55.85%
22	Burin - Grand Bank	420	29	19	168	216	51.43%
23	Burin - Grand Bank	261	7	5	118	130	49.81%
24	Burin - Grand Bank	329	34	28	115	177	53.80%
25	Burin - Grand Bank	337	17	27	106	150	44.51%
26	Burin - Grand Bank	401	17	46	142	205	51.12%

#### **ELECTORAL DISTRICT OF BURIN - GRAND BANK VOTER TURNOUT RESULTS** Advance Special Ballot No. of Special Ballot Polling Division Turnout (%) Total Voted Round One Round Two Polls Electors Burin - Grand Bank 47.89% Burin - Grand Bank 56.09% Burin - Grand Bank 56.14% 67.43% Burin - Grand Bank Burin - Grand Bank 46.24% Burin - Grand Bank 46.15% 53.03% Burin - Grand Bank Burin - Grand Bank 55.82% Burin - Grand Bank 50.00%

POLLING DIVISION
RECAPITULATION OF VOTES
FOR THE ELECTORAL DISTRICT OF
CAPE ST. FRANCIS

February 13, 2021 Provincial General Election



#### **ELECTORAL DISTRICT OF CAPE ST. FRANCIS: SUMMARY OF POLLING DIVISIONS** Total number of Polling Divisions in District: 28 Total Number of Registered Electors in District: 9,604 **Boundary Descriptions** Registered Electors LOGY BAY-MIDDLE COVE-OUTER COVE: Ashkay Drive; Biddiscombe's Road; Jenny's Way; Kinsella's Lane; Logy Bay Road (Odd numbers 469 to 635, even numbers 512 to 672, from the Outer Ring Road overpass to the intersection of Cadigan's Road); MaCull Lane; Marine Drive (Odd numbers 1 to 1 355 383, even numbers 2 to 372); Marine Lab Road; Milford Haven Close; Murphy's Lane; Roche's Road; Room's Place; Skip's Place; Snow's Lane (Odd and even numbers 1 to 63, from the intersections of Ashkay Drive to Logy Bay Road); and Walsh's Road. LOGY BAY-MIDDLE COVE-OUTER COVE: Clovelly Lane; Clover Dale Close; Devereaux Lane; Glenwood Place; Hickey's Road; Klondyke Road; Laurel Willow Close; Logy Bay Road (Odd numbers 637 to 771, even numbers 674 to 800); Lower Road; McDonald's Road; O'Brien Place; O'Neill's Road; 341 Power's Lane; Power's Farm Road; Savage Creek Road; and Stick Pond Road. LOGY BAY-MIDDLE COVE-OUTER COVE: Cadigan's Road; Chad's Lane; Cobbler Crescent; Doran's Lane; Doran's Place; Ivy's Way; Kavanagh's Lane; 3 371 Marine Drive (Even numbers 374 to 822, odd numbers 385 to 743); Red Cliff Road; Red Rocks Drive; Roman's Drung; and Tucamore Heights. LOGY BAY-MIDDLE COVE-OUTER COVE: Barnes Road; Big Meadow Drive; Killick Drive; Liam Drive; Middle Ledge Drive; Nugent's Road; O'Rourke's Lane; Old Pine Line; Outer Cove Road; Pine Line (Odd numbers 1 to 221, even numbers 2 to 248); Sandalwood Drive; Smart's Lane; St. Francis Road; 358 Stacks Lane; Tantam Place; and The Old Bog Road. LOGY BAY-MIDDLE COVE-OUTER COVE AND TORBAY: Albert Place; Blackberry Crescent; Cox Marsh Road; Granda's Lane; Jones Pond Road; Kennedy's Brook Drive; Marine Drive (Odd numbers 745 to 937, even numbers 824 to 920); Middle Cove Road; Morey's Lane; Nageira Crescent; Pine Line (Odd 361 numbers 381 to 457, even numbers 352 to 416); Pine River Road; Riverwood Place; and Waverley place. TORBAY: Bourne's Close; Clara's Place; Cordelia Crescent; Karon Drive; Kelly's Lane; Pine Ridge Crescent; Pulpit Rock Road; Roblin Place; Quarry Road 416 Extension; Roblin Place; Rosebud Street; and Torbay Road (Even numbers 842 to 1068, and odd numbers 861 to 1143). TORBAY: Brixham Crescent; Easterbrook Drive; Ellacombe Place; Falkirk Place; Fooster Place; Motion Drive; Motion Lane; Motion Drive Extension; 359 Ned's Place; Paul's Place; Sallesnik Lane; Torquay Place; and Upton Place. TORBAY: Coady's Lane; Convent Lane; Coppertop Place; Doyles & Quigleys Lane; Hearn Place; Marine Drive (Odd numbers 1 to 287, even numbers 2 339 to 294); and Spray Lane. TORBAY: Bellaventure Place; Cullen's Lane; Curran Place; Ellard Place; Lynch's Lane; Mahon's Lane; Mascarin Place; Piperstock Place; Quarry Road; 353 Quigley's Lane; Salerno Place; Seaview Avenue; Torbay Road (Even numbers 1070 to 1240, odd numbers 1145 to 1307); and Will's Place. TORBAY: Bridge Road; Bullock's Town Road; Cantwell Place; Duggan Place; McArthur Place; McBee Place; McCormick Place; McDuff Place; McEvoy 378 10 Street; McFayden Place; McGory Place; Reddy Drive; South Pond Road; and Tynedale Drive; .

TORBAY: Byrne's Place; Fleming's Hill; Holy Trinity Lane; North Pond Road (Including North Pond Personal Care Home, 12 North Pond Road); Torbay

Road (Even numbers 1242 to 1342, odd numbers 1309 to 1409); and Yeo's Lane.

11

327

#### **ELECTORAL DISTRICT OF CAPE ST. FRANCIS: SUMMARY OF POLLING DIVISIONS** Total number of Polling Divisions in District: 28 Total Number of Registered Electors in District: 9,604 **Boundary Descriptions** Registered Electors TORBAY: Anastasia's Place; Canon Marsh Road; Country Drive; Dan's Loop; Great Pond Road; Hiscock's Lane; Hunter Place; Keating's Pound Road; Liney's Place; Manning's Hill; Nolan's Lane; Patrick's Path; Robin's Pond Hill Road; Russworthy Place; Shea's Lane; Tina Place; and Whiteway Pond 338 12 Road. TORBAY: Barron's Lane; Bauline Line (Odd numbers 1 to 139, even numbers 2 to 140); Brown's Lane; Garden Road; Gosse's Lane; Kinsmen Place; 291 Matthew Drive; Reardon's Lane; Santa Maria Drive; Tapper Place; and Thomas Gardens. TORBAY: Barn Marsh Place; Bauline Line (Odd numbers 141 to 713, even numbers 142 to 712); Bernice Drive; Buckley's Hill; Camp Carey Road; Corner Path; Crowe's Lane; Franella Place; Keating's Place; Mary Mannings Place; Mayflower Drive; McGrath's Lane; Middle Three Island Pond Road; Pinch 369 Creek Place; Pond Side Lane; and Weather Station Road. TORBAY: Clement's Lane; Clement's Place; Eagle Ridge Drive; Field's Lane; Flora Drive; Galway Place; Humpty Marsh Road; Indian Meal Line (Even 15 364 numbers 2 to 598); Nathaniel Drive; Peter's Place; Scenic View Drive; Valley Loop Drive; Victor Place; and Woodfine's Lane. TORBAY: Captain Matthew Davis Drive; Cedarwood Lane; and Cherrywood Drive; Edgewood Lane; Forest River Road; Island Pond Place; Skippers 337 Landing; Victoria Place; Western Island Pond Drive; and Wildberry Lane. TORBAY: Barkwood Place; Concepta's Place; Indian Meal Line (Odd numbers 1 to 597); Rattling Brook Road; Riverbank Place; Riverbend Place; 394 17 Riverdale Drive; Riverview Place; Sprucewood Lane; Streamside Lane; and Woodbridge Lane. TORBAY: Beamerview Place; Birchy Nap Hill Road; Codner's Place; Donovan's Hill; Eustace Lane; Evening's Path; Gosse's and Rodger's Crescent; Hickey's Place; Jen's Place; Katrina Place; Lacey's Hill; Lower Street; Manning Place; Mill Lane; Mockin's Place; Moore's Valley Road; St. Nicholas Lane; 301 Texas Place; The Battery; and Upper Evening's Path. TORBAY: Ansteys Cove Lane; Crowley Place; Davalan Place; Dodd's Lane; Dunphy's Lane; Ellard's Lane; Gully Road; Martin's Lane; Martin's & Doyles Lane; Ocean View Drive; Oceanview Hill; Tapper's Cove Hill Road; Thorne's Lane; Torbay Road (Odd numbers 1411 to 1619, even numbers 1344 to 282 1588); Watts Pond Road; Whitten's Lane; and Whitty's Lane. TORBAY: Bradbury's Lane; Byrne's Lane; Charles Lane; Doody's Lane; Farmers Road (Also known as Tappers Farm Road); Gallow's Cove Road; Howlett's Avenue; Jakie's Place; Morris Avenue; Ryan's Road; Scott Place; Tantum View Lane; Torbay Road (Even numbers 1590 to 1790, odd numbers 264 1621 to 1877); and Wind Gap Road (Odd numbers 1 to 43, even numbers 2 to 48, in the Town of Torbay). FLATROCK: Admiral's Grove Road; Admiral's View Road; Boyles Lane; Caplin Road; Da's Place; Haley's Place; Hickey's Lane; Houlihan's Lane; Jack's Place; Kavanagh's Lane; Kavanagh's Place; Madeline's Ridge; Martin's Lane; Old Flatrock Road; Pouch Cove Highway (Odd numbers 1 to 429, even 394 numbers 2 to 426, in the Town of Flatrock); Wade's Lane; Wildberry Ridge Road; and Wind Gap Road (Odd numbers 45 to 523, even numbers 50 to 524, in the Town of Flatrock). FLATROCK: Adam's Place; Back Road; Blueberry Place; Dawe's Lane; Edward's Place; Everson Road; Hubert's Place; Levman's Place; Maher's Lane; Medalsis Meadow Mews; Medalsis Pond Road; Mike's Crescent; Morey's Place; Power's Lane; Preston's Place; Todd's Place; Uncle Jim's Place; and 367 Wind Gap Road (Odd numbers 525 to 663, even numbers 526 to 670, in the Town of Flatrock).

#### **ELECTORAL DISTRICT OF CAPE ST. FRANCIS: SUMMARY OF POLLING DIVISIONS** Total number of Polling Divisions in District: 28 Total Number of Registered Electors in District: 9,604 Registered **Boundary Descriptions** Electors FLATROCK: Annie's Way; Avalia Drive; Deer Marsh Place; Deer Marsh Road; Grace's Place; Hannah's Road; Hawkin's Place; Jane's Lane; Jesse's Place; Joe's Place; Judyy's Place; Laila's Road; Parson's Place; Philip's Place; Pouch Cove Highway (Even numbers 428 to 670, odd numbers 431 to 653, in the 433 Town of Flatrock); Red Head Road; Sankies Line; and Three Island Pond Road. POUCH COVE: Blackhead Road; Cameron Place; Foley Crescent; Joe Wall's Lane; Lawrence Lane; Main Road (Odd numbers 1 to 531, even numbers 2 to 530); MicNoel Place; Mountain Crescent; Murrin's Road; Satellite Road; Shoe Cove Road; Spout Road; Stiles Cove Road; Tom's Road; Vale Drive; 382 Wall's Road; and Wesbill Road. POUCH COVE: Bank Road; Birch Hill Road; Butler's Road; Connor's Lane; Diamond's Road; Evan's Hill; Goldsworthy's Road; Grassey Lane; Hollow Cove Road; Janes Lane; Main Road (Even numbers 532 to 598, odd numbers 533 to 597); Marsh Road; Meetinghouse Road; Moran Place; O'Keefe's Lane; 324 Old Road; Sams Place; and Whiterock Road. POUCH COVE: Back Road; Baldhead Road; Bonfire Hill Road; Bragg's Lane; Cape St. Francis Road; Castella's Lane; Central Hill; Connor's Hill; Connor's Loop; Farm Road; Goulds Road; Gruchy's Lane; Hudson's Lane; Jerome's Place; Jordan's Lane; Main Road (Odd numbers 677 to 891, even numbers 267 684 to 916); Meadow Place; Mundy's Road; New Road; Sullivan's Loop; and Williams Hill. POUCH COVE: Evans Road; Gruchy's Hill; Gully Road; Kirby Road; Main Road (Odd numbers 599 to 675, even numbers 600 to 682); Matt's Place; Newell Place; Noseworthy's Lane; Noseworthy's Hill; Pouch Cove Line (Odd numbers 421 to 1001, even numbers 604 to 1002); Rich's Place; River 322 Valley Place; School Lane; Strugnell's Marsh Road; Town Circle; and Welch's Road. BAULINE: Bauline Line (Even numbers 714 to 1406, odd numbers 715 to 1397); Bauline Line Extension (That portion of the Bauline Line Extension within the municipal boundaries of Bauline or Torbay); Brook Path; Legrows Road; Main Street; Pouch Cove Line (Odd numbers 1 to 211, even 267 numbers 2 to 188); Seaview Lane; and Western Point Lane.

	ELECTORAL DISTRICT OF CAPE ST. FRANCIS: OFFICIAL RESULTS									
No.	Poll	Eligible	Eligible Voters		Ballots Counted					
		Revised 2021 List	Number of Swear Ins at the Polls	FLEMING, Phyllis NDP	LANE, Ryan. NL ALL	WALL, Joedy PC	WHITTLE, Peter L. LIB	Rejected Ballots	Total Ballots	
1	Advance Poll	9,549	73	90	12	471	273	0	846	
2	Special Ballots	9,604	-	359	53	3,005	1,298	21	4,736	
				1,987	65	3,476	1,571	21	5,582	

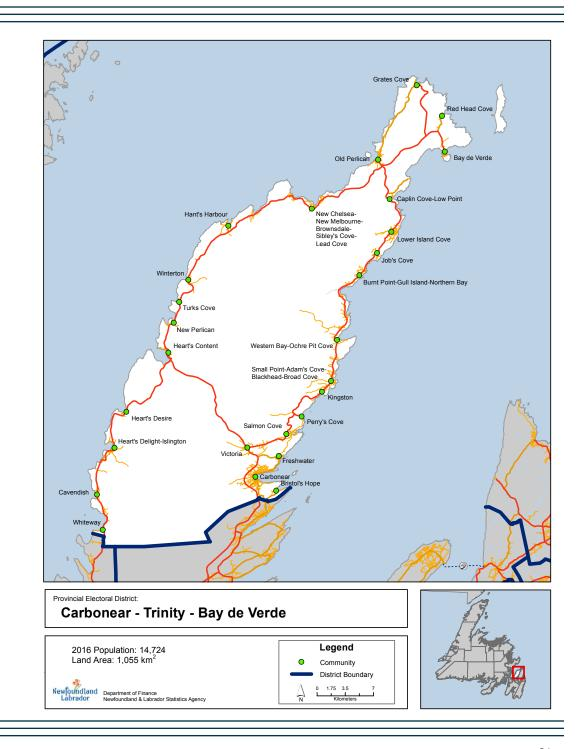
## **ELECTORAL DISTRICT OF CAPE - ST. FRANCIS VOTER TURNOUT RESULTS**

No.	Polling Division	No. of Electors	Advance Polls	Special Ballot Round One	Special Ballot Round Two	Total Voted	Turnout (%)
01	Cape St. Francis	378	28	61	130	219	57.94%
02	Cape St. Francis	356	30	54	124	208	58.43%
03	Cape St. Francis	415	26	51	163	240	57.83%
04	Cape St. Francis	390	33	48	181	262	67.18%
05	Cape St. Francis	388	43	46	111	200	51.55%
06	Cape St. Francis	457	69	68	178	315	68.93%
07	Cape St. Francis	386	53	42	147	242	62.69%
08	Cape St. Francis	354	41	59	102	202	57.06%
09	Cape St. Francis	373	44	39	97	180	48.26%
10	Cape St. Francis	388	52	43	111	206	53.09%
11	Cape St. Francis	324	40	78	57	175	54.01%
12	Cape St. Francis	355	26	67	92	185	52.11%
13	Cape St. Francis	297	27	54	68	149	50.17%
14	Cape St. Francis	382	28	95	102	225	58.90%
15	Cape St. Francis	405	42	48	144	234	57.78%
16	Cape St. Francis	362	31	39	137	207	57.18%
17	Cape St. Francis	422	46	56	147	249	59.00%
18	Cape St. Francis	306	26	59	76	161	52.61%
19	Cape St. Francis	285	30	58	78	166	58.25%
20	Cape St. Francis	263	15	65	66	146	55.51%
21	Cape St. Francis	433	14	43	177	234	54.04%
22	Cape St. Francis	387	12	63	160	235	60.72%
23	Cape St. Francis	461	18	53	168	239	51.84%
24	Cape St. Francis	406	21	65	162	248	61.08%
25	Cape St. Francis	342	19	52	133	204	59.65%

#### **ELECTORAL DISTRICT OF CAPE - ST. FRANCIS VOTER TURNOUT RESULTS** Special Ballot Special Ballot No. of Advance Turnout (%) Polling Division Total Voted Polls Round One Round Two Electors Cape St. Francis 281 8 54 120 182 64.77% 26 27 Cape St. Francis 359 45 161 221 61.56% 15 28 Cape St. Francis 288 5 39 127 171 59.38%

POLLING DIVISION
RECAPITULATION OF VOTES
FOR THE ELECTORAL DISTRICT OF
CARBONEAR - TRINITY BAY DE VERDE

February 13, 2021 Provincial General Election



# **ELECTORAL DISTRICT OF CARBONEAR - TRINITY - BAY DE VERDE: SUMMARY OF POLLING DIVISIONS**

Total number of Polling	Divisions in District: 47
Total Number of Registered	Flectors in District: 11.246

	Total Number of Registered Electors in District: 11,246	
Poll	Boundary Descriptions	Registered Electors
1	BAY DE VERDE: The town of Bay de Verde including Aunt Min's Lane; Back Road; Barter's Lane; Bears Cove Road; Blundons Point Road; Broom Cove Road; Cherry Hill Road; Church Hill Road; Coish's Road; Connaille Road; Emberleys Point Road; Farm Pond Road; Front Road; Harbour Hill Road; Highland Road; Knob Road; Ladder Point Road; Little Hill Road; Lockyer's Ground Road; Main Road; Main Highway (Also known as Route 70); Master's Road; Noonan's Lane; North's Lane; Potter's Road; Spring Hill Road; Tavernor's Road; Tom's Lane; and Walsh's Hill.	315
2	RED HEAD COVE: The community of Red Head Cove including Hatch's Road; Kehoe's Road; New Road; Norris' Road; Post Office Road; Red Head Cove Road (Also known as Main Road); and Stone's Hill Road.	81
3	GRATES COVE: The community of Grates Cove including Back Road; Church Drung; Daniels Cove Road; Ezekiel's Run; Grate's Cove Road; In the Bottom Road; Long Drung Road; Main Highway (Also known as Main Road); Martins Island Road; Meadus Lane; New Line Road; Old School Road; Park Road; Slipway Road; and Stanford's Lane.	133
4	OLD PERLICAN, DANIELS COVE: Old Perlican including Adam's Beach; Birchy Lane; Blow-Me-Down Drive; Bursey's Path; Button's Hill; Button's Hill Extension; Churley Circle; Daniel's Hill; Forge Road; Harbour View Street; Jersey Hill; Long's Hill; Main Street (Even numbers 578 to 646, odd numbers and higher); Marsh Pond Road; Mills Hill; Mills Hill Extension; Pollys Hill; Spring Hill Path; Station Drive (Including Perlican Terrace, 444 Station Drive, Baccalieu Retirement Living, 454 Station Drive, and Dr. A. A. Wilkinson Memorial Health Centre); Tilleys Garden Lane; Track Road; and Warren's Crescent. The community of Daniels Cove.	290
5	OLD PERLICAN: Barley Cloves Avenue; Breakwater Crescent; Brook Place; Bullocks Avenue; Burts Avenue; Church Road; Church Deep Hole Place; Circular Avenue; Collins Avenue; Cram's Lane; Green Place; Herders Street; Hibernia Street; Hollands Avenue; Hoskins Avenue; Kellys Street; Main Street (Odd numbers 1 to 577, even numbers 2 to 568); March Avenue; Marine Drive; School Road; Skirwink Avenue; Washing Brook Place; Whitman Drive; and Yellow Marsh Road.	222
6	LOWER ISLAND COVE, CAPLIN COVE (Conception Bay) and LOW POINT: The community of Lower Island Cove including Albert Snelgrove's Road; Blind Path; Blundon's Square; Burnt Woods; Bursey's Road; Cemetery Road; Critch's Road; Dogberry Hill Crescent; Emberleys Road; Fagners Road; Frank's Road; Fred Garlands Road; Garlands Hill; Gillinghams Road; Gully Hill Road; Hudson's Road; Johnson's Road; Knapman's Road; Lodge Hill Road; Mack Morris Road; Main Highway (Also known as Route 70); Mines Road; Mount Road; Peter Bursey's Road; Pigs Trough Road; Pond Hill Road; Red Land's Road; Square Road; Station Road; Tack's Marsh Road; Track Road; and Wheeler's Road. The community of Caplin Cove (Conception Bay) including Blundon's Square; Burseys Road; Fagners Road; Island Cove Hill; Johnny Bursey's Road; Lodging Hill Road; Main Highway (Also known as Route 70); Main Street; Old Track; Powers Road; Reynolds Road; Sailors Road; Valley Road; and Wharf Road. The community of Low Point including Hennessey's Road; and Main Road.	277
7	BURNT POINT (Conception Bay) and JOB'S COVE: The community of Burnt Point (Conception Bay) including Allan George's Lane; Brendan Milley's Road; Duke Milley's Road; Engine Mail Road; Grove Road; Long Marsh Road; Main Highway (Also known as Route 70); Main Street; Mousehole Road; Rodgers Road; Station Road; Tucker's Road; and Wick's Road. The community of Job's Cove including Amy's Hole Road; Colbert's Lane; Dawe's Road; Doyle's Lane; Ellie Jo's Way; English's Road; Jim Royal's Road; Main Highway (Also known as Route 70); Main Street; McDonald's Road; Milley's Road; Murphy's Road; Pottle's Road; Redland's Road; Rixon's Road; and Wattle Hill Road.	186

#### **ELECTORAL DISTRICT OF CARBONEAR - TRINITY - BAY DE VERDE: SUMMARY OF POLLING DIVISIONS** Total number of Polling Divisions in District: 47 Total Number of Registered Electors in District: 11,246 **Boundary Descriptions** Registered Electors GULL ISLAND: The community of Gull Island including Beach Road; Brook Road; Delaney's Road; Doyle's Lane; Doyle's Road; Edna Delaney's Road; Folly Road; Jim Oliver's Road; Joes Hill; Johnson's Road #2; Main Highway (Also known as Route 70); McCann's Road; Oliver's Road #1; Oliver's Road 200 #2; Pat Hogan's Road; Ridge Road; and Stockwoods Road. NORTHERN BAY: The community of Northern Bay including Buckler's Road; Cummings Pond Road; Dump Road; Hogan's Road; Isaac's Cove; Main Highway (Also known as Route 70); McCarthy's Road; Moore's Lane; Mullaly's Road; Noonan's Lane; O'Dwyer's Road; Old Highway; Oliver's Road; 203 Rockhead Road; Rocky Hill Road; Traffic Road; Woodfine's Road; and Woodrow's Road. OCHRE PIT COVE: The community of Ochre Pit Cove including Arch Path; Bank Road #1; Bank Road #2; Beach Road; Black Drung; Brook Road; Carnell's Road; Fogerty's Drung; Forest Road; Gillingham's Road; Halfyard's Road; Jacob's Road; Kielley's Road; Main Highway (Also known as Route 70); 136 Old Station Road; Roses Road; Tin Town; and Wharf Road. WESTERN BAY: The community of Western Bay including Basha's Road; Bradley's Cove Road; Caribou Road; Carter Sellar's Road; Cemetery Road; Clarke's Road; Clifty Pond Road; Farm Road; Fitzgerald's Road; Forest Road; Hogans Road; Main Highway; McDonalds Road; Newtown Road; Paddocks 281 11 Road; Peaches Road; Penney's Road; Puddester's Road; Reids Road; River Road; River Head Road; Roses Road; Sellars Road; Slades Road; Southside Road; Station Road; Taylor's Road; Western Bay Line Road; and Wilcox Road. BROAD COVE (Conception Bay), BLACKHEAD, and ADAMS COVE: The town of Broad Cove (Conception Bay) including Beach Road; Bobby Bursey Road; Cove Road; King's Road; LeGrows Lane; Lodge Loop Road; Main Highway (Also known as Route 70); Mulley's Cove Road; Mulley's Cove Road Extension; Reynold's Road; School House Road; Sea View Crescent; Slades Road; Station Road; Swamp Hill Road; and Trestle Road. The town of Blackhead including Bishop's Road; Burdens Lane; Fire Hill's Road; Forest Road; Forest Hill Road; Gander Road; Main Highway (Also known as Route 70); Moores 218 Lane; Old Church Road; Peaches Road; Pike's Road; Pumphouse Road; Ryan's Road; School Road; Taylor Road; Wharf Road; and White's Road. The town of Adams Cove including Baggs Lane; Baggs Road; Cave Lane; Chris Road; Cove Road; Diamonds Road; Evans Road; Georgie's Road; Hudson's Road; Jack's Lane; Jackies Road; Main Highway (Also known as Route 70); Moore's Road; Roland's Road; Station Road; and Wood's Garden Road. KINGSTON, SMALL POINT and SPOUT COVE: The community of Kingston including Bank Road; Batter Road; Church Road; Fahey's Road; Main Highway (Also known as Route 70); Marsh Road; Murphy's Road; Old Highway; Track Road; and Trunks Road. The town of Small Point including Back Road; Beach Road; Birch Hill Road; Cove Road; Flight's Road; Gover's Road; Kennells Road; Judges Road; King's Road; Main Highway (Also known as Route 175 70); Mulley's Cove Road; Old Highway; Vaughn's Hill Road; Peaches Road; Playground Road; Riddles Road; Rocky Road; School House Road; Vaughn Road; and Woodgarden. The community of Spout Cove. PERRY'S COVE and SALMON COVE: The community of Perry's Cove including Butts Path; Governor's Pond Road; Kings Road; Long Pond Road; Main Highway (Also known as Route 70); Main Street; Old Back Road; Old Spout Cove Road; Pond Road; Swain Road; and Wharf Road. Salmon Cove: 297 Betty's Drive; Butt's Road; Circular Road; Dry Hill; Elizabeth Avenue; Hillside Crescent; Kelloway's Lane; Loop Road; Main Highway East; Main Highway North (From bridge to Cape Horn); Old Main Road; Parsons Hill; Pine Grove Road; Roses Road; Sandy Lake Road; Slades Avenue; and Slades Hill.

SALMON COVE: Beach Avenue; Birch Cliff Drive; Birchy Road; Brookview Road; Cherry Lane; Cherry Lane Extension; Drung Road; Forest Pond Road; Main Highway South (From the school to the bridge); Northwest Brook Road; Penney's Avenue; Pondview Drive; Reuben Penneys Road; Ridge Road;

Ridgeview Road; Riverdale Crescent; Riverside Drive; Sylvie's Hill; and Valleyview Road.

268

#### **ELECTORAL DISTRICT OF CARBONEAR - TRINITY - BAY DE VERDE: SUMMARY OF POLLING DIVISIONS** Total number of Polling Divisions in District: 47 Total Number of Registered Electors in District: 11,246 **Boundary Descriptions** Registered Electors VICTORIA: Bear Freeway; Country Road; Dean's Road; Forest Road; Gulf Avenue; Highway East (Even numbers 2 to 430, including Maple Manor, 42 301 16 Highway East, and Sunrise Apartments, Highway East); King's Road; Lagoon Road; Main Highway; Old Track Road; Priddle's Road; and Slade's Road. CARBONEAR: Ash Avenue; Bennett's Hill; Beverley Road; Bond Street; Burden's Hill; Chipman's Lane; Church Hill; Coral Heights; Godden's Mash (Off Highroad North); Highroad North; Hiscock's Lane; Kerry Lane; King's Road; Kirby's Lane; Masonic Avenue; Nicholl Place; Northcott's Lane; Osmond's 228 Lane; Rocky Lane; Russell Street; Rusted Place; and Tyre's Drung. CARBONEAR: Am Young's Road; Bannerman Street; Bemister's Hill; Connollys Hill; English Hill; English Hill Extension; Moore's Hill; Musgrave Street; P.F. Finn Street; Tucker's Lane; and Water Street (Odd numbers 135 to 223, even numbers 150 to 234, all houses west of Church Hill to Railway Sta-193 tion). CARBONEAR: Baker's Lane; Butt's Avenue; Churchill Circle; Fraize Avenue; Lower Southside Road; Marshall Drive; O'Driscoll's Lane; Park Avenue; Pen-287 ney's Lane; Power's Lane; and Westcott Place. BRISTOL'S HOPE and CARBONEAR: Carbonear: Burgess Place; Circular Road; Cotter's Street; Discovery Place; Earle's Lane (excluding Pte. Josiah Squibb Memorial Pavilion, 3 - 6 Earles Lane); Gilmore Place; Highroad South (Even numbers 90 to 190, odd numbers 97 to 189, including Lanes Retirement Living Carbonear, 136 Highroad South); Mutrevville; Power Heights; Scarlet Ridge Road (Including Bellview Residence, 1 Scarlet Ridge Road); Winter Place; and Woodwynd Heights. Bristol's Hope: The community of Bristol's Hope including Barrett's Road; Beach Road (Also known as Rocky Lane); 461 Butler's Hill; Connor's Valley Road; Crawley Road; Harris's Lane; Harry Peddle's Lane; Main Road (Also known as Bristol's Hope Road); Main Road North; Main Road South; Mosquito Hill; Oceanside Drive; Peddle's Road; Peddle's Lane North; Peddle's Lane South; Point Road; Pond Road; Pondside Road; Southside Road; Taylor's Lane; and Thomey's Road. CARBONEAR: Calidora Place; D'iberville Street; Easton Place; Forward's Lane; Garland's Lane; Highroad South (Odd numbers 1 to 95, even numbers 2 to 88, including Carbonear General Hospital, 86 Highroad South); Jane's Avenue; Kelby's Corner; Newfoundland Drive; The Gap Road; and Willoughby 268 Drive. CARBONEAR: Blueberry Crescent; Canada Place; Charlie Laing's Path; CHVO Drive; Clarkes Road; Columbus Drive; Forest Road; Fox Farm Road; Goff Avenue; Hamilton's Lane; Industrial Crescent (Commercial); Mount Royal Estates; O'Keefe's Plains; Powell Drive; Remembrance Loop; Southwell 338 Place; Tilley's Place; and White's Road. CARBONEAR: Adelaide Street (Including Adelaide Estates, 75 Adelaide Street and Valley Estates, 85 to 91 Adelaide Street); Gunners Pond Road (Also 281 known as Fling's Pond Road); Islandview Crescent; Kimberley Place; Line Road; and Valley Road. CARBONEAR: Carlson Heights; Dwyer's Lane; French's Road; Hayden Heights; Kieley's Hill; Leslie Street; London Road; Oates Lane; Pondside Hill; Val-242 24 ley View Heights; and Whitely Drive. CARBONEAR: Charwood Road; College Road, Cross Roads; Beach Road; Grassy Lane; Jordan's Lane; Pike's Lane (Including Charwood Legion Manor, 3 218 Pike's Lane): and Pondside Road. CARBONEAR: Chapel Hill; Chapel Place; Chapel Street; Dunphy Avenue; Earleson Heights; Furey's Lane; Gladstone Road; Irishtown Road; Oceanview

221

Heights; St. Clare Avenue; and Stentaford's Lane.

# **ELECTORAL DISTRICT OF CARBONEAR - TRINITY - BAY DE VERDE: SUMMARY OF POLLING DIVISIONS**

Total number of Polling Divisions in District: 47

	Total Number of Registered Electors in District: 11,246	
Poll	Boundary Descriptions	Registered Electors
27	CARBONEAR: Bunker Hill; Crowdy Street; Drake's Hill; Gould's Road; Kim's Lane; O'Donovan's Lane; Oates Place; Patrick Street; and Rockey lane.	187
28	CARBONEAR: Ashley Road; Hillview Avenue; Hoyles Road; LeMarchant Street; Mahaney's Lane; Northwood Estates; Soper Avenue; and Warehams Road.	229
29	CARBONEAR: Across the Doors; Burke's Lane; Butt's Lane; Captain Frank's Lane; Coles Lane; Freshwater Road; Goodison Street; Harbour View Avenue; Horwood's Hill; Joe Taylor's Lane; LeMarchant Street Extension; Liberton's Hill; Lilly Pond Road; Long's Hill; Quarter's Lane; Saunders Avenue; Sutton's Hill; and Wexford Road.	252
30	CARBONEAR: Bay Street; Burnt Head Road; Crocker's Cove Point; Water Street (Odd numbers 1 to 133, even numbers 2 to 148 – all houses east of Church Hill to Freshwater Road).	229
31	FRESHWATER (CARBONEAR): The community of Freshwater including Broderick's Lane; Cemetery Road; Church Hill; Clement's Cove Road (Also known as Clown's Cove Road); Couvvage's Lane (Also known as White Rock Lane); Crossroads; Lilly Pond Road; Main Road; Noel's Road; Old Flat Rock Road; Parsons Lane; Peabody Lane; Plank Lane; Point Road; Ridge Road; Snow's Hill; Turkey Farm Road; and White Rock Road.	183
32	VICTORIA: Antle's Road; Bottom Loop; Black Road; Evely's Lane; Fisherman's Road; Main Highway (Even numbers 52 to 432, odd numbers 85 to 391); Manse Road; Murray's Hill; Old Track Road South; Powell's Road; Salmon Cove Road; Swansea Road; Vater's Road; and Willow Lane.	349
33	VICTORIA: Burnt Woods Road; Clarke's Lane; Cole's Place; Cole's Road; Deerings Road; Edward Clarke's Road; Highway East (Odd numbers 1 to 429, including Greenwood Senior Apartments, 87 Highway East); Hillview Crescent; Hillview Drive; Parson's Road; Powerhouse Road; Pryme Avenue; Snook's Road; Station Road; White's Lane; and Wildberry Lane.	329
34	VICTORIA: Ash Road; Baldwin's Road; Best Place; Church Road; Gully Path Road; Marsh Road; Penney's Hill; Priddle's Lane; Pye's Road; Rattle's Road; and Ron Clarke's Road.	312
35	HEART'S DELIGHT-ISLINGTON (Islington): The community of Islington including Batts Hill; Branton's Hill; Byrant's Road; Chisletts Hill; Clearview Hill; Easy Street; Greenwood Lane; Hauling Path; Jack's Lane; Long Point Cove Road; Lower Road; Main Highway (Route 80, also known as Main Road, including Golden Years Manor, 226 Main Highway); Meadow Avenue; Percy's Lane; Pond Road; Ridge Road; Track Road; Victoria Road; and Welsh's Hill.	181
36	HEART'S DELIGHT-ISLINGTON (Heart's Delight): The community of Heart's Delight including Andrews Lane; Bay View Avenue; Boar Point Hill Road; Church Street; Circular Road; Country Road; Crocker's Hill; Crockers Lane; Double Hills Road; Farm Road; Foote's Lane; Harbour Drive; Legge's Lane; Line Road; Main Highway (Also known as Route 80 and Main Road); Martins Pond Road; Mill Road; North East Side Road; Reid's Street; Sooley's Hill; Western Point; Wharf Road; Witch Hazel Road; and Youth Valley Road.	414
37	HEART'S DESIRE: The Town of Heart's Desire including Andrew's Lane; Bank Road; Beach Path; Beach Road; Bill Clarke's Lane; Bishop's Lane; Church Road; Clarence Hill; Clarke's Lane; Coombs Lane; Cross the Brook Road; Joe's Grade; Lahey's Drive; Langer's Road; Main Highway (Also known as Route 80 and Main Road); Newtown Road; Northover Drive; Old Road; Old Track Road; Penton's Lane; Peters Drive; Point Road; Spruce Lane; Station Road; Track Road; Whalens Loop; and Wharf Road.	167

#### **ELECTORAL DISTRICT OF CARBONEAR - TRINITY - BAY DE VERDE: SUMMARY OF POLLING DIVISIONS** Total number of Polling Divisions in District: 47 Total Number of Registered Electors in District: 11,246 **Boundary Descriptions** Registered Electors HEART'S CONTENT: The Town of Heart's Content including Alec Rowe's Lane; Backway Road; Bert Rowe's Lane; Church Lane; Cove Road; George Piercey's Lane; Greens Hill Road; Heart's Content Barrens; Main Highway (Also known as Route 80 and Main Road); Martin's Lane; Northern Point 324 Road; Office Hill Road; Old Road; Parish Hall Hill; Park Road; Plant Road; Point Road; Pond Road; Regular's Lane; Rockwood's Hill; Rockwood's Hill Road; Rowe's Bank; School Road; Shop Lane; Southern Cove Pond; Station Road; Tank Road; and Track Road. NEW PERLICAN: The Town of New Perlican including Beach Pond Road; Beaver Pond Road; Brook Road; Bryants Road; Burrages Lane; Church Road; Gut Road; Harbour Road; Heffords Road; Hiscock's Road; Indian Meal Road; Legge's Lane; Light House Road; Long Hill Path A; Long Hill Path B; Main 159 Highway (Also known as Route 80 and Main Road); New Road; Path Road; Peddle's Lane; Piercey's Square; Scott's Hill; Seaward's Road; Tory Road; Tory Road Extension; United Church Road; Vitter's Cove Path; and Vitters Cove Road. WINTERTON and TURK'S COVE: Winterton: Cemetery Road; Green's Hill; Highland Drive; Main Highway (Also known as Route 80 and Main Road); Maple Place; Old Road; P & R Lane; Pitcher's Hill; Pitcher's Path; Pitcher's Place; Point Road; Tucker's Hill; Wharf Road; and Winterhouse Road. The 205 community of Turk's Cove including Coates Road; Main Highway (Also known as Route 80); Turk's Cove Road; and Wharf Road. WINTERTON: Andrew's Lane; Babb's Road; Brinson's Hill; Brook Lane; Coates Hill; Downey's Lane; Green's Drive; Guide Grounds Road; Harbour View Drive; Harnum's Hill; Harnum's Lane; Hindy's Beach; and Hindy's Lane (Including Winter Holme Manor, 33 Hindy's Lane); Hiscock's Lane; Mill Lane; 177 Northern Point; Parrott's Hill; Parrott's Path; Pinhorn Lane; Pinhorn's Beach; Tucker's Lane; and Western Point. NEW CHELSEA and HANT'S HARBOUR: The Town of Hant's Harbour including Battlefield Road; Caplin Cove Road; Church Hill; Critch's Lane; Custard Head Road; Evan's Lane; Forge Hill; Forge Lane; Green's Lane; Hant's Harbour Road; Johnny's Lane; King's Road; Main Highway (Also known as Route 80 and Main Road; Marsh Road; Meade Road; Meade Garden Road; Mitchell's Lane; Waterline Road; Well Road; and Western Bay Road. The com-346 munity of New Chelsea including Bailey's Road; Belbin's Road; Belgium Road; Big Hill; Hand's Lane; Hand's Road; Harbour Road; Harris' Road; Lodge Road; Main Highway (Also known as Route 80); Old Highway; Pond Path Road; Secretary Road; Single's Lane; Southwest Path; West Path; Wharf Road; and Young's Road. LEAD COVE, SIBLEY'S COVE, BROWNSDALE & NEW MELBOURNE: The community of Lead Cove including Back Road; Hubbard's Road; Main Highway (Also known as Route 80); Old Lead Cove Road; Old Main Highway; and Wharf Road. The community of Sibley's Cove including Bank Road; Cemetery Road; Eddy's Lane; Eddy's Road; Eddy's Hill Road; Main Highway (Also known as Route 80); Old Road; Pond Path Road; Pryer's Road; Rodger's Road; Solomon's Road; Sparkes Road; Sparkes Road Extension; Squires Road; and Torquay Road. The community of Brownsdale including Austin Road; Bank 281 Road; Church Road; Hedley Sparke's Road; Hopkins Road; Main Highway (Also known as Route 80); March's Road; Matthews Road; Nixon's Road; Roses Road; Rowe's Road; Spark's Road; Thorne's Road; Western Path; and Whales Brook. The community of New Melbourne including Barrett's Road; Button's Road; Cemetery Road; Church Road; Driscoll's Lane; Goodwin's Road; Main Highway (Also known as Route 80); Old Highway; Old Ridge Road; Old School Road; Point Road; Salvage Point Road; and School Hill. CAVENDISH: The community of Cavendish including Bank Road; Beach Road; Cemetery Road; Main Highway (Also known as Route 80 and Main 234

Road); Mill Cove Road; Old Highway; Old Track Road; Pinch Road; Pond Road; and Post Office Road.

44

# Total number of Polling Divisions in District: 47 Total Number of Registered Electors in District: 11,246 Poll Boundary Descriptions Registered Electors in District: 11,246 WHITEWAY: The Town of Whiteway including Burgess Lane; George's Hill; Harnum's Hill; Harnum's Lane; Harnum's Place; Long Pond Road; Main Highway (Also known as Route 80 and Main Road, including Shag Rock Manor Personal Care Home, 50 Main Highway); Max's Lane; Old Highway; Old Track Road; Pitchers Pond; Pump House Road; Rowe's Road; The Drong; Welsh's Lane; and Wharf Road. 45 CARBONEAR: Earle's Lane (Pte. Josiah Squibb Memorial Pavilion, 3 - 6 Earles Lane, 1 North). 46 CARBONEAR: Earle's Lane (Pte. Josiah Squibb Memorial Pavilion, 3 - 6 Earles Lane, 2 North).

	ELECTORAL DISTRICT OF CARBONEAR - TRINITY - BAY DE VERDE: OFFICIAL RESULTS										
No.	Poll	Eligible	Voters		Ballots Counted						
		Revised 2021 List	Number of Swear Ins at the Polls	BUTT, Frank PC	COLE, Edward Thomas N-A	CROCKER, Steve LIB	SMITH, Matt NDP	Rejected Ballots	Total Ballots		
1	Advance Poll	11,142	74	247	1	649	35	3	935		
2	Special Ballots	11,246	-	1,349	13	3,243	226	31	4,862		
				1,596	14	3,892	261	34	5,797		

### **ELECTORAL DISTRICT OF CARBONEAR - TRINITY - BAY DE VERDE VOTER TURNOUT RESULTS**

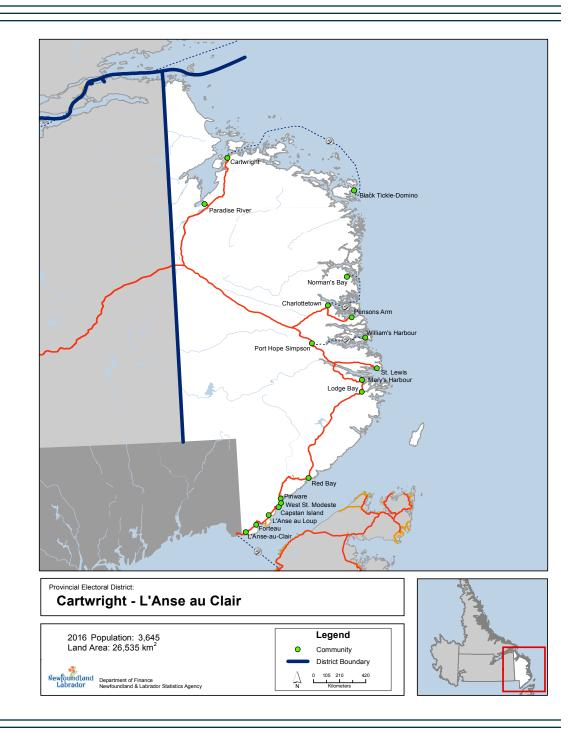
No.	Polling Division	No. of Electors	Advance Polls	Special Ballot Round One	Special Ballot Round Two	Total Voted	Turnout (%)
01	Carbonear - Trinity - Bay De Verde	324	19	7	136	162	50.00%
02	Carbonear - Trinity - Bay De Verde	85	0	7	45	52	61.18%
03	Carbonear - Trinity - Bay De Verde	138	6	3	50	59	42.75%
04	Carbonear - Trinity - Bay De Verde	293	27	17	110	154	52.56%
05	Carbonear - Trinity - Bay De Verde	228	24	12	90	126	55.26%
06	Carbonear - Trinity - Bay De Verde	291	15	24	107	146	50.17%
07	Carbonear - Trinity - Bay De Verde	188	4	16	55	75	39.89%
08	Carbonear - Trinity - Bay De Verde	199	6	39	59	104	52.26%
09	Carbonear - Trinity - Bay De Verde	111	2	8	45	55	49.55%
10	Carbonear - Trinity - Bay De Verde	131	5	3	41	49	37.40%
11	Carbonear - Trinity - Bay De Verde	289	7	25	113	145	50.17%
12	Carbonear - Trinity - Bay De Verde	227	7	26	83	116	51.10%
13	Carbonear - Trinity - Bay De Verde	153	5	11	54	70	45.75%
14	Carbonear - Trinity - Bay De Verde	298	10	19	102	131	43.96%
15	Carbonear - Trinity - Bay De Verde	289	9	14	152	175	60.55%
16	Carbonear - Trinity - Bay De Verde	316	37	33	102	172	54.43%
17	Carbonear - Trinity - Bay De Verde	250	41	26	50	117	46.80%
18	Carbonear - Trinity - Bay De Verde	197	19	21	51	91	46.19%
19	Carbonear - Trinity - Bay De Verde	286	25	40	76	141	49.30%
20	Carbonear - Trinity - Bay De Verde	491	40	62	156	258	52.55%
21	Carbonear - Trinity - Bay De Verde	374	47	46	105	198	52.94%
22	Carbonear - Trinity - Bay De Verde	362	42	76	102	220	60.77%
23	Carbonear - Trinity - Bay De Verde	290	49	47	71	167	57.59%
24	Carbonear - Trinity - Bay De Verde	248	30	36	61	127	51.21%
25	Carbonear - Trinity - Bay De Verde	228	42	29	74	145	63.60%
26	Carbonear - Trinity - Bay De Verde	231	39	28	60	127	54.98%

### **ELECTORAL DISTRICT OF CARBONEAR - TRINITY - BAY DE VERDE VOTER TURNOUT RESULTS**

No.	Polling Division	No. of Electors	Advance Polls	Special Ballot Round One	Special Ballot Round Two	Total Voted	Turnout (%)
27	Carbonear - Trinity - Bay De Verde	192	38	29	43	110	57.29%
28	Carbonear - Trinity - Bay De Verde	233	25	16	57	98	42.06%
29	Carbonear - Trinity - Bay De Verde	260	29	27	76	132	50.77%
30	Carbonear - Trinity - Bay De Verde	238	25	26	78	129	54.20%
31	Carbonear - Trinity - Bay De Verde	190	4	14	88	106	55.79%
32	Carbonear - Trinity - Bay De Verde	365	28	17	86	131	35.89%
33	Carbonear - Trinity - Bay De Verde	341	32	18	123	173	50.73%
34	Carbonear - Trinity - Bay De Verde	319	45	15	83	143	44.83%
35	Carbonear - Trinity - Bay De Verde	192	9	19	109	137	71.35%
36	Carbonear - Trinity - Bay De Verde	424	34	40	220	294	69.34%
37	Carbonear - Trinity - Bay De Verde	172	38	9	45	92	53.49%
38	Carbonear - Trinity - Bay De Verde	327	14	27	146	187	57.19%
39	Carbonear - Trinity - Bay De Verde	162	4	9	55	68	41.98%
40	Carbonear - Trinity - Bay De Verde	217	1	11	111	123	56.68%
41	Carbonear - Trinity - Bay De Verde	184	2	35	80	117	63.59%
42	Carbonear - Trinity - Bay De Verde	357	22	21	141	184	51.54%
43	Carbonear - Trinity - Bay De Verde	294	10	20	120	150	51.02%
44	Carbonear - Trinity - Bay De Verde	238	10	27	110	147	61.76%
45	Carbonear - Trinity - Bay De Verde	314	12	36	104	152	48.41%
46	Carbonear - Trinity - Bay De Verde	89	0	0	44	44	49.44%
47	Carbonear - Trinity - Bay De Verde	60	0	0	29	29	48.33%

POLLING DIVISION
RECAPITULATION OF VOTES
FOR THE ELECTORAL DISTRICT OF
CARTWRIGHT - L'ANSE AU CLAIR

February 13, 2021 Provincial General Election



# **ELECTORAL DISTRICT OF CARTWRIGHT - L'ANSE AU CLAIR: SUMMARY OF POLLING DIVISIONS**

Total number of Polling Divisions in District: 18

	Total Number of Registered Electors in District: 2,914	
Poll	Boundary Descriptions	Registered Electors
1	BLACK TICKLE and DOMINO: The community of Black Tickle including Main Street. The community of Domino.	118
2	CARTWRIGHT: The town of Cartwright including Airstrip Road; Back Road; Base Road; Blackhead Hill; Burdett's Brook; Clark's Lane; Dyson's Lane; Flagstaff Lane; Lethbridge Lane; Low Road; M.O.T. Road; Main Road; Paradise Extension; Pittman's Lane; Point Road; and Willow Lane.	338
3	PARADISE RIVER: The community of Paradise River.	8
4	PINSENT'S ARM: The community of Pinsent's Arm.	50
5	NORMAN'S BAY: The community of Norman's Bay.	27
6	CHARLOTTETOWN, Labrador: The Town of Charlottetown including Airport Boulevard; Cadwells Lane; Campbells Lane; Forest Access Road; Harbourview Drive; Hillside Drive; Hilltop Lane; Main Street; Marine Drive; Oceanview Lane; Pond Road; Route 512; School House Lane; and Turnbull's Lane.	248
7	PORT HOPE SIMPSON: The town of Port Hope Simpson including Airport Road; Alexis Drive; Bayview Road; Bowater Avenue; Country Road; D. C. Young Boulevard; Marine Drive; Millcove Road; Monument Lane; Notley's Drive; Penny's Lane; Pioneer Street; Potter's Lane; Ranger Drive; Riverview Road; Route 510 (Commercial area); Seashore Lane; Wing Road; and Woodland Heights.	338
8	ST. LEWIS: The Town of St. Lewis including Airport Hill Road; Fishermans Point Road; Frankies Cove Road; Harbour View Road; Hill View Road; Loaders Point Road; Main Road; Shoal Point Road; and Tower Road.	150
9	MARY'S HARBOUR: The Town of Mary's Harbour including Airstrip Road; Barney's Pond Road; Bearview Road; Church Road; Cumby's Road; Gin Cove Hill; Hillview Road; Hillview Road Extension; Hydro Road; Lodge Bay Road; Main Street (Including Harbourview Manor, 187 Main Street); Michael's Point Road; Michael's Point Road Extension; Pigeon Pond Hill; and Riverview Subdivision.	275
10	LODGE BAY: The community of Lodge Bay including Ranger Valley Drive.	62
11	RED BAY: The Town of Red Bay including Basin Drive; Brook Lane; Church Lane; Co-op Lane; East Harbour Drive; Look Out Lane; Main Highway (Also known as Highway 510); Northern Brook Road; Organ's Island; Saddle Island; School House Lane; Tracey; and West Harbour Drive.	150
12	PINWARE: The Town of Pinware including Main Street (Also known as Highway 510).	86
13	WEST ST. MODESTE: The Town of West St. Modeste including Bolger's Lane; Fowler's Road; Jacob's Drive; Main Highway (Also known as Highway 510); Marine Drive; McDonald Drive; McDonald's Island; O'Dell's Lane; and Rink Road.	100
14	CAPSTAN ISLAND: The community of Capstan Island including Highway 510.	33

#### **ELECTORAL DISTRICT OF CARTWRIGHT - L'ANSE AU CLAIR: SUMMARY OF POLLING DIVISIONS** Total number of Polling Divisions in District: 18 Total Number of Registered Electors in District: 2,914 **Boundary Descriptions** Registered Electors L'ANSE AU LOUP: Battery Lane; Belbin's Road; Branch Road; Brook Road; Hillside Drive; Main Highway (Also known as Highway 510); O'Brien's 267 15 Crescent; O'Brien's Road; River Road; and School Road. L'ANSE AMOUR/L'ANSE AU LOUP: The community of L'anse Amour. Lanse au loup: Barney's Road; Country Road; Earle's Road; Evergreen Avenue; Hall 200 Road; Harbour Drive; Ocean Drive; and Waterfront Road. FORTEAU/ENGLISH POINT: The Town of Forteau including Boat's Cove Brook Street; Buckle's Point Road; English Point Road; First Pond Road; Harbour Drive; Howell Avenue; Main Street (Including Labrador Straits Senior Housing Inc., 34 Main Street); Misery Hill Road; Philip's Drive; Pine Avenue; 315 17 River Road; Robinson Lane; Sesame Street (Including Labrador South Health Care Centre, 5 Sesame Street); Willow Avenue. The community of English Point including Back Cove Place; Birch Avenue; Spruce Avenue; and Water Street. L'ANSE AU CLAIR: The Town of L'Anse au Clair including Bayview Crescent; Church Street; Country Road; Hillside Drive; Lodge Road; Main Highway; 149 18 Oceanview Drive; Oceanview Drive Extension; Pleasant Street; and Western Brook Road.

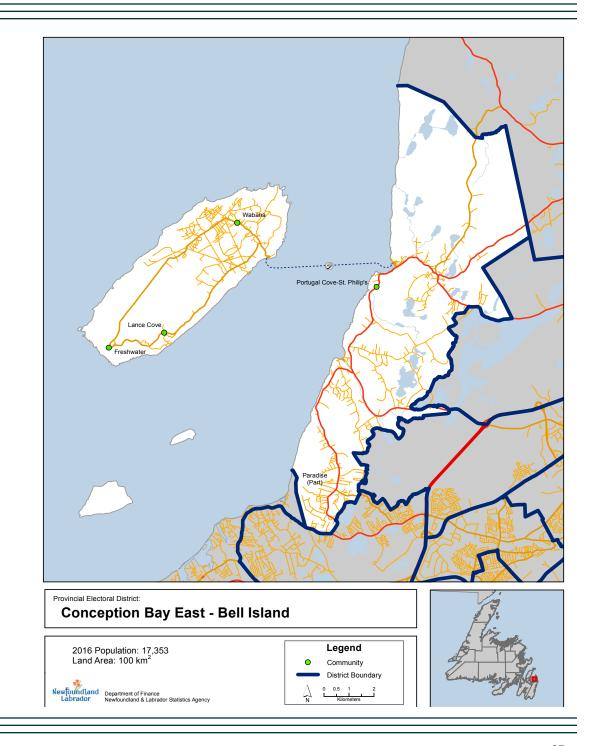
	ELECTORAL DISTRICT OF CARTWRIGHT - L'ANSE AU CLAIR: OFFICIAL RESULTS									
No.	Poll	Eligible Voters Ballots Counted								
		Revised 2021 List	Number of Swear Ins at the Polls	DEMPSTER, LISA LIB	NOLAN, Joshua PC	Rejected Ballots	Total Ballots			
1	Advance Poll	2,912	7	132	14	1	147			
2	Special Ballots	2,914	-	841	35	5	881			
				973	49	6	1,028			

### **ELECTORAL DISTRICT OF CARTWRIGHT - L'ANSE AU CLAIR VOTER TURNOUT RESULTS**

No.	Polling Division	No. of Electors	Advance Polls	Special Ballot Round One	Special Ballot Round Two	Total Voted	Turnout (%)
01	Cartwright - L'Anse au Clair	0	0	0	36	36	29.75%
02	Cartwright - L'Anse au Clair	54	54	6	91	151	43.39%
03	Cartwright - L'Anse au Clair	0	0	0	3	3	33.33%
04	Cartwright - L'Anse au Clair	0	0	0	27	27	54.00%
05	Cartwright - L'Anse au Clair	0	0	0	9	9	34.62%
06	Cartwright - L'Anse au Clair	0	0	8	114	122	49.00%
07	Cartwright - L'Anse au Clair	0	0	28	49	77	23.05%
08	Cartwright - L'Anse au Clair	0	0	1	51	52	34.44%
09	Cartwright - L'Anse au Clair	30	30	21	103	154	54.23%
10	Cartwright - L'Anse au Clair	0	0	1	14	15	25.86%
11	Cartwright - L'Anse au Clair	2	2	2	44	48	31.58%
12	Cartwright - L'Anse au Clair	2	2	2	25	29	33.33%
13	Cartwright - L'Anse au Clair	1	1	4	32	37	37.00%
14	Cartwright - L'Anse au Clair	0	0	4	16	20	60.61%
15	Cartwright - L'Anse au Clair	31	31	16	41	88	32.47%
16	Cartwright - L'Anse au Clair	13	13	12	42	67	33.17%
17	Cartwright - L'Anse au Clair	12	12	22	112	146	44.92%
18	Cartwright - L'Anse au Clair	4	4	2	66	72	47.68%

POLLING DIVISION
RECAPITULATION OF VOTES
FOR THE ELECTORAL DISTRICT OF
CONCEPTION BAY EAST - BELL ISLAND

February 13, 2021 Provincial General Election



# **ELECTORAL DISTRICT OF CONCEPTION BAY EAST - BELL ISLAND: SUMMARY OF POLLING DIVISIONS**

Total number of Polling Divisions in District: 40

#### Total Number of Registered Electors in District: 11,569

	lotal Number of Registered Electors in District: 11,569	
Poll	Boundary Descriptions	Registered Electors
1	PORTUGAL COVE-ST. PHILIP'S: Bauline Line Extension (That portion of the Bauline Line Extension within the municipal boundaries of Portugal Cove - St. Phillips); and Gladneys Lane.	283
2	PORTUGAL COVE-ST. PHILIP'S: Chesley-Van Heights; Copper Head Road; Hibbs Place; Jera Street; Portugal Cove Road (Even numbers 1634 to 1924, odd numbers 1581 to 1863); and Woodland Drive.	354
3	PORTUGAL COVE-ST. PHILIP'S: Bayview Heights; Beachy Cove Road; Hanlons Road; Longmarsh Road; R.C. Church Drive; and West Point Road.	207
4	PORTUGAL COVE - ST. PHILIP'S: Anglican Cemetery Road; Anglican Cemetery Road Extension; Anglican Church Road; Boulder Lane; Bridgets Road; Days Road; Hardings Hill; Loop Drive; Mallborough Place; Mitchells Road; North Point Road; Roses Lane; Somertons Lane; and Wharf Road.	237
5	PORTUGAL COVE-ST. PHILIP'S: Blast Hole Pond Road; Bocker Drive; Brookside Place; Churchills Road; Farm Road; Georges Road; Husseys Road; Jordan Place; Legion Road; and Nice Lane.	223
6	PORTUGAL COVE-ST. PHILIP'S: Beaver Creek Road; Gail's View Drive; Indian Meal Line (Odd numbers 599 to 1125, even numbers 598 to 1122); Olympic Drive; Pratt Place; Princeton Place; Rustys Loop; and Voiseys Brook Road.	358
7	PORTUGAL COVE-ST. PHILIP'S: Allens Lane; Hilltop Lane; Hynes Road; Luffmans Hill; Mercers Road; Old Cart Road; Pine Bud Place; Princes Mountain Drive; and Western Gully Road.	272
8	PORTUGAL COVE-ST. PHILIP'S: Emberleys Road; Fennellys Road; Franklyn Place; Hammond Estates; Mallards Lane; Nearys Pond Road; Red Maple Place; Round Pond Road; and Western Heights.	257
9	PORTUGAL COVE-ST. PHILIP'S: Drukens Lane; Golden Dawn Drive; Kensington Lane; Knights Rest; Lark Place; Meadow Heights; Murphys Lane; Portugal Cove Road (Even numbers 1158 to 1632, odd numbers 1377 to 1579); Power's Road; and Puffin Place.	222
10	PORTUGAL COVE-ST. PHILIP'S: Ayres Lane; Blagdon Hill; Blagdon Street; Bugden Drive; Conattie Place; Drover Heights; Ethridge Road; Hussey Place; Joyce Crescent; Keeley Lane; Lees Place; Marie Place; Millers Road; Newbury Street; Stockton Place; Tautons Street; and Windsor Heights.	302
11	PORTUGAL COVE-ST. PHILIP'S: Bennetts Road (Even numbers); Crystal Lane; Hughs Pond Road; Kittiwake Place; Old Broad Cove Road (Odd numbers 83 to 489, that section of Old Broad Cove Road from the intersection with the St. John's city limits to the intersection with Bennetts Road); Olivers Pond Place; Olivers Pond Road; Peckhams Road; Peggy Deane Street; Prince George Drive; Smiths Road; and Sparta Place	295
12	PORTUGAL COVE-ST. PHILIP'S: Balda Place; Bickerstaffe Road; Carrigan Place; Chrisara Place; Johnathan Heights; Knapps Road; Lois Lane; Maggies Place; Old Broad Cove Road (Even numbers 114 to 610); Phils Hill Road; Witch Hazel Drive; and Witch Hazel Road.	296

# **ELECTORAL DISTRICT OF CONCEPTION BAY EAST - BELL ISLAND: SUMMARY OF POLLING DIVISIONS**

Total number of Polling Divisions in District: 40

Total Number	of Registered	Electors in D	istrict: 11,569

	Total Number of Registered Electors in District: 11,569						
Poll	Boundary Descriptions	Registered Electors					
13	PORTUGAL COVE-ST. PHILIP'S: Belbins Road; Blue Sky Drive; Carson's Road; Coadys Road; Goat Cove Lane; Lamswood Lane; Ocean's Edge; Patricia Drive; Pendergast Road; Sammy Butlers Road; Solomons Drung; Spurrells Road; St. Thomas Line (Odd and even numbers 763 to 950, both sides from Paradise/Portugal Cove-St. Philip's boundary to Thorburn Road); Thorburn Road (Even and odd numbers 1512 to 1604); Thorpes Road; Tuckers Hill Road; and Wards Lane.	385					
14	PORTUGAL COVE-ST. PHILIP'S: Bradburys Road; Cayman Drive; Dawn Allen Road; Matthew Place; Merrywood Estates; and Tolt Road (Odd and even numbers 81 to 405).	292					
15	PORTUGAL COVE-ST. PHILIP'S: Islands View Crescent; Old Broad Cove Road (Odd numbers 491 to 781, even numbers 612 to 780); Salty Place; Skinners Road; Tolt Road (Odd and even numbers 1 to 80); Tuckford Road; and Wild Strawberry Fields.	287					
16	PORTUGAL COVE-ST. PHILIP'S: Bennetts Road (Odd numbers only); Healeys Pond Crescent; Hogans Pond Road; Hogans Pond Road Extension; Kings Hill Road; Moses Place; Parrott Place; Rainbow Gully Road; Rons Road; Sharpes Road; Skippers Crescent; and Thorburn Road (Even numbers 826 to 1130, odd numbers 833 To 1119).	249					
17	PORTUGAL COVE-ST.PHILIP'S: Abbotts Road; Fitzgerald Place; Jacob's Landing; Johns Road; Midnight Cove; School Road; Summer Cove; Sunset Way; and Thorburn Road (Even and odd numbers 1132 to 1510); .	279					
18	PORTUGAL COVE-ST. PHILIP'S: Bemisters Road; Brentwood Avenue; Brook View Place; Canon Smith Crescent; Cross Link Road; Dans Road; Dogberry Hill Road (Even numbers 364 to 476, odd numbers 369 to 467); Eileen Place; Jendarmie Place; Jenny Lynn Drive; Kiddie Lane; Kimberley Gill Place; Little Powers Pond Road; Megan Ridge Drive; Netherwood Street; Oak Crescent; Oak Terrace; Olivia Place; Rebecca's Road; River Front Drive; Summerwood Place; Ursula Crescent; White Ash Drive; Willow Bend Close; and Woodhaven Road.	328					
19	PORTUGAL COVE-ST. PHILIP'S: Bluebell Bend; Country Garden Road; Dogberry Hill Road (Even numbers 114 to 362, odd numbers 115 to 367); Garden Hill; Honeysuckle Hill; Markham Drive; Paperburg Place; Plumtree Place; Rosemary Rise; and Trousa Street.	371					
20	PORTUGAL COVE-ST. PHILIP'S: Alfreds Drung; Dogberry Hill Road (Even numbers 2 to 112, odd numbers 1 to 113, including Murphy's Shady Rest Lodge, 89 Dogberry Hill Road); Dogberry Hill Road Extension; Emylia Place; Jones Place; Larkspur Lane; Marian Place; Mays Lane; and Winsorian Place.	293					
21	PARADISE: Atlantica Drive; Carol Crescent; Chloe Place; Deborah Lynn Heights; Jonathon Drive; Lawlor's Road; Legend Drive; Moonlight Drive; Niagara Place; O'Brien's Way; and Stapleton's Road.	288					
22	PARADISE: Bayview Heights; Beatrix Place; Father Lacey Place; Laurie Road; Neary Road; Springbrook Avenue; Squires Road; St. Thomas Line (Odd numbers 397 to 753, from Beatrix Place to Country Garden Road, even numbers 438 to 758, from Neary Road to Country Garden Road); Tickleview Place; and Whelan's Cresent.	363					
23	PARADISE: Beaugart Avenue; Decatur Place; Fairlane Street; Hayes Avenue; Howard Avenue; Ivydale Place; Kemble Avenue; Little John Avenue; Morgan Avenue; Pheonix Drive; Picco Drive; Reardon Avenue; Seascape Drive; Tottenham Place; and Williamston Close.	421					
24	PARADISE: Camrose Drive (All odd numbers, even numbers 14 and higher); Clarke's Hillview; Country Road; Miller's Path; and Southview Drive.	199					

#### **ELECTORAL DISTRICT OF CONCEPTION BAY EAST - BELL ISLAND: SUMMARY OF POLLING DIVISIONS** Total number of Polling Divisions in District: 40 Total Number of Registered Electors in District: 11,569 **Boundary Descriptions** Registered Electors PARADISE: Archibald Drive (Even numbers 2 to 30); Brisbane Court; Dalebury Place; Lanark Drive (Odd numbers 57 to 177); Paradise Road (Even 274 numbers 240 to 376, odd numbers 259 to 369, from Archibald Drive to St. Thomas Line); Rembrant Boulevard; Starlight Drive; and Tutor Avenue. PARADISE: Ashlen Crescent; Dakota Place; Madison Place; Plateau Park; Pretty Place; Stephen's Road; Stonewall Drive; and Tyrell Drive. 347 26 PARADISE: Bridgeport Avenue; Mayfair Avenue; Raymond's Lane; St. Thomas Line (Even numbers 138 to 436, east side from Crimson Street to Neary 27 339 Road, odd numbers 115 to 395, west side from Crimson Street to Beatrix Place); and Westport Drive. PARADISE: Brandywind Place; Byrne's Road; Cameo Drive; Dellemere Place; Hickey's Road; Holland Place; Quilty's Road; and Rob's Road. 286 28 PARADISE: Camelot Crescent; Ellsworth Street; Fairmont Place; Flannery Street; Magee Drive; Meadow Road; Mercury Street; Monaco Drive; 338 Mullingar Drive; and Vambury Street. PARADISE: Brittany Drive; Callie's Lane; Hayfield Place; Ladywell Place; Liberty Lane; Newdale Road; Ridgewood Drive; Rosewell Place; Sedgewick 30 394 Street; Summit Drive; and Washington Place. PARADISE: Acharya Drive; Challenger Crescent; Copper Canyon Close; Keystone Avenue; Lanark Drive (Odd numbers 1 to 55); Mountaineer Drive; Quantum Drive; Regal Place; Sandpiper Place; and St. Thomas Line (Even numbers 56 to 136, from the intersection of St. Thomas Line and Lanark 310 Drive, to the intersection of St. Thomas Line and Crimson Street). PARADISE: Appleton Place; Crimson Street; Desray Crescent; Pinehill Place; Richards Lane; St. Thomas Line (Odd numbers 1 to 107, west side from Topsail Road to Crimson Street); Sullivan's Road; Topsail Road (Even numbers 1850 to 1970, the north side of Topsail Road from the intersection of 265 Topsail Road and St. Thomas Line, to slightly west of intersection of Topsail Road and Newdale Road); Twin Brooks Drive; and Windmill Road. WABANA: Bridal Avenue; Court House Hill; Craig Avenue; Davidson Avenue; Downing Street; Gosine's Road; Hedd's Lane; Kavanagh's Lane (Odd and even numbers 1 to 24, east of Wabana boundary); Lahey's Lane; Lance Cove Road (Odd and even numbers 1 to 45); Memorial Street (Odd and even 252 numbers 91 to 137); Mercer Street; Nish Jackman Drive; Old Pier Road; Pitts' Lane; Renown Street; Shea's Lane; Sixth Street; Tennis Court Road; and Wood's Avenue. LANCE COVE, BICKFORDVILLE and PARSONSVILLE: The community of Lance Cove including Beach Road; Brother Lane's Road; Brown's Lane; Clemens Hill; Cummings Hill; Cummings Road; Fitzpatrick's Lane; Hiscock's Hill; Kavanagh's Lane (West of Wabana boundary); Kennedy's Hill; Kent's Road; Lahey's Road; Lance Cove Road (Even and odd numbers 46 and greater); O'Neill's Hill Road; Pitts' Hill; Reese Hill Road; Stoyles Lane; Walsh's Lane; and 225 Walsh's Road. The community of Bickfordville including Bickford's Road; and Lance Cove Road. The community of Parsonsville including Belle Road; Lil Fitzpatrick's Road; Middleton Avenue; Miller's Road; Parson's Road; and River Path Road. WABANA: Airport Road; Brian House Way; Butlerville Road; Byrne Street; Conway Street; Crane's Lane; Dobbin's Road; Farrell Street; Foley's Road; Ford Street; French Lane; Galway Street; Gouthro Street; Hunt's Street; Hunsey's Street; Jenkin's Road; Matthew's Road; McCarthy Street; 35 285 McDonald Road; Middleton Avenue (Even numbers 2 to 226, odd numbers 1 to 207); Noseworthy's Hill; Pasture Road; Reid's Road; Scotia Road;

Vokey's Road; West Mines Road; West Track Road; Whalen Street; and Young Street.

#### **ELECTORAL DISTRICT OF CONCEPTION BAY EAST - BELL ISLAND: SUMMARY OF POLLING DIVISIONS** Total number of Polling Divisions in District: 40 Total Number of Registered Electors in District: 11,569 **Boundary Descriptions** Registered Electors WABANA: Bown Street; Fifth Street; Fourth Street; Grammar Street; McDougal Street; Petrie's Hill; Rideout's Road; Ten Commandments Range; Third 254 36 Street: and Wall Street. WABANA: Backview Street; Basha's Lane; Cabot Street; Carter's Avenue; Exile Street; Farm Road; Fleming Street; Gear's Lane; Greenview Street; Hibb's Road; Joy's Lane; Knights of Columbus Drive; Martin's Road; No. 2 Road (Including Dr. Walter Templeman Health Centre and Pond's Manor, 36 316 No. 2 Road); No. 2 Back Road; No. 2 Cove Road; No. 6 Range; No. 6 Road; No. 6 Range Extension; Theatre Avenue; Tremblett's Road; Two Cove Road; Valley Loop; Valley Crescent; Valley Road; Valley Hill Road; and Wiseman's Lane. WABANA: Barnes Road; Butler's Lane; Churchill's Lane; Coomb's Lane; Delahunty's Lane; East No. 1 Loop; East No. 1 Road; Gilbert Street; Gull Island Road; Guy Street; Incinerator Road; Jackman's Lane; Kavanagh's Road; Kitchen's Lane; Lighthouse Road; McGrath's Road; Normore Crescent; 212 Noseworthy's Lane; Perry's Lane; and Quigley's Line. WABANA: Armoury Road; Blackmore Road; Cahill's Lane; Carbage's Loop; Church Street; Colbourne Street; East End Road; Fitzgerald's Lane; Green-223 wood Avenue; King's Avenue; Main Street; Newman's Lane; Post Office Road; Skane's Lane; Snow's Lane; St. Pat's Lane; and Tucker Street. WABANA: Beach Hill; Beach Lane (Odd and even numbers 11 and higher); Bennett Street; Bowdring's Road; Cemetery Hill; Cemetery Lane; Compressor Hill; Dosco Hill; Dwyer's Lane; Hearn's Road; Long Harry Road; Memorial Street (Odd and even numbers 2 to 89); Murphy's Hill; Murphy's | 188 Lane; Railroad Street; Searle's Lane; Steve Neary Boulevard; The Beach (Odd and even numbers 1 to 10); and Warford's Lane.

	ELECTORAL DISTRICT OF CONCEPTION BAY EAST - BELL ISLAND: OFFICIAL RESULTS									
No.	Poll	Eligible Voters		Ballots Counted						
		Revised 2021 List	Number of Swear Ins at the Polls	BRAZIL, David PC	HAMMOND, Lynn LIB	WILL, Gavin NDP	Rejected Ballots	Total Ballots		
1	Advance Poll	11,454	91	724	452	125	4	1,305		
2	Special Ballots	11,569	-	2,491	1,441	489	72	4,493		
				3,215	1,893	614	76	5,798		

#### **ELECTORAL DISTRICT OF CONCEPTION BAY EAST - BELL ISLAND VOTER TURNOUT RESULTS**

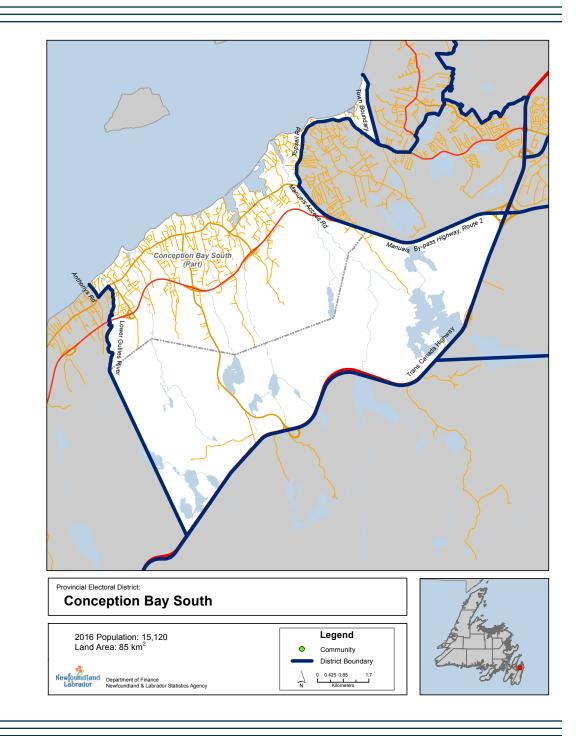
No.	Polling Division	No. of Electors	Advance Polls	Special Ballot Round One	Special Ballot Round Two	Total Voted	Turnout (%)
01	Conception Bay East - Bell Island	288	13	38	93	144	50.00%
02	Conception Bay East - Bell Island	365	22	45	121	188	51.51%
03	Conception Bay East - Bell Island	211	27	35	47	109	51.66%
04	Conception Bay East - Bell Island	250	15	15	70	100	40.00%
05	Conception Bay East - Bell Island	241	10	33	73	116	48.13%
06	Conception Bay East - Bell Island	375	17	49	128	194	51.73%
07	Conception Bay East - Bell Island	285	8	36	83	127	44.56%
08	Conception Bay East - Bell Island	273	13	28	93	134	49.08%
09	Conception Bay East - Bell Island	252	10	11	74	95	37.70%
10	Conception Bay East - Bell Island	318	32	20	107	159	50.00%
11	Conception Bay East - Bell Island	326	37	69	98	204	62.58%
12	Conception Bay East - Bell Island	314	33	41	84	158	50.32%
13	Conception Bay East - Bell Island	408	59	40	128	227	55.64%
14	Conception Bay East - Bell Island	310	44	45	103	192	61.94%
15	Conception Bay East - Bell Island	296	49	30	88	167	56.42%
16	Conception Bay East - Bell Island	255	35	25	69	129	50.59%
17	Conception Bay East - Bell Island	307	38	29	88	155	50.49%
18	Conception Bay East - Bell Island	347	50	71	96	217	62.54%
19	Conception Bay East - Bell Island	406	45	55	141	241	59.36%
20	Conception Bay East - Bell Island	325	42	48	125	215	66.15%
21	Conception Bay East - Bell Island	321	34	43	101	178	55.45%
22	Conception Bay East - Bell Island	372	42	31	72	145	38.98%
23	Conception Bay East - Bell Island	490	47	49	171	267	54.49%
24	Conception Bay East - Bell Island	202	16	23	68	107	52.97%
25	Conception Bay East - Bell Island	284	20	21	66	107	37.68%
26	Conception Bay East - Bell Island	355	34	31	112	177	49.86%

### **ELECTORAL DISTRICT OF CONCEPTION BAY EAST - BELL ISLAND VOTER TURNOUT RESULTS**

No.	Polling Division	No. of Electors	Advance Polls	Special Ballot Round One	Special Ballot Round Two	Total Voted	Turnout (%)
27	Conception Bay East - Bell Island	380	30	38	116	184	48.42%
28	Conception Bay East - Bell Island	301	8	32	79	119	39.53%
29	Conception Bay East - Bell Island	406	23	53	153	229	56.40%
30	Conception Bay East - Bell Island	423	32	61	166	259	61.23%
31	Conception Bay East - Bell Island	381	16	50	156	222	58.27%
32	Conception Bay East - Bell Island	272	13	44	55	112	41.18%
33	Conception Bay East - Bell Island	249	44	9	72	125	50.20%
34	Conception Bay East - Bell Island	229	42	13	31	86	37.55%
35	Conception Bay East - Bell Island	285	55	5	53	113	39.65%
36	Conception Bay East - Bell Island	257	47	5	36	88	34.24%
37	Conception Bay East - Bell Island	319	54	3	50	107	33.54%
38	Conception Bay East - Bell Island	218	47	4	59	110	50.46%
39	Conception Bay East - Bell Island	219	46	12	30	88	40.18%
40	Conception Bay East - Bell Island	193	51	5	39	95	49.22%

POLLING DIVISION
RECAPITULATION OF VOTES
FOR THE ELECTORAL DISTRICT OF
CONCEPTION BAY SOUTH

February 13, 2021 Provincial General Election



#### **ELECTORAL DISTRICT OF CONCEPTION BAY SOUTH: SUMMARY OF POLLING DIVISIONS** Total number of Polling Divisions in District: 33 Total Number of Registered Electors in District: 9,738 **Boundary Descriptions** Registered Electors CONCEPTION BAY SOUTH: Carters Lane; Goodland Road (formerly Treatment Plant Road); Lions Crescent; Murphys Lane; Old Topsail Hill; Red Sky Estates; Topsail Road (even numbers 2142 to 2500 from the intersection of Topsail Road and Old Topsail Hill to the intersection of Topsail Road and 204 Lions Crescent); Topsail Beach Road; and Wharf Lane. CONCEPTION BAY SOUTH: Chaytors Place; Chaytors Road; Hiscocks Lane; Ivimey Place; Manuels Access Road (even number 10, on the west side of Manuels Access Road approximately .25 kilometres south east of the intersection of Topsail Road and Manuels Access Road); McKenzie Place; Mer-279 cers Road; Rosegate Place; Topsail Road (even numbers 2512 to 2750 from the intersection of Topsail Road and Lions Crescent to the intersection of Topsail Road and the Manuels Access Road); Topsail Shores (Located between 2522 and 2524 Topsail Road); and Woody Lane. CONCEPTION BAY SOUTH: Blueview Avenue; Browns Lane; Bubble Pond Place; Chamberlains Road; Dove Place; Frontview Avenue; Gardner Drive; 389 Hazel Place; Laurel Road; Meagher Place; River Run; Tippett Place; Wintergreen Road; and Worsley Drive. CONCEPTION BAY SOUTH and ST. JOHN'S: Conception Bay South: Atkins Road; Barley Road; Cherry Lane (including M and J Personal Care Home, 91 Cherry Lane); Delta Place; Easons Road; Flats Road; Fords Way; Henrys Place; Herder Place; Hops Street; Island View Lane; Junco Place; Kinglet Way; 355 Malibu Place; Marthas Place; Smiths Place; and Windy Cove Lane. St. John's: Fowlers Road (that section of Fowlers Road south of the CBS Bypass included within the St. John's municipal boundary); Paddys Pond Place; and Paddys Pond Road. CONCEPTION BAY SOUTH: Conception Bay Highway (odd numbers 1 to 119); Dawsons Run; Goldrock Run; Goldust Place; Invermore Place; Karat 398 Close; Tobins Place; Tobins Road; Townsview Place; Troy Place; and Zircon place. CONCEPTION BAY SOUTH: Bentley Place; Branch Place; Cherrington Place; Chute Place; Coffee Creek Place; Conception Bay Highway (odd numbers 127 to 337); Elliotts Place; Free Mason Square; Hickory Place; Jumass Place; Madar Place; Palladium Place; Ploughman Place; Pocket Road; Pomeroy 357 Place; Raven Place; Steep Nap Road; Sylvia Place; Talcville Road; and Yorkshire Road. CONCEPTION BAY SOUTH: Bairds Lane; Bishops Road; Commodore Place; Conception Bay Highway (even numbers 2 to 212); Doris Place; Greenslades Place; Greenslades Road; Jetta Place; Johnson Place; Levis Place; Matthews Place; Noseworthys Lane; Red Fern Lane; Searles Place; Stanleys Place; 291 Stanleys Road; Villa Nova Road; and Wareham Estates. CONCEPTION BAY SOUTH: Alpine Place; Camp Emmanuel Place; Cemetery Lane; Dicks Lane; Dicks Place; Haddons Place; Pottles Lane; Readers Hill 269 Crescent; Readers Hill Road; and Simpsons Place. CONCEPTION BAY SOUTH: Anchorage Road (including Allisons Manor, 332 Ancorage Road); Cassandra Place; Cross Meadow; Lockes Road; Michaelan-307 gelo Place; and Watton Place. CONCEPTION BAY SOUTH: Braeside Lane; Braeside Place; Conception Bay Highway (odd numbers 339 to 419 including Heritage Retirement Complex, 353 Conception Bay Highway); Country Path Road; Minerals Crescent; Mountain View Road (previously known as Minerals Road); Nova Place; Park 404 Place; Pine Marsh Road; Remembrance Square; Rideouts Road; Shamrock Place; Stoney Lane; Stoney Hill Park; and Timberfold Place.

# ELECTORAL DISTRICT OF CONCEPTION BAY SOUTH: SUMMARY OF POLLING DIVISIONS

Total Number of Registered Electors in District: 9,738							
Poll	Boundary Descriptions	Registered Electors					
11	CONCEPTION BAY SOUTH: Belway Place; Church Road; Conception Bay Highway (even numbers 218 to 514); Conways Brook Road; Harolds Place; Jones Lane; Maywood Place; Oakes Lane; Pattys Arm Road; and Perrins Road (including Cannings Personal Care Home, 41-43 Perrins Road); Terminal Road; and Wheatfield Place.	278					
12	CONCEPTION BAY SOUTH: Christopher Drive; Conception Bay Highway (odd numbers 465 to 519); Erica Avenue; Jill Drive; Kerry Avenue; Lucas Way; Salem Place; and Seymour Place.	260					
13	CONCEPTION BAY SOUTH: Hibernia Place; Jennings Place; Lazarus Lane; Millicent Place; Ollerweg Heights; Parsons Place; Peachytown Access; Peachytown Road (even numbers 2 to 230, odd numbers 1 to 231); Reginalds Place; and Willies Place.	382					
14	CONCEPTION BAY SOUTH: Conception Bay Highway (odd numbers 521 to 541); Curden Place; Foxtrap Access Road (odd numbers 1 to 411, including Island View Guest Home, 23 Foxtrap Access Road and Foxtrap Manor, 29 Foxtrap Access Road); Kaden Place; Peacock Place; Pierceys Lane; Rockdale Place; and Venice Heights.	348					
15	CONCEPTION BAY SOUTH: All Saints Road; Carriewood Place; Conception Bay Highway (odd numbers 421 to 463); Cottage Lane; Donnybrook Road; Dunns Lane; Greeleytown Road (even numbers 2 to 132, odd numbers 1 to 121); Nettab Drive; Oceanview Place; Oceanview Road; Poppys Lane; Ric-Car Drive; Sawmill Road; and Steadybrook Road.	329					
16	CONCEPTION BAY SOUTH: Albany Place; Dougs Place; Dunns Hill Road (odd and even numbers 1 to 175); Fleetside Road; Jakes Lane; and Marion Gardens.	215					
17	CONCEPTION BAY SOUTH: Busseys Road; Cobra Place; Dan Greeleys Road; Glebe Road; Greeley Gardens; Greeleytown Road (even numbers 134 to 242, odd numbers 123 to 227); Greslet Place; Jackie Place; Leisure Lane; Misty Lane; Pandora Drive; and Tinlsey Place.	294					
18	CONCEPTION BAY SOUTH: Dennis Road; Dunns Hill Road (even and odd numbers 176 to 489); Fire Hill Crescent; Gerald Rideouts Road; Jimmy Drive; Leewood Place; Redwood Place; Rocky Place; and Wildwood Subdivision.	250					
19	CONCEPTION BAY SOUTH: Battens Road; Cables Road; Concord Drive; Dahlia Place; Delaneys Road; Haggetts Turn; Lodge Road; and Richwood Crescent.	247					
20	CONCEPTION BAY SOUTH: Barnacle Road; Butlers Road North; Chateau Avenue; Conception Bay Highway (even numbers 518 to 598); Fagans Road; Fenwood Place; Jobs Road; Lincoln Place; and Pine Tree Road.	231					
21	CONCEPTION BAY SOUTH and ST. JOHN'S: Britanolia Place; Dannic Place; Emerald Creek Drive; Finch Place; Foxtrap Access Road (even numbers 2 to 434 in Conception Bay South, odd numbers 501 and 511 in St. John's); Foxwood Drive; Heidi Crescent; Incinerator Road (St. John's); Jillings Road (St. John's); Juniper Place; McCutcheons Road; Pioneer Place; Scenic Place; Skylark Place; and Wettlaufer Road.	359					
22	CONCEPTION BAY SOUTH: Butlers Road South; Conception Bay Highway (odd numbers 543 to 615); Middle Bight Road (including Oceanview Guest Home, 62 Middle Bight Road, and Cluneys Rest Well Manor, 28 Middle Bight Road); and Taylors Lane.	203					
23	CONCEPTION BAY SOUTH: Carja Avenue; Conception Bay Highway (even numbers 604 to 734); Golden Road; Harveys Path; Joshwill Crescent; Marsh Road; Mercedes Court; Pennells Road; Station Road; Tilleys Road North; and Tundra Place.	338					

## **ELECTORAL DISTRICT OF CONCEPTION BAY SOUTH: SUMMARY OF POLLING DIVISIONS** Total number of Polling Divisions in District: 33 Total Number of Registered Electors in District: 9,738 **Boundary Descriptions** Registered Poll Electors CONCEPTION BAY SOUTH: Burdrew Place; Cedarcrest Place; Farmland Lane; Hemlock Place; Lexington Place; Middle Ridge Middle Ridge Access; 197 24 Midway Access Road; Monarch Place; Nolan Place; and Sutton Place. CONCEPTION BAY SOUTH: Ava Place; Big Rock Place; Conception Bay Highway (even numbers 736 to 926 including Helens Haven Senior Home, 766 Conception Bay Highway); Craigs Lane; Cronins Place; Hennesseys Place; Lander Estates (also known as Rees Place); Long Shore Road; Ocean Breeze 350 Place; Pond Road; Rees Place; Sheridan Avenue; St. Edwards Road; and Wisemans Lane. CONCEPTION BAY SOUTH: Anthonys Road (even numbers 10 to 58, east side of Anthony's Road); Belcarra Place; Conception Bay Highway (even numbers 928 to 1016, the north side of Conception Bay Highway from Wisemans Lane to Anthonys Road, including Paul Porters Community Care Home, 26 335 1010 Conception Bay Highway); Dawes Place; Gully Pond Place; Gully Pond Road (including Gully Pond Manor, 39 Gully Pond Road); Manor Side Place; Marvel Place; Porters Road (including Pauline Porters Community Care Home, 25 Porters Road); Sundial Place; and Waterside Place. CONCEPTION BAY SOUTH: Ashapple Way; Conception Bay Highway (odd numbers 919 to 925); Fiddler Drive; Fogerty Avenue; Gateway Drive (Commercial Road off Legion Road); Gerald Cousins Road; Hibbs Road; Hillside Place; Legion Road (even numbers); MacGuire Place; McCourt Close; Nichol 369 Avenue; Oaken Drive; Scarlet Place; and Winterberry Street. CONCEPTION BAY SOUTH: Bayview Heights; Conception Bay Highway (odd numbers 849 to 913); Franks Road (including Bayview Heights Manor, 55 Franks Road); Graham Mifflin Drive; Jamie Murphy Place; Legion Road (odd numbers 1 to 117 including Myers Community Care Home, 33 Legion 267 Road); and Marios Street. CONCEPTION BAY SOUTH: Bessos Road; Emmas Place; Hynes Road; Kelliview Avenue; Kelliview Crescent; Michaels Place; Nugents Place; and Thistles 266 Road. CONCEPTION BAY SOUTH: Dominion Place; Jerathon Place; Red Bridge Road; Rosebud Place; and Walshs Road. 228 30 CONCEPTION BAY SOUTH: Cluneys Road; Conception Bay Highway (odd numbers 625 to 715); Granite Place; Jeffers Lane; Julia Place; Kimbar Drive; 273 31 Sunrise Avenue; Tildacane Place; and Woodgrove Acres. CONCEPTION BAY SOUTH: Brockweir Place; Clover Lane; Conception Bay Highway (odd numbers 723 to 847 including Riverside Manor, 803 Conception Bay Highway); Green Way; Grove Gardens; Maple Oak Path; and Tilleys Road South (even numbers 14 to 160, odd numbers 7 to 153, the south-224 ern portion of Tilleys Road South from the intersection of Tilleys Road South and the Conception Bay Highway to the Peacekeepers Way). CONCEPTION BAY SOUTH: Bryor Place; Eagle River Drive; LeDrews Road; Patricks Place; Sage Place; Slate Place; Tilleys Road South (even numbers 182 33 242 to 254, odd numbers 173 to 229); White Bear Lane; and Williams Way.

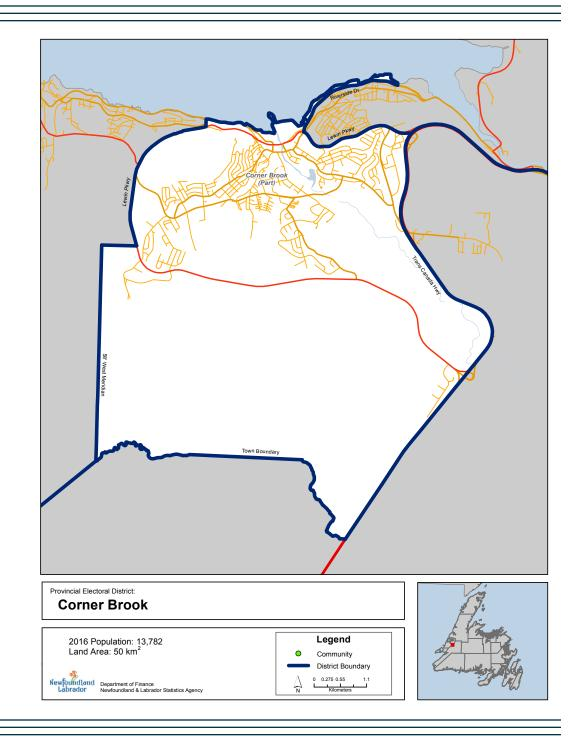
	ELECTORAL DISTRICT OF CONCEPTION BAY SOUTH: OFFICIAL RESULTS													
No.	Poll	Eligible \	oters	Ballots Counted										
		Revised 2021 List	Number of Swear Ins at the Polls	BUTLER, Warrick NL ALL	LOVELL, Andrew NDP	MOORES, Shelley L. LIB	PETTEN, Barry PC	Rejected Ballots	Total Ballots					
1	Advance Poll	9,565	89	34	33	380	688	3	1,138					
2	Special Ballots	9,738	-	102	192	1,561	2,375	40	4,270					
				136	225	1,941	3,063	43	5,408					

ELECTORAL DISTRICT OF CONCEPTION BAY SOUTH VOTER TURNOUT RESULTS											
No.	Polling Division	No. of Electors	Advance Polls	Special Ballot Round One	Special Ballot Round Two	Total Voted	Turnout (%)				
01	Conception Bay South	225	26	37	82	145	64.44%				
02	Conception Bay South	308	34	43	88	165	53.57%				
03	Conception Bay South	419	36	50	147	233	55.61%				
04	Conception Bay South	359	32	87	104	223	62.12%				
05	Conception Bay South	445	38	47	172	257	57.75%				
06	Conception Bay South	390	45	46	127	218	55.90%				
07	Conception Bay South	328	44	18	122	184	56.10%				
08	Conception Bay South	284	46	27	74	147	51.76%				
09	Conception Bay South	332	45	68	102	215	64.76%				
10	Conception Bay South	412	24	84	96	204	49.51%				
11	Conception Bay South	281	31	46	52	129	45.91%				
12	Conception Bay South	288	23	38	93	154	53.47%				
13	Conception Bay South	389	51	46	105	202	51.93%				
14	Conception Bay South	371	25	49	101	175	47.17%				
15	Conception Bay South	343	38	40	90	168	48.98%				
16	Conception Bay South	230	37	34	52	123	53.48%				
17	Conception Bay South	312	46	31	88	165	52.88%				
18	Conception Bay South	262	30	45	77	152	58.02%				
19	Conception Bay South	274	27	33	92	152	55.47%				
20	Conception Bay South	243	31	11	67	109	44.86%				
21	Conception Bay South	377	51	56	133	240	63.66%				
22	Conception Bay South	226	23	36	89	148	65.49%				
23	Conception Bay South	348	44	46	106	196	56.32%				
24	Conception Bay South	216	18	33	62	113	52.31%				
25	Conception Bay South	377	31	51	128	210	55.70%				
26	Conception Bay South	352	27	57	111	195	55.40%				

ELECTORAL DISTRICT OF CONCEPTION BAY SOUTH VOTER TURNOUT RESULTS													
No. Polling Division  No. of Advance Special Ballot Special Ballot Round One Round Two  Total Voted Turnout													
27	Conception Bay South	400	42	41	146	229	57.25%						
28	Conception Bay South	289	37	35	89	161	55.71%						
29	Conception Bay South	271	32	23	80	135	49.82%						
30	Conception Bay South	238	35	31	68	134	56.30%						
31	Conception Bay South	284	38	33	75	146	51.41%						
32	Conception Bay South	237	28	30	73	131	55.27%						
33	Conception Bay South	263	22	48	97	167	63.50%						

POLLING DIVISION
RECAPITULATION OF VOTES
FOR THE ELECTORAL DISTRICT OF
CORNER BROOK

February 13, 2021 Provincial General Election



# **ELECTORAL DISTRICT OF CORNER BROOK: SUMMARY OF POLLING DIVISIONS**

Total Number of Registered Electors in District: 10,284							
Poll	Boundary Descriptions	Registered Electors					
1	CORNER BROOK: Blomidon Golf Club; Confederation Drive (From the intersections of West Valley Road to Massey Drive); Crocker's Road; and West Valley Road (Including West Valley Gardens, 1 West Valley Road and Colonial Apartments, 153 West Valley Road).	319					
2	CORNER BROOK: Hamilton Place; Highland Avenue; MacGregor Place; MacPherson Avenue; Murray Avenue; and Raymond Heights.	332					
3	CORNER BROOK: Balsam Avenue; Braemar Crescent; Brookfield Avenue (Including The Western Memorial Hospital, 1 Brookfield Avenue); Confederation Drive (From Westvalley Road intersection to Lewin Parkway intersection); Kilrannock Place; Maple Valley Road (Odd numbers 13 and higher, even numbers 16 and higher, from the intersections of Larch Street to Confederation Drive); Montgomerie Street (Including Montgomerie Apartments); Pinegrove Avenue; and Stonehenge Place.	319					
4	CORNER BROOK: Foresthill Road; Hemlock Avenue; Ingrid Avenue; Larch Street; Lomond Street; Maple Valley Road (Odd numbers 1 to 11, and even numbers 2 to 14, from the intersections of Lewin Parkway to Larch Street); Prince George Avenue; Westview Avenue; and Willow Avenue.	304					
5	CORNER BROOK: East Valley Road.	274					
6	CORNER BROOK: Queen Street; and Reid Street (Including Townsite Condominiums, 24 Reid Street).	316					
7	CORNER BROOK: Armstrong Avenue; Central Street; Church Street; Elford Avenue; and North Street.	258					
8	CORNER BROOK: Birch Avenue; Cobb Lane; Elswick Road; Fern Street; Hammond Drive; Humber Park; Jubilee Place; Marcelle Avenue; Pine Street; and Viking Place.	275					
9	CORNER BROOK: Brook Street; Commercial Street; Goodyears Road; Lester Avenue; Main Street; Marsh Street; Mill Road; Mount Bernard Avenue (Including Xavier House Incorporated, 19 Mount Bernard Avenue); Park Street; Pickering Place; Pioneer Street; Riverside Drive (The north side of Riverside Drive from the intersection of Riverside Drive and Lewin Parkway to the intersection of Riverside Drive and the eastern entrance to the old gypsum plant); St. Claire Avenue; Victoria Street; Wellington Street; and West Street.	313					
10	CORNER BROOK: Charles Street; Churchill Crescent (Including Interfaith Seniors Cottages); Dorchester Avenue; O'Connell Drive (From Pioneer Street to Elizabeth Avenue); Randolph Place; and Union Street.	189					
11	CORNER BROOK: Beaumont Hamel Street; Canada Games Place; CPL Pinksen Memorial Drive; Elizabeth Street (Including Selma Carlson Place); Grenfell Drive; Mattie Mitchell Avenue; University Drive (Including MUN Grenfell Campus Residences / Chalet Apartments, 20 University Drive and The Corner Brook Long Term Care Home, 40 University Avenue).	416					
12	CORNER BROOK: Wheeler's Road (Including Community Protective Care Residences, numbers 187, 191, 195 and 199, Princess Apartments, 24 Wheeler's Road and Watsons Brook Plaza Appartments, 200 Wheeler's Road).	300					
13	CORNER BROOK: Bugden Place; Carter Avenue; and Pratt Street.	345					

# ELECTORAL DISTRICT OF CORNER BROOK: SUMMARY OF POLLING DIVISIONS

Total Number of Registered Electors in District: 10,284							
Poll	Boundary Descriptions	Registered Electors					
14	CORNER BROOK: Ariceen Place (Commercial area); Tower Road; White Lakes Road (Commercial area); and Windsor Street.	249					
15	CORNER BROOK: Gillams Road (Including Nudawn Manor, 60 Gillams Road); Stuart Street; and Tudor Street.	251					
16	CORNER BROOK: Carty Place; Gushue Place; Kent Place; and Philip Drive.	225					
17	CORNER BROOK: Beothuck Crescent (Including Gordon Terrace Apartments, 46 Beothuck Crescent and Elizabeth Terrace Apartments, 14 Beothuck Crescent).	182					
18	CORNER BROOK: Callahan's Road; Centennial Place; Citadel Drive; Cochrane Street; Crestview Avenue (Even numbers 2 to 22, from the intersection of Crestview Avenue and Penney's Avenue); Gale Street; Penney's Avenue; Walsh Street (Odd and even numbers 1 to 18, from the intersection of Walsh Street and Westmount Road to the intersection of Walsh Street and Cochrane Street); and Westmount Road.	203					
19	CORNER BROOK: Crestview Avenue (Civic numbers 15, 19, 23, 25, 27, 32, 33, 34, 36, 38, 40, and 42); Walsh Street (Civic numbers 20, 22, 24, 25, 26, 27, 28, 29, 30, 33, 35).	199					
20	CORNER BROOK: Anstey's Hill; Blackwood's Hill; Brook Limits; Crane's Avenue; French's Road; May's Road; Pleasant Street; Valley Road; and Winston Street.	245					
21	CORNER BROOK: Bayview Heights; Bell Street; and Empire Street.	256					
22	CORNER BROOK: Caribou Road; Fairview Avenue; Mount Batten Road; and Summit Road.	265					
23	CORNER BROOK: Aspen Road; Bliss Street; Carmen Avenue; and Notre Dame Street.	278					
24	CORNER BROOK: Burnt Hill Road; Gilbert Street; O'Connell Drive (Even and odd numbers from 176 to 374 and commercial area extending to Lewin Parkway); Rivervale Road; Tavenor's Lane; Walbournes Road; and Woodman's Road.	220					
25	CORNER BROOK: Country Road (Odd numbers 1 to 167, even numbers 2 to 170, that portion of Country Road from Poplar Road to the intersection of Country Road with Park Drive and Boone's Road).	240					
26	CORNER BROOK: Bond Street; East Avenue; Gibbon's Avenue; Poplar Road; Prince Street; Roan Street; Webster Place; and West Avenue.	269					
27	CORNER BROOK: Batstone's Lane; Broadway; Burke's Road; Cabot Lane; Concord Avenue; Griffin Drive (The western portion of Griffin Drive beginning approximately 1 kilometre from Degrouchy Point); Herald Avenue; Howley Road; Laite's Lane; Lewin Parkway (From Curling Street to Corner Brook Stream); Millview Avenue; Noah's Avenue; Pier Road; Quarry Hill Road; Regent Square; Robert's Lane; Rumbolt's Avenue; Short's Avenue; Stratton's Road; Sweet's Road; Tessier's Lane; and Watson's Road.	225					
28	CORNER BROOK: Golden Glow Avenue; Greening's Hill; and King's Road.	234					

# ELECTORAL DISTRICT OF CORNER BROOK: SUMMARY OF POLLING DIVISIONS

	Total Number of Registered Electors in District: 10,284						
Poll	Boundary Descriptions	Registered Electors					
29	CORNER BROOK: Atlantic Avenue; Coronation Street; Crow Hill Road; and Mayfair Avenue.	266					
30	CORNER BROOK: Edinburgh Street; Forestside Street (Including Forestside Manor, 8 Forestside Street); Lewin Parkway (The southern portion of Lewin Parkway from O'Connell Drive to Curling Street); Oake's Road; Rosedale Street; and Sanspeck Avenue.	202					
31	CORNER BROOK: Farmdale Road; Green Garden Road; and Hendon Drive.	217					
32	CORNER BROOK: Happy Valley Road; Lind's Road; Owen Place; Park Drive; and Pineville Street.	268					
33	CORNER BROOK: Valleyview Drive; and Wilson Drive.	244					
34	CORNER BROOK: Carberry's Road; Fillatre Avenue; and Rowsell Street.	301					
35	CORNER BROOK: Boone's Road; Burton's Road; Dyke's Road; Neville's Lane; Purchase Avenue and Reid's Road (Including Percey Manor, 20 Reid's Road).	225					
36	CORNER BROOK: Carriage Lane; Hann Crescent; MacDonald Brown Drive; Silver Street (Including civic number 36 to 55, also known as Silver Street Extension); Snow Street and Tuma Avenue.	303					
37	CORNER BROOK: Country Road (Odd numbers 169 and higher, even numbers 172 and higher, that portion of Country Road from the intersection of Country Road with Park Drive and Boone's Road to the intersection of Country Road and O'Connell Drive); Glenhaven Boulevard; Kawaja Drive; and Payne's Road.	210					
38	CORNER BROOK: Cossitt Place; Marshall Crescent; and Sunnyslope Drive.	284					
39	CORNER BROOK: Lewin Parkway (That section of Lewin Parkway between the east and west intersections of Lundrigan Drive and Lewin Parkway); Lundrigan Drive (Including Appalachian Chalets & RV Park, Blow Me Down Cross country Ski Club); Rose Street; Shamrock Crescent (Including Shamrock Manor); Tipping Place (Commercial Area); and Woodrow Avenue.	263					

	ELECTORAL DISTRICT OF CORNER BROOK: OFFICIAL RESULTS												
No.	Poll	Eligible Vot	Ballots Counted										
		Revised 2021 List	Number of Swear Ins at the Polls	BYRNE, Gerry LIB	STEWART, TOM PC	Rejected Ballots	Total Ballots						
1	Advance Poll	10,208	0	478	260	8	746						
2	Special Ballots	10,284	-	2,115	1,044	48	3,207						
				2,593	1,304	56	3,953						

## **ELECTORAL DISTRICT OF CORNER BROOK VOTER TURNOUT RESULTS**

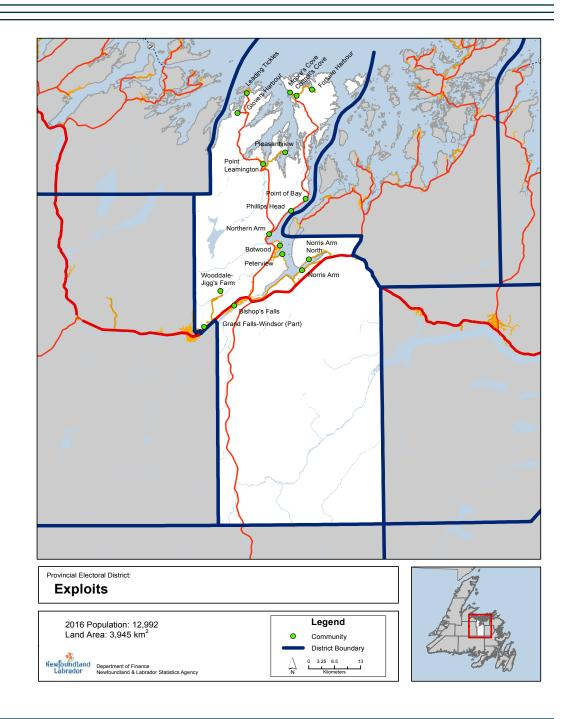
No.	Polling Division	No. of Electors	Advance Polls	Special Ballot Round One	Special Ballot Round Two	Total Voted	Turnout (%)
01	Corner Brook	344	29	64	100	193	56.10%
02	Corner Brook	344	51	57	81	189	54.94%
03	Corner Brook	320	33	43	71	147	45.94%
04	Corner Brook	300	33	27	73	133	44.33%
05	Corner Brook	280	31	25	76	132	47.14%
06	Corner Brook	322	27	37	74	138	42.86%
07	Corner Brook	260	19	29	88	136	52.31%
08	Corner Brook	294	19	27	92	138	46.94%
09	Corner Brook	323	31	72	55	158	48.92%
10	Corner Brook	205	18	28	63	109	53.17%
11	Corner Brook	427	28	94	52	174	40.75%
12	Corner Brook	309	27	20	61	108	34.95%
13	Corner Brook	354	35	26	74	135	38.14%
14	Corner Brook	255	24	38	49	111	43.53%
15	Corner Brook	260	21	15	56	92	35.38%
16	Corner Brook	220	24	15	51	90	40.91%
17	Corner Brook	184	12	3	24	39	21.20%
18	Corner Brook	209	10	19	50	79	37.80%
19	Corner Brook	195	3	5	12	20	10.26%
20	Corner Brook	250	9	9	46	64	25.60%
21	Corner Brook	259	9	11	66	86	33.20%
22	Corner Brook	260	23	21	44	88	33.85%
23	Corner Brook	282	20	18	71	109	38.65%
24	Corner Brook	222	4	7	47	58	26.13%
25	Corner Brook	244	18	18	55	91	37.30%

## **ELECTORAL DISTRICT OF CORNER BROOK VOTER TURNOUT RESULTS**

No.	Polling Division	No. of Electors	Advance Polls	Special Ballot Round One	Special Ballot Round Two	Total Voted	Turnout (%)
26	Corner Brook	266	28	18	48	94	35.34%
27	Corner Brook	217	0	23	36	59	27.19%
28	Corner Brook	229	11	16	54	81	35.37%
29	Corner Brook	268	15	14	74	103	38.43%
30	Corner Brook	212	11	14	53	78	36.79%
31	Corner Brook	228	10	6	47	63	27.63%
32	Corner Brook	267	12	9	81	102	38.20%
33	Corner Brook	245	10	17	91	118	48.16%
34	Corner Brook	309	21	13	100	134	43.37%
35	Corner Brook	228	11	15	45	71	31.14%
36	Corner Brook	318	12	19	149	180	56.60%
37	Corner Brook	204	15	19	58	92	45.10%
38	Corner Brook	285	19	13	76	108	37.89%
39	Corner Brook	269	15	26	78	119	44.24%

# POLLING DIVISION RECAPITULATION OF VOTES FOR THE ELECTORAL DISTRICT OF EXPLOITS

February 13, 2021 Provincial General Election



## **ELECTORAL DISTRICT OF EXPLOITS: SUMMARY OF POLLING DIVISIONS** Total number of Polling Divisions in District: 39 Total Number of Registered Electors in District: 9,477 **Boundary Descriptions** Registered Electors FORTUNE HARBOUR: The community of Fortune Harbour including Exploits Island. 61 COTTRELL'S COVE and MOORES COVE: The community of Cottrell's Cove including Boone's Point Road; Fish Plant Road; Main Street (Also known as 2 109 Highway 32); Moores Cove Road; Southeast Arm Road #1; Southeast Arm Road #2; and Yates Road. The community of Moores Cove. POINT OF BAY, CHARLES BROOK, RITTER'S ARM, BROOK HARBOUR, WINTER TICKLE and PHILLIPS HEAD: The Town of Point of Bay including Main Street. The community of Charles Brook. The community of Ritter's Arm. The community of Brook Harbour. The community of Winter Tickle including 222 Route 352. The community of Phillips Head including Highway 352 (That section of Highway located between the town boundaries of Northern Arm and Point of Bay); Main Street; March's Lane; Old Country Road; Peckford's Lane; and Stride's Lane. LEADING TICKLES: The Town of Leading Tickles including Circular Road; East Tickle Road; Hill View Road; Indian Cove Road; Main Street (Including 246 Island Side Manor, 67 Main Street); Old Cemetery Road; Park Road; Parsons Hill Road; Second Avenue; and Third Avenue. GLOVERS HARBOUR: The community of Glovers Harbour. 67 POINT LEAMINGTON and WESTERN ARM: Point Leamington: Aspen Drive; Botwood Highway (Also known as Route 350); Feener Drive; Leamington Heights; Main Street (Odd numbers 201 to 531, even numbers 300 to 532, from Salvation Army Church to East End); Second Avenue (Including Sunset | 235 Village, Apartments 1 to 12, 4 Second Avenue); Sharron's Drive; and Stuckless Drive. The community of Western Arm. 7 PLEASANTVIEW and BOBBY'S COVE: The community of Pleasantview including Main Street. The community of Bobby's Cove. 41 POINT LEAMINGTON: Andrews Drive; Cemetary Road; East Road; Main Street (Odd and even numbers 1 to 196, from west entrance to Rice's Drive); 230 Northern Arm Resource Road; Noseworthy's Road; Park Drive; Pleasantview Road; Rice's Drive; River Road; Saunders Drive; and Sunset Drive. NORTHERN ARM: The Town of Northern Arm including Aspen Drive; Evans Point Road; Forest Access Road; Main Street; Manuel's Lane; Market Place; 301 Mill Road; Northern Arm Brook Resource Road; Point Leamington Highway (Also know as Botwood Highway); Sunset Drive; and Tree View Lane. BOTWOOD: Commonwealth Drive (Even numbers 132 to 210, odd numbers 131 to 211 both sides); Confederation Place; Hollett Place; Route 350; 228 10 Sacreys Road; and Vaters Lane. BOTWOOD: Air Base Road; Airbase Place; Budgells Road; Cannings Lane; Canso Avenue; Commonwealth Drive (Even numbers 2 to 130, odd numbers 306 11 1 to 129 both sides); Frazer Road; Hillside Road; Mackenzie Street; Marine Drive; Pattison Avenue; and Sidney Cotton Drive. BOTWOOD: Cemetery Road; Church Road; Churchill Road; Deans Avenue; Guide Road; Harvey Road; Junction Road; Lighthouse Road; Memorial 234 12 Avenue; Mill Road; Pikes Road; Scout Road; Watermans Lane; and Wentzells Road.

BOTWOOD: Adams Avenue; Bayview Heights; Fernwood Drive; Hillview Road Extension; Horwood Place; Smith Drive; and Twomey Drive (Including Mugford Estates, 11A Twomey Drive; Dr. Hugh Twomey Health Care Centre, 25 Twomey Drive; Killick Retirement Home, 27 Twomey Drive; Clipper

Complex, 38 Twomey Drive; and Shipcove Homes, 2A-2C-2D-2E-2F-2G Twomey Drive).

329

### **ELECTORAL DISTRICT OF EXPLOITS: SUMMARY OF POLLING DIVISIONS** Total number of Polling Divisions in District: 39 Total Number of Registered Electors in District: 9,477 **Boundary Descriptions** Registered Electors BOTWOOD: Bairds Hill; Centurys End; Coronation Street; Hill Road; Staff Road; Strongs Road; Vinehams Lane; and Wireless Road (Including Bayview 276 14 Villa, 99 Wireless Road). BOTWOOD: Armview Crescent; Carters Road; Cramms Road; Curtis Lane; Curtis Place; Hemeon Avenue; Ivanys Lane; Kings Road; Kings Ridge Road; 319 Parsleys Road; Philpotts Road; Robinson Avenue; and Valley Road. BOTWOOD: Burts Road; Caledonia Road; Circular Road; Harbourview Place; Harbourview Road; Hillview Road; Military Road; Park Lane; Park Plaza; 16 258 Petroleum Drive; and Route 350. 308 17 BOTWOOD: Pumphouse Road; Randells Lane; Riverview Road; Shawnadithit Campground and RV Park; Swanee Pool Road; and Water Street. PETERVIEW: Abbott Street; Annie's Avenue (Including Quiet Corner Housing Complex); Blake's Lane; Hillview Road; Keats Lane; Main Street (Odd 18 257 numbers 33 to 219, even numbers 2 to 218); Oxford Avenue; and Recreation Drive. PETERVIEW: Main Street (Even numbers 220 to 502, odd numbers 221 to 401). 19 243 147 20 NORRIS ARM NORTH: The community of Norris Arm North including Main Street. NORRIS ARM: Citizen's Drive; Fir Tree Road; Goulding's Lane; Higgins Avenue; Hoddinott's Lane; Manuel's Lane; Mount Carmel Place; Norris Avenue; Rainbow Crescent; Road to the Isles (The western portion of Road to The Isles, also known as Route 340, from the intersection of the Lewisporte -325 Twillingate and Expoits district boundary to the Trans Canada Highway); and Trans Canada Highway (That portion of the Trans Canada Highway from the intersection of Route Road to the Isles to the intersection of West Access Highway). 335 SANDY POINT and NORRIS ARM: The community of Sandy Point including Sandy Point Road. Norris Arm: Gillingham Avenue; and Sandy Point Road. BISHOP'S FALLS: Country Road; Lower Avenue; Marshall's Drive; and Sutherland's Lane. 270 BISHOP'S FALLS: Butler Street; Forest Road; Kennedy Place; Kings Road; Mayor Avenue; McDonald Crescent; Powerhouse Road (Including Fallsview 301 24 Apartments); Reid Place; Rose Street; Turners Road; and Valleyview Road. BISHOP'S FALLS: Junction Road; Main Street (Odd numbers 401 to 493, even numbers 396 to 494, from Island Drive-In to Knights of Columbus); 236 Newtown Road; and Simmon's Lane. BISHOP'S FALLS: Bond Street; Botwood Highway (Also known as Route 350. including Cedar Lane Farm and Jiggs Farm); Highway 360 (Also known as Bay d'Espoir Highway); Main Street (Odd numbers 495 to 623, even numbers 496 to 622, both sides from Thirteen Mile Crossing to Island Drive); 246 Sunset Drive; Thirteen Mile Crossing; and Trans Canada Highway (all residences). BISHOP'S FALLS: Cannings Lane; Centennial Drive; Doves Lane; Kinsmen Drive; Mill Road; Riverside Drive; Stanley's Avenue; Sydney Street; Trestleview 27 245 Place; and Tucker Park.

## **ELECTORAL DISTRICT OF EXPLOITS: SUMMARY OF POLLING DIVISIONS** Total number of Polling Divisions in District: 39 Total Number of Registered Electors in District: 9,477 **Boundary Descriptions** Registered Electors BISHOP'S FALLS: Andrew's Lane; Aspen Street; Beaumont Heights; Birch Street; Central Access Road; Davis Lane; Dominic Place; Faulkners Lane; Hampton's Hill; Hynes Road; Knights Of Columbus Road; Maple Street; McMahon's Lane; Murphy's Lane; Penton Heights; Rideout's Place; Tower 248 Road; Vokey's Lane; and Walker's Lane. BISHOP'S FALLS: Antle's Way; Cobb's Lane; Cook's Lane; Epstein Place; Farrell Place; Farrell Place Extension; Glavine's Lane; Hannon's Lane; Helen Tulk Drive; Main Street (Even numbers 216 to 394, odd numbers 221 to 399, from the intersections of Canning's Lane to Exploits Avenue); and Station 238 Road. BISHOP'S FALLS: Eltero Park; Exploits Avenue (Including Robinson's Retirement Home, 26 Exploits Avenue); Greenridge Road; Market Road; and Pine 30 222 Place; . BISHOP'S FALLS: Bruce Place; and Main Street (Odd numbers 1 to 219, even numbers 2 to 214, both sides). 243 BISHOP'S FALLS: Adams Avenue; Dominic Street; Fox Lane; First Avenue; Hobbs Park; Lingard Place; Morgan Street; Newfound Way; R.E.W.A. Avenue; 215 32 and Second Avenue. GRAND FALLS-WINDSOR and WOODDALE: Grand Falls-Windsor: Grenfell Heights (Odd numbers 349 and higher, from the intersections of Grenfell Heights and Griffin Street, to the end of Grenfell Heights; even numbers 430 and higher); Grenfell Heights Extension; Griffin Street; Kelly Place; Locke 348 Street; McHugh Street; Ryan Street; and Wells Place. The community of Wooddale including New Bay Road; Tree Nursery Road; Wooddale Road; and New Bay Pond (cabin area). GRAND FALLS-WINDSOR: Grenfell Heights (Even numbers 128 to 428, the southern side of Grenfell Heights from the intersection of Grenfell Heights and Hardy Avenue, to the intersection of Grenfell Heights and New Bay Road, including The Golden Years Estate, 348 Grenfell Heights); and Louis 319 Place. GRAND FALLS-WINDSOR: Grenfell Heights (Odd numbers 133 to 347, including Grenfell Estates, the north side of Grenfell Heights from the intersections of Hardy Avenue to Griffin Street); Hardy Avenue (Odd and even numbers 29 to 72, from the intersections of Brown Avenue to Grenfell 260 Heights); and Knight Street (All odd numbers). GRAND FALLS-WINDSOR: Beaton Place; Canada Place; Dawe Crescent; Hanson Place; Hardy Avenue (The south side of Hardy Avenue from the 36 281 intersections of Crawley Avenue to Hardy Avenue and Grenfell Heights); Ireland Drive; and Power Street. GRAND FALLS-WINDSOR: Crawley Avenue; Ebsary Place; Grenfell Heights (Odd numbers 65 to 131, from the intersections of Finn Avenue to Hardy 210 Avenue); Knight Street (All even numbers); and Newhook Street. 289 GRAND FALLS-WINDSOR: Gardner Street; Maidment Place; Shallow Street; and Thomas Street .

GRAND FALLS-WINDSOR: Anstey Place; Bouzane Street; Brown Avenue (Even numbers 82 to 102, the east portion of Brown's Avenue from the

intersections Finn Avenue to Hardy Avenue); Earle Place; Finn Avenue (All odd numbers); and Moore Place.

39

229

	ELECTORAL DISTRICT OF EXPLOITS: OFFICIAL RESULTS													
No.	Poll	Eligible Vot	Ballots Counted											
		Revised 2021 List	Number of Swear Ins at the Polls	FORSEY, Pleaman PC	MERCER, Rodney LIB	Rejected Ballots	Total Ballots							
1	Advance Poll	9,399	0	526	558	1	1,085							
2	Special Ballots	9,477	-	2,115	1,620	45	3,780							
				2,641	2,178	46	4,865							

### **ELECTORAL DISTRICT OF EXPLOITS VOTER TURNOUT RESULTS** No. of Special Ballot Special Ballot **Polling Division** Advance Polls **Total Voted** Turnout (%) Round One **Round Two** Electors **Exploits** 47.62% **Exploits** 36.36% **Exploits** 41.45% **Exploits** 66.15% **Exploits** 40.30% **Exploits** 59.26% **Exploits** 78.57% **Exploits** 52.23% **Exploits** 57.88% 48.90% **Exploits Exploits** 51.90% **Exploits** 49.21% **Exploits** 57.31% 45.80% **Exploits Exploits** 40.06% **Exploits** 56.27% **Exploits** 52.32% **Exploits** 35.85% **Exploits** 29.76% **Exploits** 38.51% **Exploits** 47.31% **Exploits** 53.09% **Exploits** 52.98%

**Exploits** 

**Exploits** 

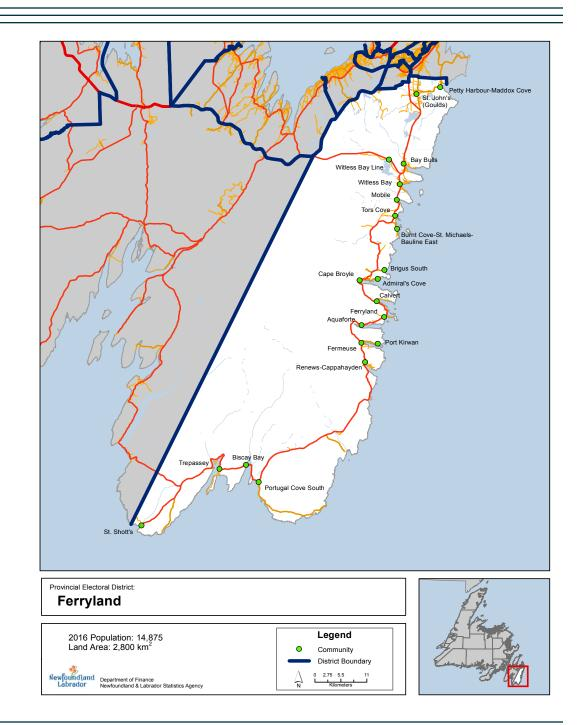
50.15%

44.44%

### **ELECTORAL DISTRICT OF EXPLOITS VOTER TURNOUT RESULTS** No. of Special Ballot Special Ballot Turnout (%) Polling Division **Advance Polls** Total Voted Round One Round Two **Exploits** 59.76% **Exploits** 55.43% **Exploits** 39.76% **Exploits** 57.08% **Exploits** 59.91% **Exploits** 54.40% **Exploits** 64.57% **Exploits** 69.04% **Exploits** 51.09% **Exploits** 60.44% **Exploits** 60.54% **Exploits** 58.69% **Exploits** 54.03% 64.16% **Exploits**

# POLLING DIVISION RECAPITULATION OF VOTES FOR THE ELECTORAL DISTRICT OF FERRYLAND

February 13, 2021 Provincial General Election



# **ELECTORAL DISTRICT OF FERRYLAND: SUMMARY OF POLLING DIVISIONS**

	Total Number of Registered Electors in District: 10,467	
Poll	Boundary Descriptions	Registered Electors
1	MADDOX COVE: Hamlyn Heights; Hannaford's Lane (Formerly known as Lee's Lane); Main Road (Even and odd numbers 2 to 228); Motion Bay Road (Even and odd numbers 2 to 138); Motion Bay Road Extension (Even and odd numbers 2 to 37); O'Brien's Lane; Oceanview Boulevard; Old Maddox Cove Road; and Shore Lane.	364
2	PETTY HARBOUR: Cribbies Road; Maddox Cove Road (That portion of Maddox Cove Road included within the town boundary of Petty Harbour Maddox Cove); Main Road (Even and odd numbers 2 to 117); Skinner's Hill; and Stack's Lane.	140
3	PETTY HARBOUR: From the south end of the bridge including Big Hill Road; Cavell's Lane; Church Lane; Crocker's Road; Kennedy's Lane; Long Run Road; Pack's Lane; Southside Road; and Weir's Lane.	179
4	ST. JOHN'S (GOULDS): Donovan's Road; Lee's Road; Petty Harbour Road (Even numbers 90 to 342; odd numbers 99 to 419); Reddy Place; Scouts Place; and Thistle Place.	324
5	ST. JOHN'S (GOULDS): Bishop's Line; Forest Pond Road; Hennessey's Line; Main Road (Even numbers 236 to 424, odd numbers 249 to 367); Petty Harbour Road (Odd numbers 1 to 97, even numbers 2 to 88); and Robert's Road.	235
6	ST. JOHN'S (GOULDS): Chesley Drive; Cox's Lane; Elliot Chafe's Lane; Fourth Pond Road; Main Road (Odd numbers 3 to 247, even numbers 2 to 234); and Windemere Road.	229
7	ST. JOHN'S (GOULDS): Bonnie Drive; Eden Street; Everard Avenue; Fleming's Road; Gary Drive; Kieley Drive; Meadowbrook Drive; Meadowbrook Park Place; Meadowbrook Park Road; Riverside Drive West; and Walsh Place.	315
8	ST. JOHN'S (GOULDS): Cleary Drive; Martin Street; McGrath Place West; and Soper Crescent.	222
9	ST. JOHN'S (GOULDS): Della Drive (Odd numbers 1 to 109); McConnell Place; and Sunset Street (Odd and even numbers 5 to 81).	236
10	ST. JOHN'S (GOULDS): Boland Street; Durdle Drive (Odd numbers); Gullage Street; Main Road (Even numbers 430 to 480, including Kelly's Personal Care Home, 478 Main Road, Goulds); North Drive; and Simon's Lane.	260
11	ST. JOHN'S (GOULDS): Della Drive (Even numbers 2 to 110); Keith Drive; and Sunset Street (Odd and even numbers 1 to 4).	300
12	ST. JOHN'S (GOULDS): Clearview Street; Country Grove Place; Lotus Street; Ridgemount Street; and Spruce Grove Avenue.	296
13	ST. JOHN'S (GOULDS): Doyle's Road (Odd numbers 1 to 103, even numbers 2 to 162); and Durdle Drive (Even numbers 8 to 104).	268
14	ST. JOHN'S (GOULDS): Back Line Road (Odd numbers 1 to 413, even numbers 2 to 386); Cochrane Pond Road (Even numbers 6 and 2-94, odd numbers 13 to 135); Dooling's Line; Ruby Line (Odd numbers 1 to 211, south side of Ruby Line from Bay Bulls Road to Robert E. Howlett Memorial Drive Overpass); and Viguers Road.	324

## **ELECTORAL DISTRICT OF FERRYLAND: SUMMARY OF POLLING DIVISIONS** Total number of Polling Divisions in District: 40 Total Number of Registered Electors in District: 10,467 **Boundary Descriptions** Registered Electors ST. JOHN'S (GOULDS): Back Line Road (Even numbers 400 and greater, south of Doyle's Road; odd numbers 415 and greater, south of Durdle Drive); Beaver Brook Drive; Doyle's Road (Odd numbers 107 and greater, even numbers 186 to 214); Hannaford Place; Pastureland Road; Power's Road; and 287 Ryan's River Road. ST. JOHN'S (GOULDS): Heffernan's Line; and Mountain View Drive. 259 ST. JOHN'S (GOULDS): Heffernan's Place; Main Road (Even numbers 492 to 796, from Keith Drive to Howlett's Line; odd numbers 387 to 773 from 337 17 Petty Harbour Road to Howlett's Line, including Linda's Personal Care Home, 654 to 656 Main Road); and Ryan's Place. ST. JOHN'S (GOULDS): Alexis Place; Barton's Road (Including Barton's Personal Care Home, 22 Barton's Road); Benson's Lane; Helena Road (Including 18 282 Hefferman's Guest Home, 5 Helena Road); Lakeview Drive; Mill Road; Park Lane; Park Road; Race Track Road; Shoal Bay Road; and Wild Rose Lane. ST. JOHN'S (GOULDS): Dinn's Avenue; Howlett's Line; Main Road (Odd numbers 775 to 1023, even numbers 798 to 1020); Putt's Lane; Southern Shore 270 Highway (odd and even numbers 21 to 361 Middle Pond section, also known as Irish Loop drive); and Wilmina Drive. BAY BULLS: Cabot Drive; Cemetery Lane West; Dunn Drive; Harvey Place; Leanne Place; Long Pond Path; Lower Path Road; Mullowney Drive; Sheldon 340 Drive; and Southern Shore Highway (Even and odd numbers 2 to 609, also known as Irish Loop Drive). BAY BULLS: Alley Road; Armstrong's Lane; Back Lane; Bill Joy's Lane; Bread and Cheese (Odd and even numbers 1 to 50B); Cemetery Lane East (Including Oceanview Manor, 19 Cemetery Lane East); Glynn Place; Gunridge Road; Irishtown Road; Jane Walsh's Lane; Lower Road; Marsh Road; 313 North Side Road; O'Driscoll Place; O'Driscoll's Lane; Southside Road; and St. John's Road. BAY BULLS: Con Aspell's Road; Farm Road; Groves Road; Hyde's Lane; Island Cove Road (Also known as Bristol Landing); Lynch's Lane; Mulcahy Drive; O'Dea's Lane; Ocean View Brae; Quay's Road; Ryan's Lane; School Road; Solomon Close; Southern Shore Highway (Even and odd numbers 618 to 875, 328 also known as Irish Loop Drive); St. Croix Drive; Station Road; Track Road; Track Road Extension; and Williams Lane. WITLESS BAY: Aspen Place; Cemetery Road; Diamond Place; Dyer's Lane; Fisherman's Road; Green Hill Drive; Gull Pond Road (Also known as Gully Pond Road); Hillsway Drive; Irishtown Road; Island View Place; Oceanview Drive; Old Witless Bay Line; Southern Shore Highway (Even and odd 411 numbers 2 to 340, also known as Irish Loop Drive); Southside Track; Spruce Court; Tamarack Drive; Tower Road; Wall's Lane; and Witless Bay Line (Route no. 13 that section of road located from the town boundary of Witless Bay to the T.C.H.). WITLESS BAY: Alder Hill Lane; Bear's Cove Road; Butlers Road; Carter's Road; Dean's Road; Harbour Road (Including Alderwood Estates, 112 to 114 377 24 Harbour Road); Jockey's Lane; Lar Norris's Road; Murphy's Lane; Newline Road; Northside Track; Stages Lane; and White's Lane. WITLESS BAY: Andrew's Lane; Carey's Road; Country Path Drive; Dunn's Lane; Evergreen Place; Gallows Cove Road; Lower Loop Road; Lundrigan's Road; Maddigan's Lane; Mullowney's Lane; O'Brien's Road; Smith's Road; Southern Shore Highway (Even and odd numbers 344 to 562, also known as 373 Irish Loop Drive); Sullivan's Road; The Avenue; Tuff's Road; Vickers Road; and Williams Lane. MOBILE: The community of Mobile including Ambrose Carey's Road; Cod Seine Cove Road; Cutler Drive; Dyce's Road; First Pond Road; Gus O'Reilly's Road; Jackman's Lane; Mill Road; Riverhead Road; Southern Shore Highway (Also known as Irish Loop Drive, Main Road or Highway 10); Steven 213 O'Reilly's Road; and Track Road.

## **ELECTORAL DISTRICT OF FERRYLAND: SUMMARY OF POLLING DIVISIONS** Total number of Polling Divisions in District: 40 Total Number of Registered Electors in District: 10,467 **Boundary Descriptions** Registered **Electors** BAULINE EAST, BURNT COVE and ST. MICHAEL'S: The community of Bauline East including Main Road. The community of Burnt Cove including Ballfield Road; Cape Pond Road; Doyle's Hill; Main Road; and Paula Doyle's Road. The community of St. Michael's including Main Road; and The 233 Winter Path. TORS COVE: The community of Tors Cove including Back Road; Beachy Cove Road; Grand Street; Greenwood Drive; Hayden's Road; Island View Road; La Manche Valley Road; Long Run Road; Luby's Lane; Mall Road; Murphy's Road; Northern Rocky Pond Road; Power's Road; School Road; Southern 354 Shore Highway (Also known as Irish Loop Drive, Main Road or Highway 10); The Cove Road; and Woodpath Road. BRIGUS SOUTH and CAPE BROYLE: The community of Brigus South including Crossroads; Dunphy's Hill; Forge Hill; Greg Doyle Road; Island Pond Place; Main Road; Old Church Lane; Power's Road; Southern Shore Highway (Also Known as Route 10, beginning at the intersection of the Southern Shore Highway with the Cape Broyle Municipal Boundary and extending north along the Southern Shore Highway for a distance of approximately 2 265 kilometers); and Sleepy Hollow. Cape Broyle: Aylward's Road; Beaver Pond Road; Benmore's Road; Chafe's Lane; Chapel Hill; Crossroads; Hann's Road; Harbour Road; Horse Chops Road; Jim O'Brien's Road; La Manche Road; Long Run Road; Old Southern Shore Highway; Pinch Road; Ryan's Road; Slide Path Road; Southern Shore Highway (Also known as Irish Loop Drive or Main Road); The Hill; The Nook; and The Ridge. ADMIRAL'S COVE; SHORE'S COVE; and CAPE BROYLE: The community of Admiral's Cove including Admiral's Cove Road; Alex William's Road; Guiney's Road; Island Cove; Long Run; Mackey's Hill; and The Ridge. The community of Shore's Cove including Peter's Cove; Shore's Cove Road; and Slippery Rock. Cape Broyle: Back Road; Barrett's Road; Dalton's Road; Duggan's Road; Fairy Pond Road; Farm Road; Harbour Road West; Hayden's Lane; Kelly's 283 Road; Kent's Lane; Martin's Lane; Montry Road; Morry's Hill; O'Brien's Road; Rossiter Lane; School House Road; Shannahan's Turn; Shouthern Shore Highway (Also known as Irish Loop Drive, Main Road or Highway 10, from Shannahan's Turn down Main Road to Harbour Road West); Southside Road; Station Lane; Track Road; Walsh's Lane; and Whelan's Lane. CALVERT: The community of Calvert including Boland's Road; Church Lane; Clar Boland's Road; Deep Cove Road; Drew's Road; Kavanaugh's Road; Church Lane; Clar Boland's Road; Deep Cove Road; Drew's Road; Kavanaugh's Road; Church Lane; Clar Boland's Road; Deep Cove Road; Drew's Road; Church Lane; Clar Boland's Road; Deep Cove Road; Drew's Road; Church Lane; Clar Boland's Road; Deep Cove Road; Drew's Road; Church Lane; Clar Boland's Road; Church Lane; Chu Michael O'Brien's Road; Northside Road; O'Toole's Road; Power's Lane; Reddigan's Road; Rossiter's Road; Shannahan's Lane; Slaughter Pond Road; 194 Southern Shore Highway (Also known as Irish Loop Drive); Southside Road; Steve Kavanaugh's Road; Stone Island Road; and Wilf Boland's Road. FERRYLAND: Baltimore Drive; Bark House Lane; Barney Hill; Bay Ridge Road; Canning's Lane; Eileen Sheppard's Road; Farm Road; Fox Hill; Freshwater Road; Holdsworth Lane; Horse Nap Lane; Kavanagh's Lane (Also known as Bill Kavanagh's Road); Kyle's Road; Lookout Road; Merrymeeting Road; 377 Ocean View Place; Paul's Lane; Pool Road; Quarry Road; Quarry River Road; Reid's Road North; Reid's Road South; Ryan's Lane; Sesk's Road; Sunny Hill; The "Y"; The Downs; The Lookout Road; Valley Road; and Wild Rose Meadows. AQUAFORTE: The Town of Aquaforte including Cemetery Road; Payne's Road; Riverhead Road; Ryan's Road; Southern Shore Highway (Also know as 63 Irish Loop Drive); The Loop Road; and Windsor Hill. PORT KIRWAN: The Town of Port Kirwan including Back Lane; Beach Road; Church Yard; Clear's Cove Road; Fennelly's Lane; Flake Road; Flat Rocks; 49 Folly Road; Main Road (Also known as Port Kirwan Road); Nolander's Lane; Northside Road; Shute Lane; and Yellow Hill Road.

## **ELECTORAL DISTRICT OF FERRYLAND: SUMMARY OF POLLING DIVISIONS** Total number of Polling Divisions in District: 40 Total Number of Registered Electors in District: 10,467 **Boundary Descriptions** Registered Electors FERMEUSE and KINGMAN'S COVE: The Town of Fermeuse including Austin Kenny's Road; Brophy's Road; Company House Road; Curran's Road; Kenny's Lane; Loop Road; Lumley Cove Road (Including Fahey's Personal Care Home); Main Highway; Mealplant Road; NLHC Road; NLHC Road A; 35 237 NLHC Road B; O'Neil's Lane; Oates Road; Port Kirwan Road; Road to Town Building; Ryan's Lane; Walsh's Road; and Wharf Road. The community of Kingman's Cove including Barrett's Road; Brennan's Road; Kingman's Cove Road; and O'Neills Road. RENEWS-CAPPAHAYDEN and BEAR COVE (Southern Shore): The comunity of Cappahayden including Albert Lawlor's Road; Cahill Road; Cletus Dinn's Road; Dump Road; Freshwater Road; Guiney's Road; Murphy's Road Extension; New Line; Old Shoe Cove Road; Old Southern Shore Highway; School House Lane; and Southern Shore Highway (Also known as the Irish Loop Drive or Highway 10). The community of Renews including Agnes Dunne's Road; Back Road; Bavis Road; Bear Cove Point Road; Berrigans Lane; Boggy Lane; Brazil's Lane; Browne's Lane; Chidley's Road; Cross Lane; Farrell's Road; Fortin's Road; Garretts Lane; Goodridges Lane; Harte's Lane; Haves's Lane; Hynes Road; Inside Road; Jackman's Hill; Jerry John-262 son's Road; Johnson's Road; Kane's Lane; Keating Lane; Kingmans Cove Road; Lawlor's Road; Loop Road; Loop Road Extension; Lower Road; Murphy's Road; O'Toole's Road; Old Kingmans Cove Road; Old Southern Shore Road; Pittman's Lane; Power's Lane; Quinn's Road; Reddy's Lane; Roche's Road; Roland Chidley's Road; School Road; Shannahan's Road; Southern Shore Highway (Also known as Irish Loop Drive or Highway 10); Stan Roche's Lane; Station Road; Tina O'Neils; Walter Keating's Road; and Wicken's Lane. The community of Bear Cove. PORTUGAL COVE SOUTH and BISCAY BAY: The Town of Portugal Cove South including Church Road; Coombs Lane; Grace's Road; Harbour Road; Loop Road; Main Road; Molloy's Road; Southern Shore Highway (Also known as Irish Loop Drive); and Ward's Lane. The community of Biscay Bay including 167 Harbour Road; and Southern Shore Highway (Also known as Irish Loop Drive). TREPASSEY: Battery Road; Bernard's Lane; Butler's Lane; Church Avenue; Coarse Hill Road; Corcoran's Lane; Corrigan's Lane; Council Road; Curtis Lane; D.O.T. Subdivision; Dean's Lane; Government Lane; Hackett's Lane; Halleran's Lane; Harbour Drive; Lower Road; Molloy's Lane; Molloy's Road; 38 233 Old Track Road; Park Drive; Park Lane; Phonse's Lane; Pike's Lane; Powell's Head Road; Ryan's Lane; Southern Shore Highway (Also known as Irish Loop Drive); Tank Lane; Tobin's Road; and Walsh's Road. TREPASSEY: Aiden's Lane; Allan's Lane; Bulger's Lane; Company Lane; Cox's Well Road; Cullen's Pond Road; Daniel's Point Road; Dobbin's Lane; Doran's Lane; Fish Plant Road; George's Lane; Gert's Lane; Kennedy's Lane; Low Point Road; Main Road; Martin's Road; Northwest Circle; Northwest 202 Road: Old Northeast Road: Riverside Road: Ronald's Lane: Shoal Point Road: Sutton's Lane: Taylor's Lane: Trepassey Road: and Waddleton's Lane. ST. SHOTTS: The Town of St. Shotts including Farm Hill; Gully Hill Road; and Molloy's Lane. 68 40

ELECTORAL DISTRICT OF FERRYLAND: OFFICIAL RESULTS									
No.	Poll	Eligible Vot	Ballots Counted						
		Revised 2021 List	Number of Swear Ins at the Polls	MURPHY, Paul F. NDP	O'BRIEN, Cheryl LIB	O'DRISCOLL, Loyola PC	Rejected Ballots	Total Ballots	
1	Advance Poll	10,367	0	23	594	592	4	1,213	
2	Special Ballots	10,467	-	193	2,102	2,605	30	4,930	
				216	2,696	3,197	34	6,143	

## **ELECTORAL DISTRICT OF FERRYLAND VOTER TURNOUT RESULTS**

No.	Polling Division	No. of Electors	Advance Polls	Special Ballot Round One	Special Ballot Round Two	Total Voted	Turnout (%)
01	Ferryland	377	4	26	189	219	58.09%
02	Ferryland	154	1	16	81	98	63.64%
03	Ferryland	175	8	9	67	84	48.00%
04	Ferryland	340	40	56	88	184	54.12%
05	Ferryland	237	40	17	68	125	52.74%
06	Ferryland	238	26	16	62	104	43.70%
07	Ferryland	331	34	28	81	143	43.20%
08	Ferryland	230	21	31	64	116	50.43%
09	Ferryland	241	19	26	78	123	51.04%
10	Ferryland	261	29	38	57	124	47.51%
11	Ferryland	301	44	24	85	153	50.83%
12	Ferryland	316	41	30	109	180	56.96%
13	Ferryland	281	31	15	99	145	51.60%
14	Ferryland	341	40	18	113	171	50.15%
15	Ferryland	297	35	34	82	151	50.84%
16	Ferryland	258	30	26	105	161	62.40%
17	Ferryland	357	54	41	100	195	54.62%
18	Ferryland	292	35	20	91	146	50.00%
19	Ferryland	293	41	21	124	186	63.48%
20	Ferryland	376	69	33	190	292	77.66%
21	Ferryland	322	43	34	140	217	67.39%
22	Ferryland	347	50	34	182	266	76.66%
23	Ferryland	443	59	46	187	292	65.91%
24	Ferryland	388	51	69	118	238	61.34%
25	Ferryland	400	80	27	135	242	60.50%
26	Ferryland	227	24	23	100	147	64.76%

### **ELECTORAL DISTRICT OF FERRYLAND VOTER TURNOUT RESULTS** Special Ballot No. of Advance Special Ballot **Polling Division** Turnout (%) Total Voted Electors Polls Round One Round Two Ferryland 61.70% Ferryland 62.40% Ferryland 72.51% Ferryland 77.85% Ferryland 70.47% Ferryland 70.91% Ferryland 76.92% Ferryland 57.45% Ferryland 62.20% Ferryland 62.77%

Ferryland

Ferryland

Ferryland

Ferryland

43.31%

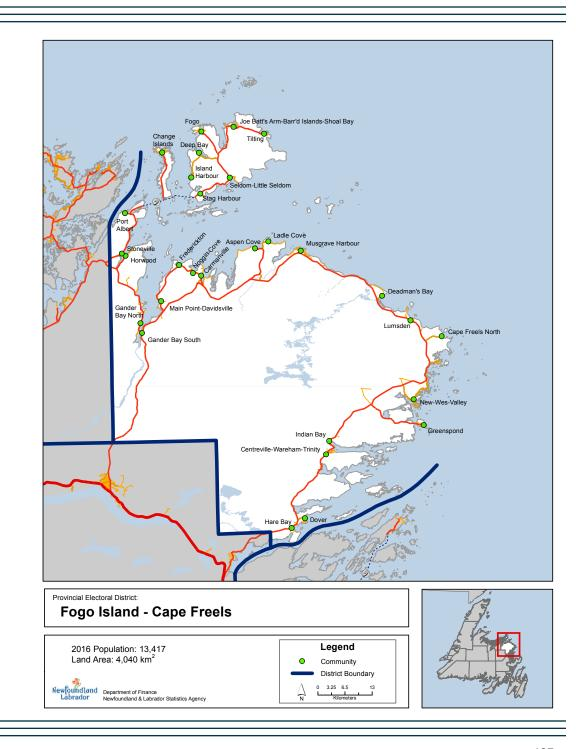
50.63%

50.45%

62.50%

POLLING DIVISION
RECAPITULATION OF VOTES
FOR THE ELECTORAL DISTRICT OF
FOGO ISLAND - CAPE FREELS

February 13, 2021 Provincial General Election



# **ELECTORAL DISTRICT OF FOGO ISLAND - CAPE FREELS : SUMMARY OF POLLING DIVISIONS**

	Total Number of Registered Electors in District: 10,132						
Poll	Boundary Descriptions						
1	CAPE FREELS NORTH: The community of Cape Freels North including Beach Cove; Bell Road; Cape Freels Road; Jim Pond's Place; Main Street; and Northern Cove Road.	102					
2	CENTREVILLE-WAREHAM-TRINITY (Centreville): Abbott Road; Memory Lane; Pickett Avenue; Spencer Road; and St. Barnabas Drive.	172					
3	CENTREVILLE-WAREHAM-TRINITY (Centreville): Bayview Heights; Beach Lane; Fair Crescent; Hunt's Lane; Lodge Lane; Memory Lane; J.W. Pickersgill Boulevard (even and odd numbers 302 to 469); Penney's Lane; Ponds Lane; and Smallwood Drive.	192					
4	DOVER: Fault Drive (even numbers 54 to 258, odd numbers 49 to 241); Hilltop Lane; Old Mill Road; Ridge Lane; Seashore Lane; Sunset Lane; and Tickle Lane.	247					
5	DOVER: A. Frank Willis Drive; Beach Lane; Church Lane; Collins Lane; Cove Road; Fault Drive (even numbers 2 to 48, odd numbers 17 to 47); Keats Lane; Lodge Lane; Oram's Lane; Park Lane; and Wellington Road.	225					
6	HARE BAY: Ferris Lane; House's Lane; Job's Lane; Job's Lane Extension; Main Street (even and odd numbers 4 to 147); Marine Drive; Memorial Drive; Portage Lane; Rogers Road; and Spencer's Lane.	226					
7	HARE BAY: Aspen Grove Road; Bayview Heights; Brown's Lane; Davis Lane; Glover's Lane; Greensdown Lane; Grouse Avenue; Hillcrest Lane; Hillcrest Road; Hillview Road; Oceanview Road; Parkwood Drive; Parson's Lane; Pentecostal Road; Saunder's Lane; Sunrise Lane; and Taylor's Lane.	227					
8	HARE BAY: Ansteys Road; Brookside Drive; Collett Drive; Dover Access Road; Main Street (even and odd numbers 148 to 297); Parkwood Drive; and Ross's Lane.	233					
9	CENTREVILLE-WAREHAM-TRINITY (TRINITY,Bonavista Bay): The community of Trinity including Aspen Grove Road; Balsom Lane; Beechwood Hill; Birchy Lane; Central High Street; Cherry Lane; Chestnut Street; Elmwood Place; J.W. Pickersgill Boulevard; Juniper Lane; Mahogany Place; Maple Leaf Drive; Memory Heights; Old Mill Road; Palmtree Road; Pine Bud Avenue; Pioneer Place; Popular Lane; Skirmish Road; Spruce Bud Lane; St. Alban's Avenue; St. Alban's Avenue Extension; Sycamore Street; and Willow Street.	258					
10	CENTREVILLE-WAREHAM-TRINITY (WAREHAM): The community of Wareham including Bayview Heights Extension; Birchview Heights; Bungay's Lane; Button's Lane; Eula Place; Evergreen Avenue; Fair Crescent; J.W. Pickersgill Boulevard; Maple Road; Matthew's Lane; Silver Island Point; Spurrell's Lane; and William's Lookout.	263					
11	INDIAN BAY: The Town of Indian Bay including Country Road; Cove Road; Loop Highway; Main Road; Marsh Road; Martin's Avenue; Municipal Crescent; and Park Avenue.	142					
12	GREENSPOND: The Town of Greenspond including Barrow's Lane; Blackwood's Drive; Church Crescent; Country Lane; English Harbour Road; Greenspond Road; High Road; Main Street (also known as Harbour Road); Meadus Lane; Parson's Lane; Pond Head Heights; Puffin Island; Sainsbury Lane; Shallop Cove Road; Ship Island Lane; Soup's Lane; Wick's Lane; and Wing's Island Road.	242					

### **ELECTORAL DISTRICT OF FOGO ISLAND - CAPE FREELS: SUMMARY OF POLLING DIVISIONS** Total number of Polling Divisions in District: 50 Total Number of Registered Electors in District: 10,132 **Boundary Descriptions** Registered Poll Electors NEW-WES-VALLEY (VALLEYFIELD): The Community of Valleyfield including Beothic Place; Beothic Road; Burry's Lane; Esau Spurrells Lane; Green's 302 13 Lane; Humphries Lane; Main Street (odd and even numbers 1 to 217); Sturge's Lane; Vincent's Lane; Welcher's Lane; and White's Lane. POOLS ISLAND: The community of Pools Island including Franks Road; Hounsells Road; Hoyles Road; Knees Road; Main Street; Pools Island Road; 14 130 Rodgers Road; Starkes Road; and Tom Sheppards Lane. BADGER'S QUAY: Carters Lane; Crosses Road; King's Lane; Maidments Lane; Main street (even numbers 218 to 236, odd numbers 219 to 241 includ-15 ing Brookfield Bonnew Health Care Centre and Seniors Lodge, 224 Main Street); Moores Lane; Ponds Lane; Post Office Road; Quay Road (even and 272 odd numbers 70 to 155A); Sam Sturges Lane; South West Island Road; Spurrells Lane; Steward Whites Lane; and Wicks Lane. BADGER'S QUAY: Dykes Lane; Elementary School Road; Hermit Cove Road; Quay Road (even and odd numbers 2 to 68); Safe Harbour Square; Seaview 16 179 Crescent; Seaview Crescent Extension; and Sheppards Lane. BROOKFIELD: The community of Brookfield including Brookfield Road; and Brookfield Road West; Island Road; and Main Road (Odd numbers 3 to 119 17 126 the Y.K. Jeon Kittiwake Health Care Centre. 57 Main Street, even numbers 6 to 136). WESLEYVILLE: Bennett Drive; Island View Avenue; Main Street (odd numbers 155 to 355, even numbers 156 to 346); Marine Drive West; National 182 Road; Ocean View Avenue; Pond Road; and Winsor's Lane. WESLEYVILLE: Main Street (odd numbers 357 to 515, even numbers 348 to 576 including Otterbury Manor, 484 Main Street); Memorial Drive; Mill 19 192 Drive; Tuff Square; Valley Road; and William Street. POUND COVE and TEMPLEMAN: The community of Pound Cove including Black Duck Lane; Brook Avenue; Circular Road; Hounsells Lane; Keans Road; 151 Loop Highway; St. Marys Avenue; and Water Street. The community of Templeman including Howells Road; and Route 320. NEW-WES-VALLEY (NEWTOWN): The community of Newtown including Blackmores Lane; Canon Lane; Central Lane; Church Lane; East Drive; Harbourview Lane; Heritage Lane; Hunters Lane; Island View Lane; Main Street; Marine Drive East; Premier Avenue; Roebothams Road; Sandy Beach 226 Avenue; School Crescent; Sea Lane; Sunrise Lane; West Drive; and Willow Lane. LUMSDEN: The town of Lumsden including Atlantic Drive; Beach Road; Brandy Cove Road; Centennial Road; Forest Road; Goodyear Place; Junction Road; Lumsden Head; Lumsden North Road; Main Street; Marine Drive; Meeting House Road; Memorial Drive; Middle Hill Road; Queen's Head Road; 380 Twin Road; and Valley Road. DEADMAN'S BAY: The community of Deadman's Bay including Arch's Lane; Eldon's Lane; Loop Road; and Main Street. 116 MUSGRAVE HARBOUR: Abbott Drive; Banting Street; Bishop's Road; Blackberry Drive; Canning's Lane; Dogberry Road; George's Lane; Harbourview Drive; Highway Avenue (odd numbers 149 to 271, even numbers 214 to 244 including Hillcrest Manor, 151 Highway Avenue); Hillview Street; Juniper 258

Lane; Main Street (even and odd numbers 250 to 289); Maple Place; Marble Lane; Marshview Road; Musgrave Heights; Newfoundland Drive; Nova

Lane; Pine Grove Road; Poplar Road; Roger's Lane; Seaview Drive; Well Road; Wheeler's Place; and Willowdale Road.

# **ELECTORAL DISTRICT OF FOGO ISLAND - CAPE FREELS : SUMMARY OF POLLING DIVISIONS**

Total Number of Registered Electors in District: 10,132						
Poll	Boundary Descriptions	Registered Electors				
25	MUSGRAVE HARBOUR: Balsom Lane; Barrick's Road; Cherry Road; Citadel Drive; Dyke's Avenue; Elm Avenue; Highway Drive; Island View Lane; Lady Peace Avenue; Main Street (even and odd numbers 290 to 620); Marine Drive; Muddy Point Lane; Old Brook Crescent; Persian Road; Sea Gull Lane; Seaside Lane; Surf Avenue; Union Road and Wesley Place.	249				
26	MUSGRAVE HARBOUR: Atlantic Drive; Burt's Drive; Canada Drive; Eli's Lane; Flynn's Place; Green Point Road; Harry's Lane; Highway Avenue (even numbers 58 to 102, odd numbers 63 to 69, even numbers 188 to 206); Main Street (odd and even numbers 1 to 249); Mariner Lane; Muddy Shag Place; Ocean View Lane; Smith's Ridge; and Tower Road.	250				
27	ASPEN COVE: The community of Aspen Cove including Aspen Main (odd and even numbers 1 to 61); Birch Street; Branch Road; Fogo View Drive; Juniper Street; Maple Street; Pine Street; Spruce Street; and Willow Street.	152				
28	LADLE COVE: The community of Ladle Cove.	67				
29	CARMANVILLE: Army Road; Main Street (odd and even numbers 144 to 312, from the intersections of Gander Bay Highway to Howell's Avenue); and Main Street South.	273				
30	CARMANVILLE: Burry's Lane; Council Loop Road; Gander Bay Road (odd and even numbers 101 to 350); Howell's Avenue (including Carmanville Terrace, 8 Howell's Avenue); and Main Street (odd and even numbers 1 to 143 including Harbour View Apartments, 118 Main Street and odd and even numbers 316 to 404, from the intersections of Howell's Avenue to Fredrickton Road); Noggin Cove Road; and Tower Road.	266				
31	NOGGIN COVE: The community of Noggin Cove including Bayview Lane; Bob's Cove Road; Main Street (the portion of Main Street from the intersections of Fredrickton Road to the town boundary, also known as Noggin Cove Road); Nor'west Bottom Road; and Outer Ring Road.	187				
32	FREDERICKTON : The community of Frederickton including Hancott's Lane.	175				
33	DAVIDSVILLE and MAIN POINT: The community of Davidsville including Cecil's Road; Church Road; Church Road Extension; Main Street; and Simms Loop. The community of Main Point including Forest Grove Road; Harvey's Lane; Highway 332; Main Street; and Point Road.	236				
34	GEORGE'S POINT and HARRIS POINT: The community of George's Point including Bayview Place; Blake's Lane; Brown's Cove Road; Causeway Street; Hodder's Road; Main Street (including Gander Bay Retirement Home, 9 Main Street); Riverloop Crescent; and Torraville's Lane. The community of Harris Point including Harris Point Road.	320				
35	CLARKE'S HEAD and WINGS POINT: The community of Clarke's Head including Alder Lane; Birch Road; Main Street; Maple Lane; Mill Road; Pine Crescent; River Road; and Wharf Road. The community of Wings Point including Coate's Lane; Main Street; Snow's Lane; Spruce Crescent; and Wing's Point Road.	330				
36	VICTORIA COVE and RODGERS COVE: The community of Victoria Cove including Aspen Road; Cherry Lane; Church Road; Main Street; Side Lane and Tibby's Cove Road; The community of Rodgers Cove including Charles Cove Road; Main Street; and Rodgers Cove Road.	205				
37	HORWOOD: The community of Horwood including Blakey's Point; Cemetery Road; Garden Cove Point; Old Mill Road; Purchase Lane; and Main Street.	196				
	1					

## **ELECTORAL DISTRICT OF FOGO ISLAND - CAPE FREELS: SUMMARY OF POLLING DIVISIONS** Total number of Polling Divisions in District: 50 Total Number of Registered Electors in District: 10,132 **Boundary Descriptions** Registered Electors STONEVILLE: The community of Stoneville including Church Road; Harbour View Road; Main Street; Pleasantview Drive; Ridge Road; Seaview Lane; 204 38 and Tulks Road. PORT ALBERT: The community of Port Albert including Highway 335.; and Main Street. 50 CHANGE ISLANDS: The Town of Change Islands including Aspel's Cove Road; Chaffey Lane; Codrick's Cove Road (also know as Cove Road); Diamond Point Road; Fox Head Cove Road; Foxy Cove Road; Granfer's Cove Road; LeDrew's Lane; M. Whites Road; Main Road; Morey's Harbour Road; North 193 Tickle Road; Parsons Lane; Peckford's Lane; Seal Harbour Lane; Seal Harbour Road; Skinner's Harbour North; Skinner's Harbour Main Road; Taylor's Point Road; Tickle Point Road; and Turn Path Road. STAG HARBOUR: The community of Stag Harbour including Collins Road; Man of War Cove Road; and Stag Harbour Hill Road. 109 LITTLE SELDOM - SELDOM: The town of Little Seldom - Little Seldom including Anthony's Lane; Bullies' Cove Pond Road; Burnt Point Road; Fire Hall 296 Road; Green's Lane; Harbour Drive; Main Street; Rowe's Lane; Valley Road; and Wild Cove Road. Seldom: Neck Road; and Penney Lane. SHOAL BAY, FOGO ISLAND CENTRE and BARR'D ISLANDS: The community of Shoal Bay including Godwin's Lane; Herring Cove Road; Main Road (also known as Route 334) and Mercer Memorial Drive. The town of Fogo Island Centre including Centre Island Road North; Centre Island Road South; 141 Fogo Island Health Centre; and Main Road. The community of Barr'd Islands including Cove Road; Hewitt's Point Road; Keat's Road; Little Harbour Road; and Main Road (also known as Route 334). JOE BATT'S ARM: Brett's Road; Brown's Road; Brown's Point Road; Church Road; Emberley's Lane; Freake's Lane; Godwin's Road; Jacob's Lane; Jacob's 174 Road; Meaney's Road; Penton's Lane; Penton's Road; Road to Tilting; School Road; Tobin's Lane; and Town Hall Road. 220 JOE BATT'S ARM: Southside Road; and Main Road. TILTING: The town of Tilting including Bunker Hill Road; Farm Road; Foley's Lane; Green's Point; Hall Road; Kelly's Island Road; Main Street (also 153 known as Route 334); Oliver's Cove Head Road; and Post Office Lane; and Sandy Cove Road. FOGO: Baker's Road; Blandford's Road; Bryan's Road; Country Road (including Harbour View Apartments); Earle's Lane; Freake's Lane; Garrison Road; Humphrey's Lane; Little Harbour Road; Mercer Memorial Drive; Mercer's Place; Miller's Road; Oake's Lane; Pickett's Road; Pickett's Road Extension; 243 Reid's Road; Sargent's Cove Road; Silver Street; Squid Jigging Road; and Walbourne's Road. 216 48 FOGO: Main Street; North Shore Road (including Riverhead Manor, 2 to 6 North Shore Road). 81 DEEP BAY: The community of Deep Bay including Cole's Point Road; Fox's Cove Point Road; Main Road; Nippard's Lane; and Town Hall Road. ISLAND HARBOUR: The community of Island Harbour including Aaron's Way; Bailey's Road; Ford's Lane; Harbourview Drive; Lynch's Lane; and Payne's

50

Harbour Road.

103

ELECTORAL DISTRICT OF FOGO ISLAND - CAPE FREELS: OFFICIAL RESULTS									
No.	Poll	Eligible Voters Ballots Counted							
		Revised 2021 List	Number of Swear Ins at the Polls	BRAGG, Derrick LIB	COLLINS, Sue PC	GILL, Jim NDP	Rejected Ballots	Total Ballots	
1	Advance Poll	10,135	0	295	130	17	0	442	
2	Special Ballots	10,132	-	2,216	1,377	78	15	3,686	
				2,511	1,507	95	15	4,128	

## **ELECTORAL DISTRICT OF FOGO ISLAND - CAPE FREELS VOTER TURNOUT RESULTS**

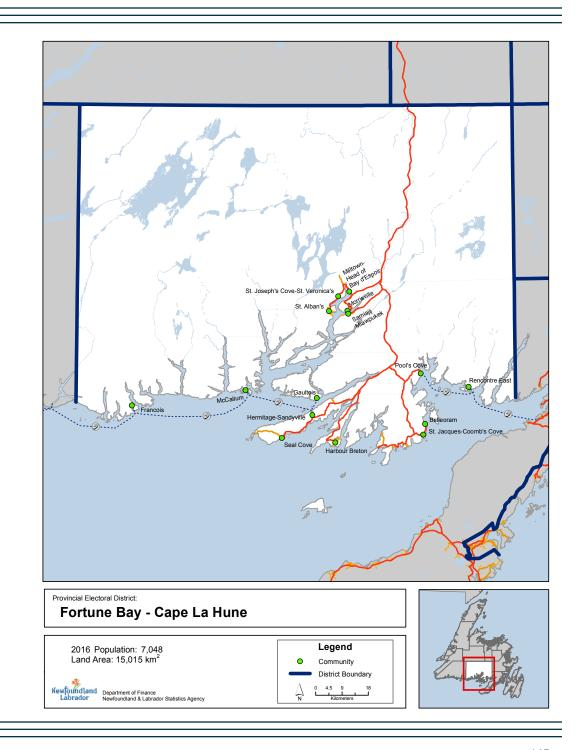
No.	Polling Division	No. of Electors	Advance Polls	Special Ballot Round One	Special Ballot Round Two	Total Voted	Turnout (%)
01	Fogo Island - Cape Freels	102	3	4	48	55	53.92%
02	Fogo Island - Cape Freels	186	0	13	84	97	52.15%
03	Fogo Island - Cape Freels	219	0	16	106	122	55.71%
04	Fogo Island - Cape Freels	248	0	17	86	103	41.53%
05	Fogo Island - Cape Freels	236	0	6	70	76	32.20%
06	Fogo Island - Cape Freels	240	0	12	127	139	57.92%
07	Fogo Island - Cape Freels	238	4	10	130	144	60.50%
08	Fogo Island - Cape Freels	250	0	12	125	137	54.80%
09	Fogo Island - Cape Freels	272	0	9	117	126	46.32%
10	Fogo Island - Cape Freels	259	2	9	109	120	46.33%
11	Fogo Island - Cape Freels	143	1	5	53	59	41.26%
12	Fogo Island - Cape Freels	250	7	13	173	193	77.20%
13	Fogo Island - Cape Freels	336	36	10	123	169	50.30%
14	Fogo Island - Cape Freels	131	17	1	38	56	42.75%
15	Fogo Island - Cape Freels	270	18	19	95	132	48.89%
16	Fogo Island - Cape Freels	183	17	6	65	88	48.09%
17	Fogo Island - Cape Freels	124	13	2	46	61	49.19%
18	Fogo Island - Cape Freels	186	40	5	53	98	52.69%
19	Fogo Island - Cape Freels	189	38	19	41	98	51.85%
20	Fogo Island - Cape Freels	143	30	6	43	79	55.24%
21	Fogo Island - Cape Freels	222	17	3	86	106	47.75%
22	Fogo Island - Cape Freels	395	8	6	210	224	56.71%
23	Fogo Island - Cape Freels	122	1	1	30	32	26.23%
24	Fogo Island - Cape Freels	267	3	11	74	88	32.96%
25	Fogo Island - Cape Freels	252	4	9	63	76	30.16%
26	Fogo Island - Cape Freels	258	2	4	88	94	36.43%

## **ELECTORAL DISTRICT OF FOGO ISLAND - CAPE FREELS VOTER TURNOUT RESULTS**

No.	Polling Division	No. of Electors	Advance Polls	Special Ballot Round One	Special Ballot Round Two	Total Voted	Turnout (%)
27	Fogo Island - Cape Freels	157	0	22	31	53	33.76%
28	Fogo Island - Cape Freels	68	1	7	10	18	26.47%
29	Fogo Island - Cape Freels	276	31	0	49	80	28.99%
30	Fogo Island - Cape Freels	269	24	16	75	115	42.75%
31	Fogo Island - Cape Freels	185	7	4	29	40	21.62%
32	Fogo Island - Cape Freels	173	5	3	46	54	31.21%
33	Fogo Island - Cape Freels	238	1	4	43	48	20.17%
34	Fogo Island - Cape Freels	326	2	18	94	114	34.97%
35	Fogo Island - Cape Freels	342	0	4	119	123	35.96%
36	Fogo Island - Cape Freels	219	0	2	75	77	35.16%
37	Fogo Island - Cape Freels	204	0	0	27	27	13.24%
38	Fogo Island - Cape Freels	210	0	2	67	69	32.86%
39	Fogo Island - Cape Freels	50	0	0	10	10	20.00%
40	Fogo Island - Cape Freels	190	31	3	48	82	43.16%
41	Fogo Island - Cape Freels	109	5	2	29	36	33.03%
42	Fogo Island - Cape Freels	295	16	1	104	121	41.02%
43	Fogo Island - Cape Freels	147	11	1	39	51	34.69%
44	Fogo Island - Cape Freels	184	11	1	75	87	47.28%
45	Fogo Island - Cape Freels	228	6	3	70	79	34.65%
46	Fogo Island - Cape Freels	154	6	5	80	91	59.09%
47	Fogo Island - Cape Freels	253	8	8	80	96	37.94%
48	Fogo Island - Cape Freels	217	5	20	59	84	38.71%
49	Fogo Island - Cape Freels	80	2	1	16	19	23.75%
50	Fogo Island - Cape Freels	103	10	1	26	37	35.92%

POLLING DIVISION
RECAPITULATION OF VOTES
FOR THE ELECTORAL DISTRICT OF
FORTUNE BAY - CAPE LA HUNE

February 13, 2021 Provincial General Election



# **ELECTORAL DISTRICT OF FORTUNE BAY - CAPE LA HUNE: SUMMARY OF POLLING DIVISIONS**

Total number of Polling Divisions in District: 25

Total Number of Registered Electors in District: 5,385						
Poll	Boundary Descriptions	Registered Electors				
1	RENCONTRE EAST: The Town of Rencontre East including Harbour Drive; High Street; Hill Street; Main Street; Office Road; and Water Street.	97				
2	POOL'S COVE: The Town of Pool's Cove including Bayview Drive; Church Lane; Coastal Wharf Road; Harbour Drive; Hilltop Crescent; Marshall's Drive; Marshe's Lane; McDermott Drive; McDermott Lane; Meadow-Brook Road; Oceanview Drive; Old Turnip Cove Road; Turnip Cove Road; and Valley Road.	132				
3	BELLEORAM: The Town of Belleoram including Bayview Drive; Lodge Lane; Main Street; McCuish's Lane; Pool's Lane; School Lane; Spencer's Lane; and Water Street.	259				
4	ST. JACQUES: The town of St. Jacques including Barachois Drive; Belleoram Road; East Point Drive; McCarthy's Lane; and Whelan's Lane.	90				
5	ENGLISH HARBOUR WEST and MOSE AMBROSE: The town of English Harbour West including Bishop's Lane; Eastern Point Road; Evan's Road; Harbour Drive; Keeping's Lane; Main Street; Price's Lane; Ridgley's Lane; School Road; Well's Lane; West Point Road; and West Point Road Extension. The town of Mose Ambrose including Bullen's Lane; Bungay's Lane; Clinic Lane; English Harbour West Road; Main Highway; Ocean Drive; West Point Road; Yarn's Lane; Yarn Point Road; and Yarn's Lane Extension.	196				
6	BOXEY, COOMB'S COVE, and WRECK COVE: The town of Boxey including Bayview Road; Blagdon's Lane; Brook Road; Miles Lane; Ocean Drive; Pond Road; Sandbanks Road; and Stage Road. The town of Coomb's Cove including Blagdon's Lane; Church Lane; Fiander's Lane; Shag Rock Drive; and Vallis Road. The town of Wreck Cove including Beach Pond Drive; Cox's Lane; and Seaside Drive.	132				
7	SEAL COVE (Fortune Bay): The Town of Seal Cove including Breakwater Road; Bungay's Lane; Church Road; Circular Road; Derek's Road; Forsey's Road; Gerald's Lane; Gilbert's Lane; Harris Lane; Langdon's Lane; Loop Road; Loveless Lane; Main Street; Meade's Lane; Old Lodge Road; Pass Island Road; Route 364; Seaside Lane; Wharf Road; and Wilson's Lane.	202				
8	MCCALLUM: The community of McCallum including Church Road; Hill Road; Main Road; School Road; Shore Road; and Wharf Road.	53				
9	GAULTOIS: The Town of Gaultois including Main Road.	127				
10	SANDYVILLE and HERMITAGE: The town of Sandyville including Main Road. The town of Hermitage including Bayview Road; Boy's Road; Crewe's Road; Engram's Road; Harbour Road; Harbour View Road; Harris Road; Hillview Road; Knob Lane; Lewis's Road; Loop Road; Main Road; Newtown Road; Plant Road; Pointe Road; Pond Road; Rose's Lane; School Road; and Spruce Avenue.	363				
11	HARBOUR BRETON: Bay d'Leau Drive (odd and even numbers 3 to 72); Beaver Pond Road; Canada Drive; Connaigre Road; Gorman Place; Jersey Avenue; Little Bay Place; and Sagona Place.	281				
12	HARBOUR BRETON: Church Hill Road; Coady's Lane; Harbour Drive; Jensen's Lane; Keepings Point; Lydia's Lane; North Hill Place; North Side Place; Rose Place; Skinner's Lane; and Stewart's Lane.	183				
13	HARBOUR BRETON: Knob Road; and Main Road North.	249				

#### **ELECTORAL DISTRICT OF FORTUNE BAY - CAPE LA HUNE: SUMMARY OF POLLING DIVISIONS** Total number of Polling Divisions in District: 25 Total Number of Registered Electors in District: 5,385 Registered **Boundary Descriptions** Electors HARBOUR BRETON: Alexander Avenue (including Connaigre Peninsula Health Centre, 1 Alexander Avenue); Causeway Drive; Elliott Drive; Hearn's 203 14 Point Road; Magistrate's Hill Road; Man O War Road; Martin Place; Newman's Look Out; Rocky Point Road; and South Side Drive. HARBOUR BRETON: Bay d'Leau Drive (odd and even numbers 73 to 138); Bay View Road; Brenton Road; Brunette Drive; Brunette Place; Grole Lane; 301 Mulberry Crescent; Old Farm Road; South Extension Avenue; Spencer's Brook Road; Tibbo Crescent; and Witch Hazel Hill (also known as Back Arm). CONNE RIVER (SAMIAJJ): From the beginning of the community of Samiajj as far West as Southwest Brook including Ami Awti; Barrens Lane; Bayview Heights; Bernard's Road; Ceremonial Road; Conne River Road; Drakes Lane; Geodo Lane; Halfways East; Ika'taqn Awti; Kolpitt Awti; Mcdonalds Road; 304 Medicine Wheel Road; Miawpukek Drive (all residences east of Strides Lane); Muim Awti; Stride's Lane; Walipot Awti; and Winterhouse Road. CONNE RIVER (MIAWPUKEK): From Southwest Brook to Burnt Woods including Miawpukek Drive (all residences west of Strides Lane); Benoits Lane; Brancets Point; Burkes Lane; Burnt Woods Awti; Drews Lane; Graveyard Awti; Hinks Cove Road; Joes Lane; John's Lane; Miawpukek Drive (all resi-317 dences west of Strides Lane); Qualipu Road; Southwest Brook Road; St Anneway Awti; Wigwam Road; and Burnt Woods Awti. MILLTOWN-HEAD OF BAY D'ESPOIR: The community of Milltown including Acres Trailer Court; Ball's Lane; Buffett's Lane; Crant's Lane; Forest Road; Kelly's Point Road; Kendall's Hill Road; King's Road; King's Hill Road; Lake's Road; Lee's Lane; Legion Road; Lions Club Road; Lower Town Site Road; 390 Main Street; Piercey's Crescent; Pushthrough Road; Robert's Lane; and Wharf Road. MORRISVILLE: The Town of Morrisville including Church Road; Garbage Pit Road; Hill Road; Loop Road; Main Street; Morrisville Road; and Valley 88 19 Road. MILLTOWN-HEAD OF BAY D'ESPOIR: The community of Head Bay d' Espoir including Bayview Heights; Cokes' Lane; Cox's Lane; Crant's Road; Cribb's Branch; Fudge's Crescent; Head Bay d'Espoir Highway; Kearley's Lane; Kearley's Road; Kendall's Road; Lee's Lane; Lee's Road; Northcott's Road; Post 252 Office Road; Sutton's Lane; Sutton's Road; Robert's Lane; and Willmott's Crescent. ST. VERONICA'S and ST. JOSEPHS COVE: The community of St. Veronica's. The community of St. Josephs Cove. 104 21 ST. ALBAN'S: Bayview Drive; Benoit's Lane; Church Street; Forest Road; Harbour Drive; Long Path Road; Oceanview Drive; Queen Street; Ruston Av-22 365 enue; School Road; Shallow Bay Drive; Snook's Lane; Valley Lane; Valor Place; Victoria Street; and Voyce Cove Road. ST. AI BAN'S: Main Street. 316 ST. ALBAN'S: Beachside Drive; Caribou Road; Circular Road; Collier's Lane; Cormier Avenue; Cox's Lane; Farrell's Lane; Gully Road; Harbour View Drive; Hill Street; Hillside Drive; Hoskins Lane; Howse Lane; Jack House Lane; Kalmia Place; Marine Drive; Meadow Place; Organ's Lane; Popular Place; 308 Rabbit Town Road; Ridge Road; Ridgeview Road; Summit Drive; Tower Road; Walsh's Lane; Wharf Lane; and Willcott's Lane. FRANCOIS: The community of Francois including Church Street; Clyde's Lane; Cove Road; First Branch Road; Friar Road; Lower Main Street; Main 73 Street; Upper Branch Road; and Upper Main Street.

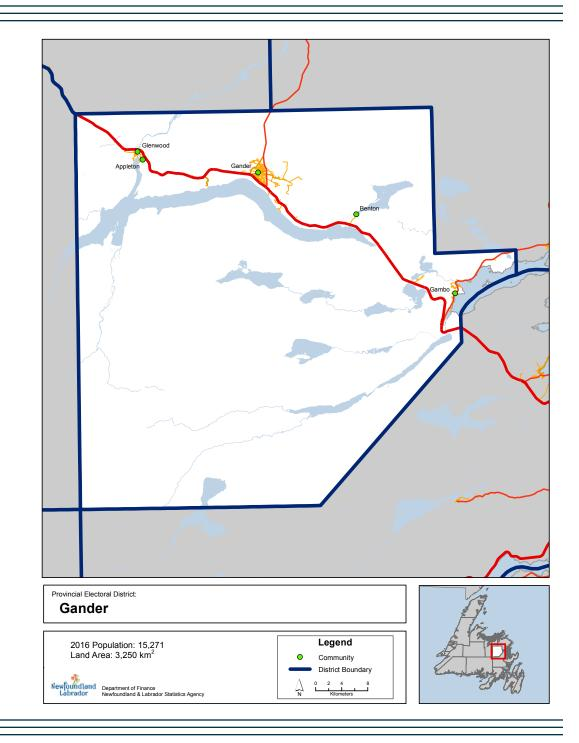
	ELECTORAL DISTRICT OF FORTUNE BAY - CAPE LA HUNE: OFFICIAL RESULTS											
No.	Poll	Eligible Vot	Eligible Voters Ballots Counted									
		Revised 2021 List	Number of Swear Ins at the Polls	JOE, Noel NDP	LOVELESS, Elvis LIB	WALSH, Charlene PC	Rejected Ballots	Total Ballots				
1	Advance Poll	5,360	0	8	172	51	0	231				
2	Special Ballots	5,385	-	81	1,696	730	8	2,515				
				89	1,868	781	8	2,746				

## **ELECTORAL DISTRICT OF FORTUNE BAY - CAPE LA HUNE VOTER TURNOUT RESULTS**

No.	Polling Division	No. of Electors	Advance Polls	Special Ballot Round One	Special Ballot Round Two	Total Voted	Turnout (%)
01	Fortune Bay - Cape La Hune	99	0	2	34	36	36.36%
02	Fortune Bay - Cape La Hune	144	0	3	80	83	57.64%
03	Fortune Bay - Cape La Hune	263	0	2	81	83	31.56%
04	Fortune Bay - Cape La Hune	91	0	4	19	23	25.27%
05	Fortune Bay - Cape La Hune	203	0	8	92	100	49.26%
06	Fortune Bay - Cape La Hune	134	0	7	65	72	53.73%
07	Fortune Bay - Cape La Hune	206	0	19	146	165	80.10%
08	Fortune Bay - Cape La Hune	56	0	2	24	26	46.43%
09	Fortune Bay - Cape La Hune	125	0	5	52	57	45.60%
10	Fortune Bay - Cape La Hune	374	3	26	231	260	69.52%
11	Fortune Bay - Cape La Hune	294	27	23	135	185	62.93%
12	Fortune Bay - Cape La Hune	182	17	19	88	124	68.13%
13	Fortune Bay - Cape La Hune	251	22	18	88	128	51.00%
14	Fortune Bay - Cape La Hune	209	14	15	78	107	51.20%
15	Fortune Bay - Cape La Hune	321	29	41	167	237	73.83%
16	Fortune Bay - Cape La Hune	326	5	6	77	88	26.99%
17	Fortune Bay - Cape La Hune	315	2	6	44	52	16.51%
18	Fortune Bay - Cape La Hune	405	50	36	149	235	58.02%
19	Fortune Bay - Cape La Hune	92	3	0	44	47	51.09%
20	Fortune Bay - Cape La Hune	253	44	20	73	137	54.15%
21	Fortune Bay - Cape La Hune	96	1	28	24	53	55.21%
22	Fortune Bay - Cape La Hune	378	6	75	161	242	64.02%
23	Fortune Bay - Cape La Hune	331	2	63	136	201	60.73%
24	Fortune Bay - Cape La Hune	319	5	44	129	178	55.80%
25	Fortune Bay - Cape La Hune	70	0	8	41	49	70.00%

# POLLING DIVISION RECAPITULATION OF VOTES FOR THE ELECTORAL DISTRICT OF GANDER

February 13, 2021 Provincial General Election



#### **ELECTORAL DISTRICT OF GANDER: SUMMARY OF POLLING DIVISIONS** Total number of Polling Divisions in District: 35 Total Number of Registered Electors in District: 9,935 **Boundary Descriptions** Registered Electors GAMBO: J.R. Smallwood Boulevard (odd and even numbers 451 to 659); James Street; Mitchells Point; Route 320 North; and Seaview Terrace; and 274 1 Stephens Road. GAMBO: Bayview Road; Birchy Road; Church Road; Clearview Drive; Crosses Street; George Street; Henry Street; Highland Drive; J.R. Smallwood Boulevard (odd and even numbers 437 to 450); Job Street; Park Road; Pine Tree Road; Sandy Road; Sunset Place; Valley Road; Victoria Drive; and Walter's 320 Lane. GAMBO: Balsom Street; Beothuck Crescent; Bonaventure Avenue; Cabot Road; Centennial Road; Freshwater Road; J.R. Smallwood Boulevard (even 247 and odd numbers 332-436): Jacob's Lane: Marine Drive: Mill Road: and Normans Road. GAMBO: Forest Road; Hollands Road; J.R. Smallwood Boulevard (even and odd numbers 190 to 331); O'Reilly Street; and Paul's Hill (also known as 273 Donovans Road); and Saunders Road. GAMBO: Alderwood Lane; Butt's Pond (Cabin area including Juniper, Golden Alder and Spruce Grove); Carolina Road; Gambo Pond (Cabin Area); Gambo Pond Road (formerly Mint Brook Road); J.R. Smallwood Boulevard (odd and even numbers 1 to 189); Lakeside Drive; Lanes Road; Monchy 299 Road; Monchy Road Extension; Moss's Farm; Murphy Lane; Neptune Road; Patrick's Lane; Pioneer Street; Red Fox Lane (Cabin Area); Riverview Drive (including Orams Emmanuel Manor, 1 Riverview Drive); Smith's Road; Square Pond (Cabin area); Station Road and Trans-Canada Highway. 148 BENTON: The community of Benton including Kings Road; Mill Road; Ponds Road (also known as Bounds Road); and Station Road. 273 GANDER: Bristol Place; Curtiss Avenue; Gray Avenue; and Towers Avenue. 247 GANDER: Brown Crescent; Conrad Place; Grieve Crescent; Pattison Place; Robertson Avenue; and Viscount Crescent. GANDER: Airport Boulevard (including Lakeside Homes, 95 Airport Boulevard); Fitzmaurice Road; and Memorial Drive (Golden Legion Manor Apart-330 ments, 44 to 46 Memorial Drive). GANDER: Bachman Place; Bennett Drive (Excluding Mapleville Apartments, 127 Bennett Drive; Pinetree Apartments, 129 Bennett Drive; B & B Apartments, 131 Bennett Drive; and Park Place Apartments, Building numbers 1 to 4, 1 Bennett Drive); Heath Crescent; C.L. Dobbin Drive; Cobham Street; 210 Grant Avenue; James Boulevard; Laurell Road; Power Street; and Washington Drive (including the Canadian Armed Forces Base). GANDER: Armstrong Boulevard; Baird Place; Bowing Avenue; Caldwell Street; Catalina Drive; Circular Road; Cooper Boulevard; Dickins Street; Elizabeth Drive (excluding Cecon Apartments, 195 Elizabeth Drive; Elizabeth Park Manor Apartments, 185 Elizabeth Drive; and Gander Apartments, 181 282 Elizabeth Drive); Garrett Drive; Gilmore Place; Roe Avenue; and Wiley Post Street; GANDER: Collishaw Crescent; Corrigan Street; Johnson Crescent; Jones Place; Scott Place; and Wright Crescent. 328

GANDER: Blackwood Drive; Brock Crescent; and Edinburgh Avenue.

294

# **ELECTORAL DISTRICT OF GANDER: SUMMARY OF POLLING DIVISIONS**

Total number of Polling Divisions in District: 35

	Total Number of Registered Electors in District: 9,935						
Poll	Boundary Descriptions	Registered Electors					
14	GANDER: Bell Place ; Boyd Street; MacKay Street; Peterson Drive; Pinedo Road; Markham Place; and Read Street.	208					
15	GANDER: Medcalf Street; Nungesser Avenue; and Sullivan Avenue.	190					
16	GANDER: Alcock Crescent; Bennett Drive (Mapleville Apartments, 127 Bennett Drive; Pinetree Apartments, 129 Bennett Drive; B & B Apartments, 131 Bennett Drive; and Park Place Apartments, Building Numbers 1 to 4, 1 Bennett Drive); Wilcockson Crescent.	268					
17	GANDER: Balbo Street; Brochen Street; Elizabeth Drive (Gander Apartments, 181 Elizabeth Drive; Elizabeth Park Manor Apartments, 185 Elizabeth Drive; and Cecon Apartments 195 Elizabeth Drive); Fraser Road; and Hawker Crescent.	281					
18	GANDER: Grandy Avenue; Hamilton Street; and MacDonald Drive.	285					
19	GANDER: Baldwin Street; Bishop Street; Bowes Street; Cotton Street; Earhart Street; Jackson Place; and Lindbergh Avenue.	272					
20	GANDER: Lothian Court; Memorial Drive (excluding Golden Legion Manor); and Old Navy Road.	290					
21	GANDER: Byrd Avenue; Marc Garneau Place; Sacchi Avenue; and Tilley Place.	312					
22	GANDER: Barker Place; Mollison Crescent; Rickenbacker Road; and Solberg Crescent.	318					
23	GANDER: Carling Crescent; Gordon Street; Kent Place; and Wood Crescent.	234					
24	GANDER: Cheshire Crescent; Hadfield Street (including Nightingale Manor, 11 Hadfield Street); Hornell Street; Kingsford-Smith Place; Mifflin Place; Quimby Avenue (including Quimby Apartments, 3 Quimby Avenue; Edgewood Apartments, 4 Quimby Avenue); and Quimby Place.	446					
25	GANDER: Baden Place; Bannock Street; Branson Street; Brigg Street; Cessna Street; Cochran Street; Esmonde Place; Hughes Avenue; McLeod Place; and Mitchell Street.	279					
26	GANDER: Bondar Street; Edwards Place; Gander Bay Road; Gibson Place; Hobbs Street; Howe Street; Mcgrath Place; Rowsell Boulevard(odd and even numbers 1 to 54, from the intersections of Magee Road to Bondar Street); and Vatcher Place.	362					
27	GANDER: Binnie Street; Cody Place; Gatty Place; Maclean Place; Melvill Place; Payette Street; Rowsell Boulevard (odd and even numbers 55 and higher, from the intersections of Bondar Street to MacLean Place); Russell Street; Rutan Street; Smith's Pond Road; and Thirsk Place.	336					
28	GANDER: Dehavilland Place; Magee Road (including Regency Apartments, 4 Magee Road and Golden Years Estates, 100 Magee Road); Penwell Avenue; and Tully Place.	282					
29	GANDER: Forester Street; Griffin Place; Lee Street; and Raynham Avenue.	337					
30	GANDER: Blair Place; Cayley Place; Lewington Place; Mattern Place; Morgan Drive; and Richman Place.	322					

#### **ELECTORAL DISTRICT OF GANDER: SUMMARY OF POLLING DIVISIONS** Total number of Polling Divisions in District: 35 Total Number of Registered Electors in District: 9,935 **Boundary Descriptions** Registered Electors GANDER: Carr Crescent; Henley Street; Joe Batts Pond Road (Cabin area); McCurdy Drive; Millers Waters (Cabin area); Memorial Drive East; Ogilvie Street; Ratcliffe Place; Reichers Place; Trans-Canada Highway (including James Paton Memorial Regional Hospital, 125 Trans-Canada Highway); Wil-394 liams Place; and Yeager Street. APPLETON: Bowater Drive; Chippys Lane; Country Lane; Glen Eagle's Way; Industrial Park; Lakeview Place; Pumphouse Road; Richards Road; Steele 221 Avenue; and Trans-Canada Highway. APPLETON: Appleton Estates; Carberry's Lane (formerly Salmon River Road); Circular Road; Jack Wall Crossing; Locke Place; Mill Road; River Road; and 230 Rolands Road. GLENWOOD: Alderberry Avenue; Council Road; Crowell Avenue; Earl's Lane; First Avenue; Hillcrest Avenue; Kelly's Place; Main Street; Munroe Av-265 enue; Peter's Crescent; River Drive; Shea Avenue; Station Road; and Valley Road. GLENWOOD: Adams Avenue; Bowater Avenue; Brook Street; Glenwood Heights; Lakewood Place; Maple Avenue; Mill Road; Pinetree Avenue; Spruce 35 278 Avenue; and Trailer Court.

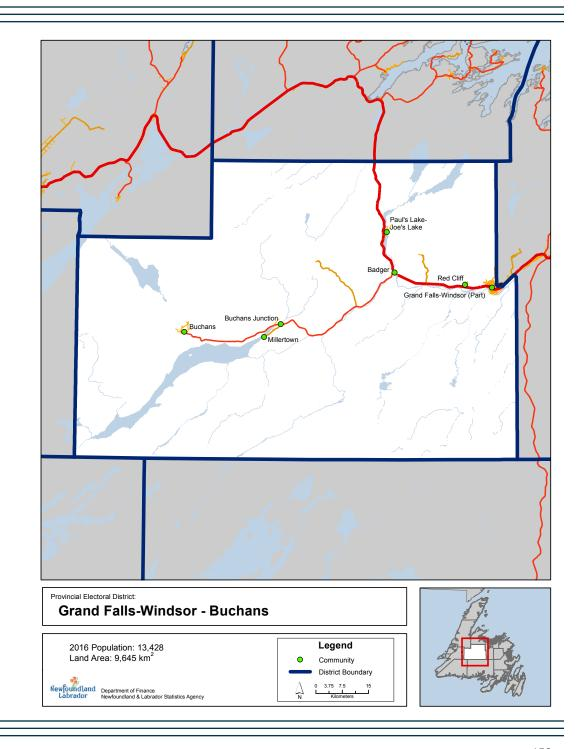
	ELECTORAL DISTRICT OF GANDER: OFFICIAL RESULTS												
No.	Poll	Eligible Vot	ible Voters Ballots Counted										
		Revised 2021 List	Number of Swear Ins at the Polls	HAGGIE, John LIB	HARNUM, Jamie PC	LAHEY, Dawn NDP	Rejected Ballots	Total Ballots					
1	Advance Poll	9,773	104	825	225	48	2	1.101					
2	Special Ballots	9,935	-	2,533	1,002	100	18	3,653					
				3,538	1,228	148	20	4,754					

	ELECTORAL DISTRICT OF GANDER VOTER TURNOUT RESULTS									
No.	Polling Division	No. of Electors	Advance Polls	Special Ballot Round One	Special Ballot Round Two	Total Voted	Turnout (%)			
01	Gander	276	37	4	49	90	32.61%			
02	Gander	339	67	10	108	185	54.57%			
03	Gander	254	39	13	56	108	42.52%			
04	Gander	277	29	12	61	102	36.82%			
05	Gander	315	40	22	70	132	41.90%			
06	Gander	151	0	13	28	41	27.15%			
07	Gander	286	36	31	80	147	51.40%			
08	Gander	252	47	28	49	124	49.21%			
09	Gander	329	13	42	67	122	37.08%			
10	Gander	218	24	29	49	102	46.79%			
11	Gander	284	36	51	67	154	54.23%			
12	Gander	341	34	38	65	137	40.18%			
13	Gander	296	31	42	55	128	43.24%			
14	Gander	213	27	36	41	104	48.83%			
15	Gander	196	22	29	48	99	50.51%			
16	Gander	273	22	40	50	112	41.03%			
17	Gander	290	49	58	48	155	53.45%			
18	Gander	287	48	44	61	153	53.31%			
19	Gander	271	55	31	63	149	54.98%			
20	Gander	298	42	50	82	174	58.39%			
21	Gander	312	31	64	59	154	49.36%			
22	Gander	326	42	42	71	155	47.55%			
23	Gander	243	23	24	58	105	43.21%			
24	Gander	470	47	124	80	251	53.40%			
25	Gander	335	35	121	103	259	77.31%			
26	Gander	391	50	61	136	247	63.17%			

	ELECTORAL DISTRICT OF GANDER VOTER TURNOUT RESULTS										
No.	Polling Division	No. of Electors	Advance Polls	Special Ballot Round One	Special Ballot Round Two	Total Voted	Turnout (%)				
27	Gander	370	33	63	108	204	55.14%				
28	Gander	300	21	60	63	144	48.00%				
29	Gander	335	28	63	64	155	46.27%				
30	Gander	326	32	43	91	166	50.92%				
31	Gander	406	52	85	89	226	55.67%				
32	Gander	229	2	14	76	92	40.17%				
33	Gander	239	3	18	93	114	47.70%				
34	Gander	274	2	16	84	102	37.23%				
35	Gander	284	2	9	83	94	33.10%				

POLLING DIVISION
RECAPITULATION OF VOTES
FOR THE ELECTORAL DISTRICT OF
GRAND FALLS-WINDSOR - BUCHANS

February 13, 2021 Provincial General Election



# ELECTORAL DISTRICT OF GRAND FALLS-WINDSOR - BUCHANS: SUMMARY OF POLLING DIVISIONS

Total number of Polling Divisions in District: 34 otal Number of Registered Electors in District: 9.715

	Total Number of Registered Electors in District: 9,715	
Poll	Boundary Descriptions	Registered Electors
1	GRAND FALLS-WINDSOR: Cranley Place; Dunn Place; Goodyear Avenue (Odd numbers 79 to 125, even numbers 80 to 126); and Sullivan Street.	323
2	GRAND FALLS-WINDSOR: Harmsworth Drive; Hatt Place; Hedges Street; Northcliffe Street; Pardy Place; Rothermere Street; and Scott Avenue (That portion of Scott Avenue from the intersection of Scott Avenue and the TCH, to the intersection of Scott Avenue and Valley Road).	376
3	GRAND FALLS-WINDSOR: Allan Street; Cartwright Street; Chamberlain Street; Gately Street; Goodyear Avenue (Odd numbers 9 to 77, even numbers 20 to 78).	273
4	GRAND FALLS-WINDSOR: Bishop Street; Dorrity Place; Goodyear Avenue (Odd numbers 127 to 149, even numbers 128 to 150); Muir Avenue; and O'Neill Avenue.	316
5	GRAND FALLS-WINDSOR: Esmond Street; Goodyear Avenue (Even numbers 2 to 18 and 152 to 164, odd numbers 3 to 5); Kerry Place; Mayo Street; Sutherland Drive; and Union Street (Including Carmelite House, 50 Union Street and the Central Newfoundland Regional Health Care Centre).	318
6	GRAND FALLS-WINDSOR: Cabot Road; Circular Road; East Street; Gilbert Street; High Street; Mill Road; Railway Road; Scott Avenue (That portion of Scott Avenue from the intersection of Scott Avenue and Valley Road, to the intersection of Scott Avenue and Carmelite Road); Third Avenue; Valley Road; and West Street.	324
7	GRAND FALLS-WINDSOR: Bank Road; Beaumont Avenue (Odd numbers 1 to 15, even numbers 2 to 26); Haig Road; Hill Road; Jones Street; Junction Road (Odd numbers 1 to 23A, even numbers 2 to 18); Peronne Road; Polygon Road; Queen Street; and Suvla Road.	274
8	GRAND FALLS-WINDSOR: Crescent Heights; Junction Road (Even numbers 20 to 60, odd numbers 25 to 53); Lincoln Road (Odd numbers 91 to 97B, even numbers 150 to 166); Monchy Road; and Pine Avenue.	259
9	GRAND FALLS-WINDSOR: Beaumont Avenue (Odd numbers 19 to 49B, even numbers 28 to 56); Carmelite Road; Church Road; Exploits Avenue; Exploits Lane; and Riverview Road.	263
10	GRAND FALLS-WINDSOR: Lincoln Road (Odd numbers 1 to 89, even numbers 2 to 144A); Memorial Avenue; and Sunset Drive.	338
11	GRAND FALLS-WINDSOR: Birch Street; Elm Street; Greenwood Avenue (Including Greenwood Apartments, 19 Greenwood Avenue); Larch Street; Maple Street; and St. Catherine Street.	311
12	GRAND FALLS-WINDSOR: Judges Terrace; Lincoln Road (Odd numbers 99 to 129A, even numbers 168 to 212 including Ridgeview Apartments, 99D Lincoln Road); Lind Avenue; Poplar Road; and Willow Road.	349
13	GRAND FALLS-WINDSOR: Bartle Place; Cater Avenue (Includes Battcock Manor, 11 Cater Avenue); Cater Place (Includes Cater Apartments, 10 Cater Place); Edwards Place; Finn Avenue (All even numbers, including Finn Avenue Apartments, 22 Finn Avenue); Hicks Place; and Tucker Place.	352
14	GRAND FALLS-WINDSOR: Conway Street; Harris Avenue (That portion of Harris Avenue from the intersection of Harris Avenue and Brown Avenue, to the intersection of Harris Avenue and the TCH); Hennessey Place; Sheppard Street; and Southcott Drive.	256

# ELECTORAL DISTRICT OF GRAND FALLS-WINDSOR - BUCHANS: SUMMARY OF POLLING DIVISIONS

Total number of Polling Divisions in District: 34

#### Total Number of Registered Electors in District: 9,715

	lotal Number of Registered Electors in District: 9,715	
Poll	Boundary Descriptions	Registered Electors
15	GRAND FALLS-WINDSOR: Andrews Crescent (Including Andrews Court, 51 Andrews Crescent); Grenfell Heights (Odd numbers 1 to 63, north side of Grenfell Heights from the TCH overpass to the intersection of Grenfell Heights and Finn Avenue, and even numbers 2 to 126, south side of Grenfell Heights from the TCH overpass to the intersection of Grenfell Heights and Scott Avenue).	275
16	GRAND FALLS-WINDSOR: Bayley Street; Brown Avenue (All odd numbers, and even numbers 2 to 80, the south-east portion of Browns Avenue from the intersections of Harris Avenue to Finn Avenue); Conservation Place; Cromer Avenue (From the TCH Access to the intersection of Cromer Avenue and Main Street); Hardy Avenue (Odd numbers 1 to 27, and even numbers 2 to 34, from the intersections of Harris Avenue to Brown Avenue); Harris Avenue (From the intersection of Brown Avenue to Cromer Avenue); Main Street (Odd numbers 1 to 67, even numbers 2 to 50); Pinewood Avenue; Pinsent Drive; Princess Drive; Queensway; and Wheeler's Avenue (Even numbers).	315
17	GRAND FALLS-WINDSOR: Carlton Place; Smallwood Drive; and Spruce Place.	258
18	GRAND FALLS-WINDSOR: Caribou Road; Earle Street; Ivany's Road; McCarthy Street; and Sampson Crescent.	356
19	GRAND FALLS-WINDSOR: Farmdale Avenue; Kennedy Place; Ogilvie Street; Park Street; Peddle Drive; and Toulett Drive (Including Hollett Park Living, 19 Toulett Drive).	373
20	GRAND FALLS-WINDSOR: Centennial Avenue; Churchill Place; Cooper's Avenue; Country Road; Empire Drive; Glenwood Avenue; Ledrew Place; Moore Street; Oak Drive; Petite Drive; Richmond Street; Rosedale Avenue; Sapling Street; Wuthering Drive; and Young Street.	281
21	GRAND FALLS-WINDSOR: Aspen Heights; Elliott Street; Forest Road; Irving Street; Masters Avenue; Price's Avenue; Rice's Avenue; and Rideout's Avenue.	299
22	GRAND FALLS-WINDSOR: Chestnut Place; Colonial Place; Hill Street; Hillside Drive; King Street (Including Twin Town Manor, 15 King Street); Osmond Place; Seventh Avenue; and Wellington Drive.	331
23	GRAND FALLS-WINDSOR: Bond Street; Eighth Avenue; Eleventh Avenue; Main Street (Even numbers 52 to 136, odd numbers 69 to 135); Ninth Avenue; Pleasant Street; Premier Place; Tenth Avenue; Vine Street; Wheeler's Avenue (Odd numbers); Wheeler's Avenue Extension; and Windsor Place.	234
24	GRAND FALLS-WINDSOR: Albany Place; Brook's Avenue; Brown's Heights; Erin Place; Evans Street; John's Place; Keat's Avenue; King's Place; Kingston Road; Snow Crescent; Summit Road; and Thirteenth Avenue.	312
25	GRAND FALLS-WINDSOR: Chatam Place; Chaulk Place; Coronation Street; Essex Place; First Avenue; Lyall Street; Patrick Street; Second Avenue; and Way Place.	286
26	GRAND FALLS-WINDSOR: Bennett Avenue; Elizabeth Street; George Street; Glendale Avenue; Kenmore Drive; Melrose Drive; Mulrooney Avenue; Seventeenth Avenue; Trinity Street; and Victoria Street.	245
27	GRAND FALLS-WINDSOR: Beothuck Crescent; Eighteenth Avenue; Fairview Heights; Fern Place; Pondview Drive; Sherwood Avenue; and Whitmore Street.	199

# **ELECTORAL DISTRICT OF GRAND FALLS-WINDSOR - BUCHANS: SUMMARY OF POLLING DIVISIONS**

Total number of Polling Divisions in District: 34

## Total Number of Registered Electors in District: 9,715

	iotal Number of Registered Liectors in District. 9,713						
Poll	Boundary Descriptions	Registered Electors					
28	GRAND FALLS-WINDSOR: Aspen Lake (Cabin area); Ballard's Place; Blackmore Street; Duggan Street; Main Street (Odd and even numbers 137 to 248); Main Street West Extension (Odd and even numbers 1 to 24, the north side of the Trans-Canada Highway); Pearson's Peak (Cabin area); Preston Place; Red Cliff Road (Cabin area near Grand Falls-Windsor); Ruston Avenue; Sixteenth Avenue; Station Road; Turpin's Place; Weston Place; and Woodfern Place.	275					
29	BADGER, BADGER LAKE, CORNFIELD LAKE, CROOKED LAKE, PAUL'S LAKE and JOE'S LAKE: Badger Drive; Buchans Highway; Earle Street; Fourth Avenue; High Road Hill (Formerly known as Old Badger Road); Ridgeview Drive; Kinsmen Drive; Second Avenue; Sunset Drive; Third Avenue; and Third Avenue Extension. The community of Badger Lake (cabin area). The community of Cornfield Lake (cabin area). The community of Pauls Lake (cabin area). The community of Joe's Lake (cabin area).	330					
30	BADGER: Beothuck Street; Church Road; Cooke Crescent; First Avenue; Main Street; Maple Street; Memorial Drive; River Road; School Road; and Sheppard Street.	344					
31	MILLERTOWN: The Town of Millertown including Beothuck Street; Birch Hill Road; Church Street; Lakeview Drive; Mary March Drive; Riverside Farm; Route 370; School Hill Road; and Shanawdithit Road.	75					
32	BUCHANS JUNCTION: The community of Buchans Junction including Birchy Drive; Buchans Highway; Caribou Road; Junction Road; Laplan Drive; Main Street (Route 370); Mary March Drive; Mill Road; and River Road.	65					
33	BUCHANS and RED INDIAN LAKE: Amulree Street; Canning Street; Glavine Street; Guess Street; Lakeview Avenue; Laycock Street; Lundberg Avenue; McCuish Street; Mitchell Street; Pine Avenue; Rothermere Street; Scott Street; and Walwyn Street. Red Indian Lake (Cabin area).	256					
34	BUCHANS: Buchans Highway; Centre Street; Church Street; Court Road; East Street; Gilchrist Road; Jackson Street; Lake Road; MaClean Street; Main Street; North Street; Prospect Street; Sleepy Valley Place; South Street; Water Street (Including A.M. Guy Memorial Health Centre, 10 Water Street); West Street; and Williams Turnpike.	274					

	ELECTORAL DISTRICT OF GRAND FALLS-WINDSOR - BUCHANS: OFFICIAL RESULTS										
No.	Poll	Eligible Vot	Ballots Counted								
		Revised 2021 List	Number of Swear Ins at the Polls	BALL, Debbie LIB	PIKE, Holly NDP	TIBBS, Chris PC	Rejected Ballots	Total Ballots			
1	Advance Poll	9,607	61	431	35	539	3	1,008			
2	Special Ballots	9,715	-	1,345	71	2,96	19	3,631			
				1,776	106	2,735	22	4,639			

## **ELECTORAL DISTRICT OF GRAND FALLS - WINDSOR - BUCHANS VOTER TURNOUT RESULTS**

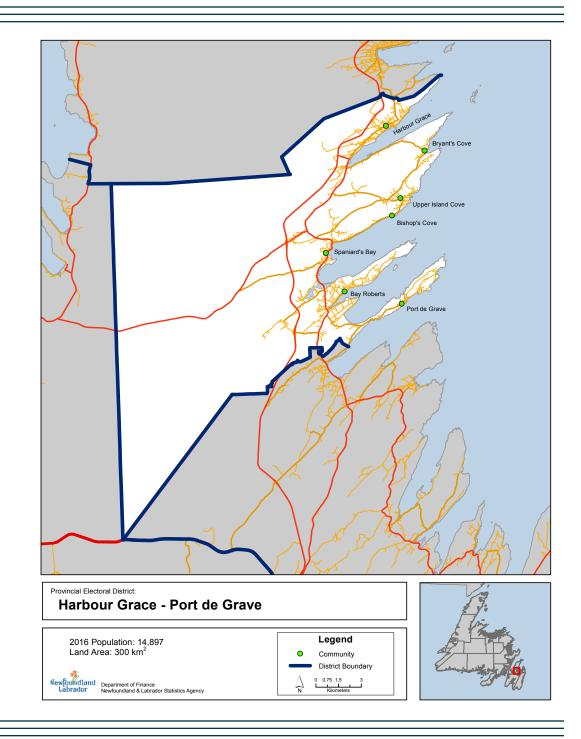
No.	Polling Division	No. of Electors	Advance Polls	Special Ballot Round One	Special Ballot Round Two	Total Voted	Turnout (%)
01	Grand Falls - Windsor - Buchans	331	39	41	116	196	59.21%
02	Grand Falls - Windsor - Buchans	410	45	50	164	259	63.17%
03	Grand Falls - Windsor - Buchans	283	26	41	71	138	48.76%
04	Grand Falls - Windsor - Buchans	321	38	55	92	185	57.63%
05	Grand Falls - Windsor - Buchans	327	30	63	76	169	51.68%
06	Grand Falls - Windsor - Buchans	321	18	19	92	129	40.19%
07	Grand Falls - Windsor - Buchans	289	21	29	88	138	47.75%
08	Grand Falls - Windsor - Buchans	268	27	17	81	125	46.64%
09	Grand Falls - Windsor - Buchans	275	33	30	69	132	48.00%
10	Grand Falls - Windsor - Buchans	339	48	38	77	163	48.08%
11	Grand Falls - Windsor - Buchans	316	35	59	82	176	55.70%
12	Grand Falls - Windsor - Buchans	355	35	36	85	156	43.94%
13	Grand Falls - Windsor - Buchans	359	34	24	88	146	40.67%
14	Grand Falls - Windsor - Buchans	276	26	43	89	158	57.25%
15	Grand Falls - Windsor - Buchans	282	34	25	91	150	53.19%
16	Grand Falls - Windsor - Buchans	329	37	24	66	127	38.60%
17	Grand Falls - Windsor - Buchans	268	29	25	70	124	46.27%
18	Grand Falls - Windsor - Buchans	374	44	38	133	215	57.49%
19	Grand Falls - Windsor - Buchans	387	35	68	139	242	62.53%
20	Grand Falls - Windsor - Buchans	296	27	27	77	131	44.26%
21	Grand Falls - Windsor - Buchans	299	32	21	65	118	39.46%
22	Grand Falls - Windsor - Buchans	337	20	65	62	147	43.62%
23	Grand Falls - Windsor - Buchans	241	21	22	37	80	33.20%
24	Grand Falls - Windsor - Buchans	319	30	29	86	145	45.45%
25	Grand Falls - Windsor - Buchans	293	39	12	51	102	34.81%
26	Grand Falls - Windsor - Buchans	248	31	13	48	92	37.10%

## **ELECTORAL DISTRICT OF GRAND FALLS - WINDSOR - BUCHANS VOTER TURNOUT RESULTS**

No.	Polling Division	No. of Electors	Advance Polls	Special Ballot Round One	Special Ballot Round Two	Total Voted	Turnout (%)
27	Grand Falls - Windsor - Buchans	206	39	17	43	99	48.06%
28	Grand Falls - Windsor - Buchans	283	35	20	66	121	42.76%
29	Grand Falls - Windsor - Buchans	344	3	21	157	181	52.62%
30	Grand Falls - Windsor - Buchans	346	4	6	137	147	42.49%
31	Grand Falls - Windsor - Buchans	75	1	1	27	29	38.67%
32	Grand Falls - Windsor - Buchans	66	2	1	33	36	54.55%
33	Grand Falls - Windsor - Buchans	266	47	10	112	169	63.53%
34	Grand Falls - Windsor - Buchans	286	39	15	117	171	59.79%

POLLING DIVISION
RECAPITULATION OF VOTES
FOR THE ELECTORAL DISTRICT OF
HARBOUR GRACE - PORT DE GRAVE

February 13, 2021 Provincial General Election



#### **ELECTORAL DISTRICT OF HARBOUR GRACE - PORT DE GRAVE: SUMMARY OF POLLING DIVISIONS** Total number of Polling Divisions in District: 34 Total Number of Registered Electors in District: 10,835 **Boundary Descriptions** Registered Electors PORT DE GRAVE: The community of Port de Grave including Andrew's Lane; Back Cove Road; Blow Me Down Road; Bussey's Lane; Chapel Lane; Church Road; Daniel's Hole Road (also known as Dan's Hole Road); Dawe's Road; Fish Plant Road; Hibb's Cove Road; Hillview Road; Lear's Cove Road; 1 393 Lighthouse Road; Lodge Lane; Main Road; Petten's Road (also known as Pick Eyes Road); Red Head Road; Sandy Cove Road; School Hill Road; Ship Cove Road; Tucker's Marsh; and Windy Hill Road. BARENEED, COLEY'S POINT and BAY ROBERTS: The community of Bareneed including Bareneed Road; Black Duck Pond Road; Dock Road (both sides to Clarke's Beach Town Limits); Gover Road; and Neck Road (Also known as Petten Road). Coley's Point: Bareneed Road; Mercer's Road; and Parsons 325 Road. Bay Roberts: Rumboldt's Road. COLEY'S POINT: Coley's Point South Road (also known as South Road); Fillier's Lane; Gulley Road; Neck Road; Neck Road Extension; and Parade Street. 353 COLEY'S POINT: Anthony's Place; Dawe's Road; George Mercer Drive (also known as Coley's Point North Road); Kelly's Road; Lodge Lane; Love Street; 266 Love Street Extension; and Sod Lane. BAY ROBERTS: Badcock Boulevard; Bay Roberts Drive; Brennan's Lane; Butler Drive; Captain's Place; Cathill Road; Cathill Road Extension; Chelsea Place; Cleary's Lane; Cleary's Place; Cleary's Road; Conception Bay Highway (odd numbers 67 to 135, even numbers 72 to 160 from Barrack's Road 386 to Water Street intersection); Dawson's Subdivision; Fitzgerald Place; Roach Place; Russell Place; Shea Place; Sparkes Place; and Water Street (odd numbers 1 to 61, even numbers 2 to 40). BAY ROBERTS: Conception Bay Highway (odd numbers 139 to 429, even numbers 164 to 490 from Water Street intersection to North River Town Limits); Delaney's Road; Farm Road; Farm Road Extension; Hope Avenue; L. T. Stick Drive (also known as C.B. Access Road); Morgan's Subdivision; 255 New Found Lane; and Rocky Pond Road. Bay Roberts: Country Road (including Bay Roberts Retirement Center, 236 Country Road); French's Road; Hierlihy Place; Russell's Road; Sawdust Road; 330 and Snow's Subdivision. BAY ROBERTS: Barrack's Road; Bishop's Road; Bowering's Lane; Dawson's Lane; Eric Dawe Drive (also known as Track Road); Jubilee Estates; Marina Place; Mission Lane; Pepper's Place; Peppers Road; Porter's Lane; Russell's Lane; Saltbox Lane; and Water Street (odd numbers 65 to 195, even 331 numbers 66 to 166). BAY ROBERTS: Adler Place; Arney's Pond Road; Baggs Lane; Ballan's Road; Bay Shore Estates; Conception Bay Highway (odd numbers 1 to 63, even numbers 2 to 68 from Spaniard's Bay Town Limits South to Barracks Road); Coppin's Lane; Crosbie Road; Cross Road (odd and even numbers 1 to 376 160); Duggan's Lane; Efford's Subdivision; Finn Street; Heneys Pond Road; Heneys Pond Road Extension; Long Lane; Playground Road; Playground Road Extension; Snow's Lane; Snow's Place; Station Road; Water Street (odd numbers 199 to 265); and Yetman's Lane.

# **ELECTORAL DISTRICT OF HARBOUR GRACE - PORT DE GRAVE: SUMMARY OF POLLING DIVISIONS**

Total number of Polling Divisions in District: 34

Total Number of Registered Electors in District: 10,835							
Poll	Boundary Descriptions	Registered Electors					
10	BAY ROBERTS: Bears Cove Road; Cable Avenue; Central Street (odd numbers 1 to 173, even numbers 6 to 178); Church Lane; Duncan Road; French's Place; Green's Road; Green's Road Extension; Harding's Lane; Jones Subdivision; Kearley's Lane; Mercer's Lane; Mosdell's Lane; Patterson Street; Shoreline Estates; Smith Street; Smith Street Extension; Trenchard's Lane; Water Street (odd numbers 269 to 369, even numbers 238 to 356); and Whites Road.	389					
11	BAY ROBERTS: Barnes Road; Beachy Cove; Bradbury's Lane; Central Street (odd numbers 175 to 345, even numbers 180 to 336); Crane's Hill; French's Lane; French's Cove Road; French's Cove Road Extension; General's Lane; Menchions Lane; Mercer's Cove; Mercer's Cove Extension; Mercer's Place; Parsons Road; Walsh's Hill; Wareham's Lane; Water Street (even numbers 360 to 900, odd numbers 381 to 769); and Whitney Street.	309					
12	SHEARSTOWN: Delaney's Avenue; Delaney's Avenue Extension; Dwyer's Road; Keefe's Road; Parson's Place; Shearstown Road (odd numbers 1 to 257, even numbers 2 to 254 including Pond View Manor Personal Care Home, 100 Shearstown Road); and Sparke's Lane.	341					
13	SHEARSTOWN: Badcock's Road; Earle's Road; Earle's Road Extension; Goose Pond Road; Goose Pond Road Extension; Holmes Road; Mercer's Crescent; New Road Hill; North Side Road; and Tilts Hill Place.	311					
14	SHEARSTOWN: Deerings Road; Eric's Place; Fox Place; Haywards Road; Pickett's Road; Randilyn Place; Reid's Road; Shearstown Road (even numbers 256 to 422, odd numbers 259 to 423); Tetford's Road; and Walsh's Road.	252					
15	BUTLERVILLE: The community of Butlerville including Brook Road; Butlerville Road (also known as Main Road); Ned Butler's Road; Payne's Road; Pit Road; and Seymour's Road.	324					
16	SPANIARD'S BAY: Bayview Place; Caroline Place; Conception Bay North Highway (odd numbers 1 to 211, even numbers 124 to 192 from Bay Roberts Town Limits to New Harbour Road); Finn's Drive; Fitzgerald's Road; Fowler's Lane; Gosse's Drive; Hutching's Road; New Harbour Road; Peddles Road; Perrys Hill Road; Rocky Pond Road; Ryans Road; Ryans Road Extension; and Whale Finn Drive.	325					
17	SPANIARD'S BAY: Annie's Lane; Back Cove Road North; Back Cove Road South; Brown's Road; Cemetery Lane; Church Hill; Conception Bay North Highway (even numbers 194 to 416, odd numbers 213 to 417); Mint Cove Pond Road North; Mint Cove Pond Road South; Rectory Avenue (also known as The Loop); Sheppard's Hill; Sheppards Road; Sheppards Road Extension; Station Road; and Wharf Road.	369					
18	SPANIARD'S BAY: Battens Road; Brazils Hill; Crane's Road; Delaney Crescent; Evergreen Heights; Hunts Road; Mall Tree Hill Road; Ridge Road; Simon Place; and Valley Road.	304					
19	SPANIARD'S BAY: Bunkers Hill Road; Caseys Lane; Chipmans Road; Conception Bay North Highway (even numbers 418 to 554, odd numbers 427 to 617 from Caseys Lane to the old railway crossing); Jones Road; Jones' Road Extension; Mercer's Lane; and Northern Pond Cove Road.	256					
20	SPANIARD'S BAY: Anthony's Road; Bishops Cove Road (also known as Main Road and Shore Road); Blandfords Road; Butts Road; Carroll's Road; Clenche's Road; Costello's Road; Eady's Road; Godsell's Road; Janes Road; Old Conception Bay Highway; Seymours Road; Vokey's Road; and Whalen's Road.	344					

# **ELECTORAL DISTRICT OF HARBOUR GRACE - PORT DE GRAVE: SUMMARY OF POLLING DIVISIONS**

Total number of Polling Divisions in District: 34

Total Number of Registered Electors in District: 10,835							
Poll	Boundary Descriptions	Registered Electors					
21	TILTON: The community of Tilton including Back Track Road; Big Pond Road; Byrne's Lane; Cemetery Road; Church Road; Conception Bay North Highway (odd numbers 619 to 1071, even numbers 552 to 814 beginning at the old railway crossing to the Harbour Grace town limits); Crane's Lane; Denny's Road; Gosse's Road; Gullies Road; Hutchings Lane; Mercer's Lane; Mesh's Lane; Pond Side Road; Recreation Road; Reddy's Road; Road (also known as Whalen's Road); Round Pond Road; Singleton's Road; Slide Path; Smith's Lane; Smith's Road; The Battery; and Young's Lane.	365					
22	BISHOP'S COVE and UPPER ISLAND COVE: The community of Bishops Cove including Bishop's Cove Road; Cemetery Road; Church Lane; Jones Road; Menchions Hill; Peddle's Hill; Point Lane; and Pottle's Lane; and Wharf Lane East. Upper Island Cove including Back Road; Fling's Road; Hussey's Road; Meadow Path Road; and Spoon Cove Road.	346					
23	UPPER ISLAND COVE: Adams Lane; Big Lane; Church Lane; Dobbin's Lane; Drover's Road; Fesser's Lane; Green's Road (also known as Scrape Road and Wharf Road); Island Lane; Janes' Lane; Jones Lane; Main Road (the portion from Back Road to Bryant's Cove Road, also known as Long Hill Road); Martin's Road; McCarthy Road; Newtown Road; Oil Road; Pinch Road; Spoon Cove Lane; and Spring Path Lane.	342					
24	UPPER ISLAND COVE: Churchill Road; Crane's Lane; Lundrigan's Lane; Meadow Road; Mercer's Lane; Mountain Road; Noel's Road; Notching Place Road; ; and Rocky Hill.	210					
25	UPPER ISLAND COVE: Bryant's Cove Road; Cemetery Road; Coveman's Lane; Farm Road; Osbourne's Road; Valley Road; and Walsh's Road.	192					
26	UPPER ISLAND COVE: Ballfield Road; Bishop Street (formerly Reid Road Extension); Blackmarsh Road; Clarke Place; Crane's Road (all even numbers south side of the road, and odd numbers north side of the road from Bryants Cove Road to the Spaniard's Bay town Boundary); Dorset Street; Greeley Street; Lynches Lane; Pit Road; Reid Street; Ringwood Crescent; and Thicket Road.	281					
27	BRYANT'S COVE: The Town of Bryant's Cove including Blueberry Road; Cemetery Road; Church Road; Cove Road; Hawk's Nest Road; James Road; King's Road; Main Road; Noseworthy's Road; Parsons Road; Point Road; Snowy Road; Stone's Road; Whalen's Road; and Yetman's Road.	296					
28	RIVERHEAD, HARBOUR GRACE: Cooper Corner Road; Danny Cleary Drive (also known as Riverhead Center); Doyle's Lane; Dwyer's Road; Fisherman's Road; Gully Path; Hard Path; Hillview Drive; Jordon's Lane; Kelly's Lane; Mercer's Road; and Shea's Lane.	206					
29	RIVERHEAD, HARBOUR GRACE and HARBOUR GRACE SOUTH: HARBOUR GRACE SOUTH, Aspen Road; Bows Road; Bryant's Cove Road; Church Road; Hibbs Road; Hunt's Road; Martin's Road; McCarthy Road; Morrissey Road; Parson's Road; Southside Road (odd numbers 81 to 497, even numbers 2 to 510); Spruce Road; and Stone's Road. RIVERHEAD, HARBOUR GRACE, Ford Road; Galway's Lane; Harvey Street (also known as Old Spaniards Bay Road, even numbers 540 to 864, odd numbers 595 to 861); Thicket Road; and Tossey Place.	415					
30	HARBOUR GRACE: Bannerman Lake Road; Danson Road; Gardner Place; Glover Road; Harvey Street (odd numbers 355 to 483, even numbers 356 to 462 from Lee's Lane to Access Road); Hunt's Road; Kelly's Road; Kevin Road; Lee's Lane; Legion Road; Line Road; Long Lane; Parmiter's Lane; Purcell's Lane; St. Mark's Lane; Verge's Place; and Verge's Road; and Water Street (odd numbers 387 to 407, even numbers 364 to 546, from Lee's Lane to the intersection of Harvey Road and Byrnes Road).	297					

#### **ELECTORAL DISTRICT OF HARBOUR GRACE - PORT DE GRAVE: SUMMARY OF POLLING DIVISIONS** Total number of Polling Divisions in District: 34 Total Number of Registered Electors in District: 10,835 **Boundary Descriptions** Registered Electors HARBOUR GRACE: Crosbie Road; Crosbie Road Extension; Dove's Road; Earhart Strip; Griffins Lane; Harvey Street (odd numbers 327 to 353, even numbers 324 to 354, from Devonshire Road to Lee's Lane); Hippisley Lane; Kanes Road; Lady Lake Road (to Cottage Lane); Maple Heights; Mortimer's 287 Hill; Native Road; Old Conception Bay North Highway; Regatta Court; Selby Allen's Road; Sheppard's Lane; Stevenson's Road; Tarrant's Hill; Vaters Lane; Water Street (odd numbers 293 to 385, even numbers 294 to 362, from Devonshire Road to Lee's Lane); and Watt's Lane. HARBOUR GRACE: Anna Place (including Harbour View Seniors Cottages); Cabot Street; Courage's Lane; Devonshire Road; Doolan's Lane; Downing Place; Downing Street; French's Lane; Harvey Street (odd numbers 155 to 325, even numbers 174 to 322, from Devonshire Road to Noad); Kitchen's 358 Hill; Mayne's Lane; Newman's Hill; Noad Street; Old Water Street; Plantation Road; Queen's Road; Roger's Lane; and Water Street (odd numbers 167 to 291, even numbers 182 to 292, from Devonshire Road to Noad Street). HARBOUR GRACE: Alec Moores Court; Andrew's Hill; Bannerman Street; Beach Hill; Bennett Crescent; Bennett's Lane; Brazil's Lane; Cochrane Street (including Romac Apartments after Cochrane Street); College Lane; Cottage Lane; Cron Place; Doctor's Lane; Factory Lane; Garland Street; Green Hill Road; Harvey Street (odd numbers to 1 to 153, even numbers 2 to 172, from Cathedral Street to Noad Street); Hayman Drive; Holbrook street; Kerry 396 Lane; Kingswell Lane; Lampden's Lane; LeMarchant Road; Lilly's Lane; Long's Hill; Martin's Lane; Military Road; Mount Pleasant Road; Munn Place; Murray's Square; Sheehan's Road; Station Road; Stretton's Hill; Trapnell's Lane; and Victoria Street; and Water Street (odd numbers 1 to 165, even numbers 2 to 180 including Rose's Apartments and Pike's Apartments, from Cathedral Street to Noad Street). HARBOUR GRACE: Alberta Drive; Archibald Court; Cathedral Street; Davis Lane; Horton Place; Kildare Road; McNamara Court; McNeil Place; Old 34 305 Battery Road; Parson's Lane; Peddle's Lane; Pike's Road; Roddick Crescent; Squires Court; Water Street East; Woodville Crescent; and Woodville Road.

ELECTORAL DISTRICT OF HARBOUR GRACE - PORT DE GRAVE: OFFICIAL RESULTS										
No.	Poll	Eligible Vot	Ballots Counted							
		Revised 2021 List	Number of Swear Ins at the Polls	HYNES, Dion NDP	PARSONS, Pam LIB	SPARKES, Roy PC	Rejected Ballots	Total Ballots		
1	Advance Poll	10,759	80	68	1,014	279	4	1,365		
2	Special Ballots	10,835	-	147	2,390	890	13	3,440		
				215	3,404	1,169	17	4,805		

## **ELECTORAL DISTRICT OF HARBOUR GRACE - PORT DE GRAVE VOTER TURNOUT RESULTS**

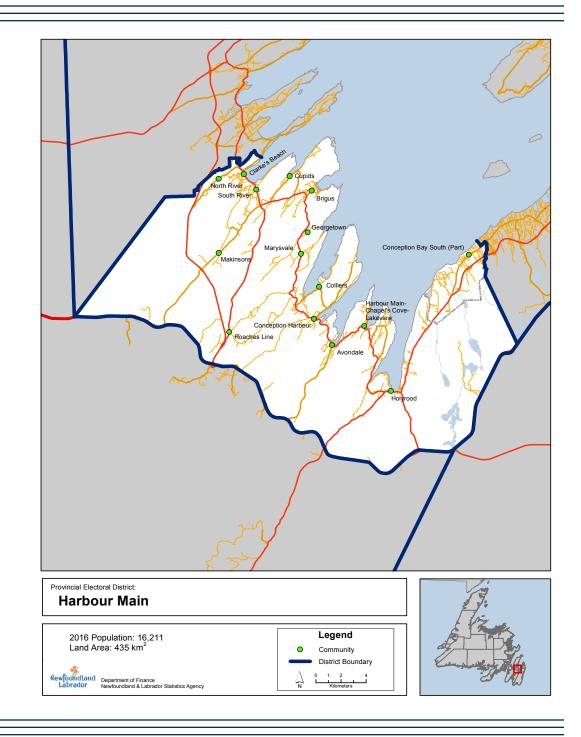
No.	Polling Division	No. of Electors	Advance Polls	Special Ballot Round One	Special Ballot Round Two	Total Voted	Turnout (%)
01	Harbour Grace - Port de Grave	372	28	28	111	167	44.89%
02	Harbour Grace - Port de Grave	336	46	43	83	172	51.19%
03	Harbour Grace - Port de Grave	353	47	21	94	162	45.89%
04	Harbour Grace - Port de Grave	273	40	19	88	147	53.85%
05	Harbour Grace - Port de Grave	439	59	57	149	265	60.36%
06	Harbour Grace - Port de Grave	263	31	29	87	147	55.89%
07	Harbour Grace - Port de Grave	341	48	21	89	158	46.33%
08	Harbour Grace - Port de Grave	335	54	44	76	174	51.94%
09	Harbour Grace - Port de Grave	399	54	56	120	230	57.64%
10	Harbour Grace - Port de Grave	401	49	27	129	205	51.12%
11	Harbour Grace - Port de Grave	329	37	26	80	143	43.47%
12	Harbour Grace - Port de Grave	341	40	30	62	132	38.71%
13	Harbour Grace - Port de Grave	313	31	25	56	112	35.78%
14	Harbour Grace - Port de Grave	250	25	11	47	83	33.20%
15	Harbour Grace - Port de Grave	321	42	8	47	97	30.22%
16	Harbour Grace - Port de Grave	326	45	45	56	146	44.79%
17	Harbour Grace - Port de Grave	374	50	42	65	157	41.98%
18	Harbour Grace - Port de Grave	316	32	39	74	145	45.89%
19	Harbour Grace - Port de Grave	267	26	13	79	118	44.19%
20	Harbour Grace - Port de Grave	346	28	36	76	140	40.46%
21	Harbour Grace - Port de Grave	374	25	27	71	123	32.89%
22	Harbour Grace - Port de Grave	351	49	20	79	148	42.17%
23	Harbour Grace - Port de Grave	341	55	15	94	164	48.09%
24	Harbour Grace - Port de Grave	212	38	5	46	89	41.98%
25	Harbour Grace - Port de Grave	192	23	8	58	89	46.35%

## **ELECTORAL DISTRICT OF HARBOUR GRACE - PORT DE GRAVE VOTER TURNOUT RESULTS**

No.	Polling Division	No. of Electors	Advance Polls	Special Ballot Round One	Special Ballot Round Two	Total Voted	Turnout (%)
26	Harbour Grace - Port de Grave	289	29	17	117	163	56.40%
27	Harbour Grace - Port de Grave	307	6	19	108	133	43.32%
28	Harbour Grace - Port de Grave	208	25	12	54	91	43.75%
29	Harbour Grace - Port de Grave	423	31	25	131	187	44.21%
30	Harbour Grace - Port de Grave	317	65	21	80	166	52.37%
31	Harbour Grace - Port de Grave	288	34	18	40	92	31.94%
32	Harbour Grace - Port de Grave	363	44	16	81	141	38.84%
33	Harbour Grace - Port de Grave	409	42	20	106	168	41.08%
34	Harbour Grace - Port de Grave	310	78	10	75	163	52.58%

# POLLING DIVISION RECAPITULATION OF VOTES FOR THE ELECTORAL DISTRICT OF HARBOUR MAIN

February 13, 2021 Provincial General Election



#### **ELECTORAL DISTRICT OF HARBOUR MAIN: SUMMARY OF POLLING DIVISIONS** Total number of Polling Divisions in District: 40 Total Number of Registered Electors in District: 11,004 **Boundary Descriptions** Registered Electors CONCEPTION BAY SOUTH: Anthonys Road (odd numbers 9 to 59, the west side of Anthony's Road including Admirals' Coast Retirement Centre, 29 Anthonys Road); Conception Bay Highway (odd numbers 943 to 1061, south portion of Conception Bay Highway from Lower Gullies River to Scotts 1 393 Road South, even numbers 1020 to 1090, from Anthony's Road to Scotts Road North including Morgans Community Care Home, 1028 Conception Bay Highway); Decima Place; Holloway Place; Israel Place; Macmar Lane; Piccos Road; Red Oake Place; Roberts Road North; and Upshall Place. CONCEPTION BAY SOUTH: Beacon Place; Birchy Hollow; Craig Newman Way (also known as Clover Lane); Forest Road; Greenridge Place; Larch Grove 361 Place; Quiet Way; Roberts Road South; Rock View Road; Ronald Drive; Scotts Road South; Soper Place; and Upper Gullies Elementary Road. CONCEPTION BAY SOUTH: Agustus Avenue; Andrews Road; Birchmount Place; Chatwood Crescent; Cole Thomas Drive; Comerfords Road; Conception Bay Highway (odd numbers 1063 to 1231, including Windy Hill Manor, 1197 Conception Bay Highway, the southern portion of Conception Bay High-470 way from Scott's Road to Pettens Road); Courtell Heights; Dominic Drive; Garrett Street; Maureen Crescent; Samuel Drive; Shetland Place; St. Peters Road: and Tamara Place. CONCEPTION BAY SOUTH: Caseys Road; Coates Road; Conception Bay Highway (even numbers 1100 to 1256); Dawes Hill Road; Heritage Road; Jas-337 4 mine Place; Kennedys Road; Lions Housing Road; Lushs Road; Scotts Lane North; Scotts Road North; and Warfords Road. CONCEPTION BAY SOUTH: Conception Bay Highway (odd numbers 1239 to 1499); Hopewell Gardens; Lawrence Pond Road; Lawrence Pond Road 304 East; Lawrence Pond Road West; Mitch View Estates; Penstock Place; Pettens Road; Timber Place; and Valley Brook Place. CONCEPTION BAY SOUTH: Angler Place; Calvin Manor Road; Cemetery Road; Dowdens Road; Doyles Road; Hands Road; Lance Cove Road; Lears Road; 385 Mission Road; Morgansville Place; Seal Cove Road; Seaspray Crescent; Seaview Place; Snelgrove Place; and Stagehead Road. CONCEPTION BAY SOUTH: Aprils Lane; Conception Bay Highway (even numbers 1258 to 1890, from Casey's Road to the Holyrood boundary); Garden 353 Place; Garden Road; Morgans Road; Mulberry Place; Reubens Road; River Lane; Shady Lane; Strattus Place; and Woodview Place. CONCEPTION BAY SOUTH: Ashwood Place; Conception Bay Highway (odd numbers 1501 to 1867 including Hazelwood Community Care Home, 1721 201 Conception Bay Highway); Daniels Crescent; and Daniels Road. CONCEPTION BAY SOUTH: Allison Road; Indian Pond Drive; Indian Pond Estates; Indian Pond Place; Indian Pond Road; and Kingsway Drive. 222 HOLYROOD: Brien's Road; Brophy's Road; Carroll's Road; Comerford Crescent; Conception Bay Highway (Conception Bay Highway (even numbers 100) to 342 including Tobin's Guest Home, 324 Conception Bay Highway, the northern portion of Conception Bay Highway from Moosey Meadows to Ben-270 nett's Road); Curran's Lane; Eagle Drive; Golden Eagle Way; Harbour View Drive; Kieley's Lane; Kirby's Lane; Marina Drive; McGrath's Road; Murrays Lane; Murrays Cart Road; Oceanic Drive; O'Rourke's Road; Puddicombe Lane; Purcell's Road; Seabreeze Place; Sunset Drive; and White Cap Place. HOLYROOD: Beaver Brook Place; Butter Pot Road (including Hi-Haven Manor, 36 Butter Pot Road); Conception Bay Highway (odd numbers 1 to 343, the southern portion from the Holyrood boundary to Bennett's Road, even numbers 2 to 98 the northern portion from the Holyrood Boundary to 326 11 Moosey Meadows); Duff's Road; Green Acres; Hazeldale Road; Keating's Road; Lewis' Road; Lomist Road; Main Road; Moosey Meadows; Mountain Edge Drive; Mountain View Road; Saul Drive; Summit Drive; and Thermal Plant Road.

#### **ELECTORAL DISTRICT OF HARBOUR MAIN: SUMMARY OF POLLING DIVISIONS** Total number of Polling Divisions in District: 40 Total Number of Registered Electors in District: 11,004 **Boundary Descriptions** Registered Electors HOLYROOD: Barron's Road; Bennett's Road; Byrne's Lane; Byrne's Road; Conception Bay Highway (even numbers 344 to 440, odd numbers 345 to 475); Furey's Wood Path; Godson's Road; Highland Park; Joy's Road; Liam Hickey Drive (also known as Holyrood Access); O'Neil Road; and Sir Albert 192 Walsh Road. HOLYROOD: Back Road; Barrett's Road; Conception Bay Highway (even numbers 442 to 566, odd numbers from 477 to 609); Kennedy's Lane; Kennedy's Lane Extension; Maloney's Lane; Milmore Path; North Side Road (even numbers 2 to 10, odd numbers 1 to 165); Penney's Road; Taplin Place; 259 The Valley; Veitch's Crescent; and Veitch's Hill. HOLYROOD: Country Path; Gushue's Lane; Holyrood Place; Jorgia's Lane; Salmonier Line (all residences from the intersection of the Salmonier Line 14 263 and the CBS Highway to the intersection of Salmonier Line and the TCH including Hawco Estates, 36 Salmonier Line); Tank Road; and Wall's Road. HOLYROOD (NORTH ARM): Bog Lane; Burnt Point Road; Conception Bay Highway (North Arm, even numbers 568 to 716, odd numbers 611 to 753 including Eason's Personal Care Home, 636 Conception Bay Highway and Woodford's Comfort Manor, 671 Conception Bay Highway); Cove Road; Dw-15 352 yers Road; Ellen's Lane; Garden Road; Healey's Cove; Healey's Lane; O'Connell's Road; Old Road; Penney's Lane; Powers Lane; Ridge Road (Holyrood); Skibberean Road: Tubrett's Road: Williams Road: and Woodford's Station Road. HARBOUR MAIN - CHAPEL'S COVE - LAKEVIEW (The communities of Crossroads and Lakeview): The community of Crossroads including Ballfield Road; Daltons Lane; Harbour Drive; Jim Wall's Road; Maloney's Road; Murray's Road; Murphy's Road; Ridge Road; Spring Road; Woodford's Lane; and 320 Woodford's Road. The community of Lakeview including Brazil's Road; Chapel's Cove Road; Coady's Road; Conception Bay Highway (odd numbers 1 to 189, even numbers 2 to 190); Conran's Road; Fewer's Lane; Hawco's Crescent; Hayes Road; Lakeview Road; and Third Pond Road. HARBOUR MAIN - CHAPEL'S COVE - LAKEVIEW (The community of Chapel's Cove): The community of Chapel's Cove including Back Road; Beach Road; Cape Crescent; Chapel's Cove Road; Conran's Road; Corbett's Lane; Crowley's Road; Duggan's Lane; Fewer's Hill; Flynn's Road; Hawco's Lane; Myer's 304 Lane; Point Road; Point Road Extension; and Ridge Road. HARBOUR MAIN - CHAPEL'S COVE - LAKEVIEW (The community of Harbour Main): The community of Harbour Main including Baker's Road; Broad Cove Road; Cemetery Road; Conception Bay Highway (odd numbers 191 to 601, even numbers 192 to 610); Conran's Road; Con's Hill; Curran's Road 194 (Harbour Main); Dalton's Road; Hickey's Road; Hickey's Road; Holden's Road; Joys Road; Keating's Road; Merner's Lane; Paul's Road; Sullivan's Lane; and Wall's Road. AVONDALE: Access Road; Brown's Lane; Church Road; Costello's Lane; Flannigan's Lane; Furey's Lane; Ghaney's Lane; Hannifan's Road; Kennedy's 216 Lane; Lewis Lane; Main Street; Mason's Road; Mill Road (To the Trans-Canada Highway including mountain View Apartments 137 to 147 Mill Road); Noseworthys Lane; O'Leary Road; Powers Lane; Redmond's Lane; Smith's Lane; Squires Road; and Station Road; and Woodpath South. AVONDALE: Back Cove Road; Baker's Road; Ballfield Road; Ballyhack Road; Barry's Island Road; Barry's Island Road Extension; Broad Cove Road; Cemetery Road; Chalker's Lane; Conception Bay Highway (North and South side odd and even numbers 1 to 191); Devereaux's Road; Dock Ridge Road; 244 Flaherty's Lane; Fowlers Road; Goat Shore Road; Hillview Road; Lyon's Road; Middle Arm Road; Moores Road; Nolans Road; Shore Road; and Terry's Road.

#### **ELECTORAL DISTRICT OF HARBOUR MAIN: SUMMARY OF POLLING DIVISIONS** Total number of Polling Divisions in District: 40 Total Number of Registered Electors in District: 11,004 **Boundary Descriptions** Registered Electors CONCEPTION HARBOUR: Back Path Road; Big Pond Road; Coles Crescent; Conception Bay Highway (Crossroads to Ghaneys Bridge); Connors Road; Conway's Lane; Country Road; Gushue's Road; Healey's Pond Road; Keatings Road; Mahoneys Road; Marsh Road; Nora Pond Road; Old Road; School 251 House Road; Silver Spring Road; Southern Path; and Southern Path Extension; St. John's Road; Valley Road. CONCEPTION HARBOUR (CROSSROADS) and BACON COVE: Conception Harbour (Crossroads), Cemetery Road; Corporal Jamie Murphy Memorial Drive; Cullens Crescent; Poole Road; and Wades Road. The community of Bacon Cove including Bacon Cove Road; Corporal Jamie Murphy Memorial 210 Drive (That portion extending from Bacon Cove to Conception Harbour and formerly known as Kitchuses); Gushue's Road; and White's Road. COLLIERS: Burkes Cove: Cemetery Road: Cole's Hill: Cove Road: Dock Road: Dovles Lane: Griffins Hill: Harbour Drive: James Cove: Monument Road: 217 North Side Road; Poole's Lane; River Avenue; Shea's Lane; and Wards Ridge Road. COLLIERS: Conception Bay Highway (Ghaneys Bridge, odd numbers 5 to 201, even numbers 6 to 200); Ghaneys Road; Grassy Lane; McCarthys Lane; 249 24 Merrigans Lane; Mill Road; New Line Road; Old Road; Prestons Road; Ryans Hill; Taffeys Lane; and Whalens Lane. MARYSVALE: Bartlett's Road; Cemetery Road; English Cove Road; Lushes Road; Marsh Path Lane; Marysvale Road; Mccue's Road; Moriarity's Road; 238 Mugford's Lane; Powers Road; Ryan's Road; and Turks Gut. 175 MARYSVALE: Berry Road; Conception Bay Highway (Marysvale to Georgetown Bridge); Long Pond Road (Marysvale). GEORGETOWN: Back Cove Road; Bull Cove Road; Church Road; Conception Bay Highway (Georgetown Bridge to Chalkers Pond including Georgetown 27 237 Manor Apartments); Connolly's Road; Georgetown Road; Long Pond Road; Mill Road; River Road; and Simms Road. BRIGUS: Cemetery Road; Conception Bay Highway (Chalkers Pond to Cupids Pond Road, odd numbers 1 to 507, even numbers 2 to 478); Farm Road; Fox Hill; Fry's Lane; Gullies Road; Jubilee Path; Keating's Road; Long Pond Road; Morrissey's Lane; Mountain Road; Path End; Quigley's Lane; Rich-255 monds Lane; Ridge Road; Robert's Lane; Shea's Lane; Spracklin's Lane; The Old Road; and Valley View Road. BRIGUS: Antle's Beach; Barrack's Road; Battery Road; Beaver Pond Road; Blueberry Place; Chapel Lane; Church Hill; Convent Lane; Cooperage Lane; Curtis Lane; England's Lane; Englishtown Road East; Englishtown Road West; Flynn's Lane; Forge Road; Grave Hill; Gushue's Lane; Guy's Lane; Harbour Drive; Irishtown Road; Janes Hill; John Antle's Hill; John Noel's Hill; Magistrates Hill; Martins Lane; Meaden's Lane; Metcliff's Lane; Middle Ridge; 268 Mitchell's Road; North Street; Payne's Lane; Percys Lane; Rattley Row; Riverhead Road; School Lane; South Street; Southside Road; Station Road; The Walk; Thunderbolt Lane; Vindicator Lane; and Water Street. CUPIDS: Bishop's Lane; Burnt Head Loop; Butler's Lane; Fords Crescent; Harbour View Avenue; Harry John's Lane; John Guy Place; Laracy's Place; 187 Quay Road; Seaforest Drive (even and odd numbers 314 to 748); Sharks Cove Road; Smith's Hill; and Squanton Drive. CUPIDS: Back Road; Bennett Place; Beothuck Place; Bristol Avenue; Edward's Lane; Endeavour Avenue; First Colony Drive; Hoyles Avenue; Keating's 233 Road; LeDrew's Place; Mill Stream Place; Seaforest Drive (odd and even numbers 1 to 306); Spracklin's Avenue; Tucker's Place; and Well's Avenue. CUPIDS CROSSING and ROACHES LINE: The community of Cupids Crossing including Caplin Cove Road; Conception Bay Highway (even numbers 480 to 698, odd numbers 509 to 699); Connolly's Road; Foleys Hill; Goulds Road; Goulds Ridge Road; and Spencer's Hill. The community of Roaches Line 315

including Beaver Pond Road; Juniper Lake; Main Road; and Old Man's Pond.

## **ELECTORAL DISTRICT OF HARBOUR MAIN: SUMMARY OF POLLING DIVISIONS** Total number of Polling Divisions in District: 40 Total Number of Registered Electors in District: 11,004 **Boundary Descriptions** Registered Electors SOUTH RIVER: Boone's Road; Caplin Cove Road; Dawe's Road; Dormity's Road; Drung Road; Foleys Hill; Hearn's Road; Hodgewater Line (even numbers 2 to 158, odd numbers 25 to 185, that portion from Conception Bay North Highway to the South River municipal boundary just west of Salmon 243 River Drive); Manning's Hill; Meadow Lane; Mill Road; Neville's Place; Neville's Road; Reid's Road; and Springfield Road. SOUTH RIVER: Butler's Road; Conception Bay Highway North (South River to Springfield Road, odd numbers 1 to 179, even numbers 2 to 176); Foley's 244 34 Hill; Forest Road; Hillview Place; Jacksonville Estates; Love Lane; Old Cart Road; Salmon Cove Road; and Taylors Road. CLARKE'S BEACH: Chislett Avenue; Chislett Avenue Extension; Conception Bay North Highway (Clarke's Beach to North River Road); Connolly Avenue; Dawe's Avenue (including Callingwood Downs, 40 Dawe's Avenue); Dawe's Hill Road; Dorey's Road; Kavanagh's Road; Kent Place; Main Street (odd 430 numbers 3 to 297); Motion Avenue; Mugford's Road; Riverside Avenue; and Snow's Avenue. CLARKE'S BEACH: Brook Avenue; Dawe's Crescent; Greenwood Avenue; Hill Avenue; Main Street (even numbers 4 to 370); Maple Avenue; Park Av-325 enue; Shaw's Lane; Station Road; Whispering Winds Crescent; and Wood Path. CLARKE'S BEACH: Anthony Road; Barteau Place; Bartlett's Road; Boyd Avenue; Glam Road (including Apartments Buildings 76 to 84 Glam Road); Grenfell Drive; Harbour Drive; Hill Avenue Extension; Kirby's Road; Lawlor's Road; Meadow Lane; Norman's Road; Northside Crescent; Otterbury 275 Road (to Bareneed Town Limits); Spruce Ridge Road; and Wilsonville Avenue. NORTH RIVER: Aspell's Road; Boggy Lane; Conception Bay North Highway; Cummings Lane; Dr. Whalens Road; Frosts Lane; Hanlon's Lane; Madengail 177 Lane; Morrisseys Lane; North River Road (odd and even numbers 1 to 105); Rocky Pond Road. NORTH RIVER: Ashford's Lane; Boone's Lane; Bursey's Road; Church Lane; Efford's Road; Family Lane; Filliers Lane; Halls Road; Morgan's Road; Newells Road; North River Road (odd and even numbers 106 to 339); Pine Tree Lane; Raspberry Lane; Snows Road; Snow's Pond Road; Sunset Ridge Road 210 (including Sunset Ridge Apartments, 176 Sunset Ridge Road). MAKINSONS: Country Path Road; Coveyduck Place; Draghedea Road; Emeraldvale Road; Gould's Road; Grasbo Acres; Gut Road; Hales Mill Road; Hodgewater Line (Makinsons from the Trans-Canada Highway to the South River municipal boundary just east of Salmon River Drive); Juniper Stump 299

Road; Kent Place; Leahy's Road; Ridge Road; Salmon River Drive; Turkswater Road; and Veterans Memorial Highway.

	ELECTORAL DISTRICT OF HARBOUR MAIN: OFFICIAL RESULTS											
No.	Poll	Eligible '	Voters		Ball	ots Counted						
		Revised 2021 List	Number of Swear Ins at the Polls	CHADWICK, CONWAY MURPHY, Rejected Tony OTTERNHEIMER, George Ballots NDP Helen LIB PC				Total Ballots				
1	Advance Poll	10,823	101	33	441	548	4	1.026				
2	2 Special Ballots 11,004 -				2,739	1,882	67	4,883				
				228	3,180	2,430	71	5.909				

## **ELECTORAL DISTRICT OF HARBOUR MAIN VOTER TURNOUT RESULTS**

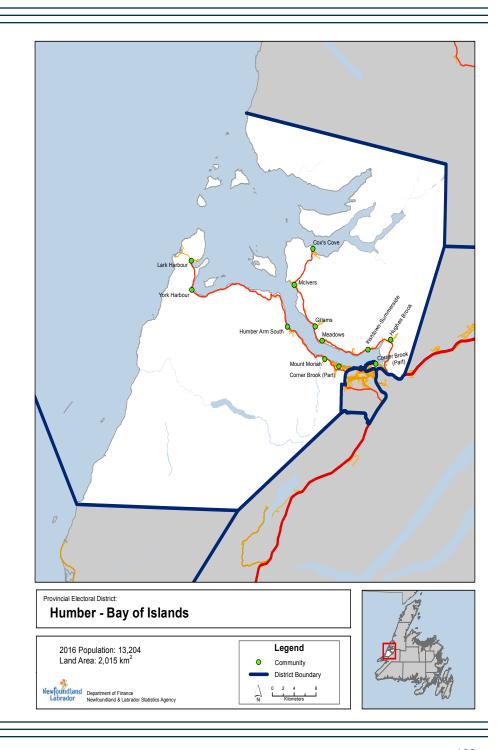
No.	Polling Division	No. of Electors	Advance Polls	Special Ballot Round One	Special Ballot Round Two	Total Voted	Turnout (%)
01	Harbour Main	398	44	95	79	218	54.77%
02	Harbour Main	394	48	31	128	207	52.54%
03	Harbour Main	541	69	67	193	329	60.81%
04	Harbour Main	348	53	28	84	165	47.41%
05	Harbour Main	328	55	34	98	187	57.01%
06	Harbour Main	436	41	30	162	233	53.44%
07	Harbour Main	370	34	28	103	165	44.59%
08	Harbour Main	204	26	16	52	94	46.08%
09	Harbour Main	231	24	19	50	93	40.26%
10	Harbour Main	297	56	28	108	192	64.65%
11	Harbour Main	358	48	62	120	230	64.25%
12	Harbour Main	203	35	22	66	123	60.59%
13	Harbour Main	267	39	32	112	183	68.54%
14	Harbour Main	285	37	47	105	189	66.32%
15	Harbour Main	371	27	60	128	215	57.95%
16	Harbour Main	326	11	44	142	197	60.43%
17	Harbour Main	318	25	29	128	182	57.23%
18	Harbour Main	205	11	34	84	129	62.93%
19	Harbour Main	232	3	29	96	128	55.17%
20	Harbour Main	247	7	37	94	138	55.87%
21	Harbour Main	269	3	28	132	163	60.59%
22	Harbour Main	217	7	28	98	133	61.29%
23	Harbour Main	224	4	21	105	130	58.04%
24	Harbour Main	252	9	27	123	159	63.10%
25	Harbour Main	239	4	20	104	128	53.56%

# **ELECTORAL DISTRICT OF HARBOUR MAIN VOTER TURNOUT RESULTS**

No.	Polling Division	No. of Electors	Advance Polls	Special Ballot Round One	Special Ballot Round Two	Total Voted	Turnout (%)
26	Harbour Main	183	2	27	85	114	62.30%
27	Harbour Main	247	13	16	107	136	55.06%
28	Harbour Main	263	13	16	108	137	52.09%
29	Harbour Main	291	11	20	110	141	48.45%
30	Harbour Main	190	8	11	61	80	42.11%
31	Harbour Main	238	9	19	70	98	41.18%
32	Harbour Main	310	41	19	64	124	40.00%
33	Harbour Main	257	27	18	79	124	48.25%
34	Harbour Main	243	11	16	72	99	40.74%
35	Harbour Main	441	29	54	105	188	42.63%
36	Harbour Main	335	64	13	72	149	44.48%
37	Harbour Main	296	42	22	81	145	48.99%
38	Harbour Main	197	13	12	87	112	56.85%
39	Harbour Main	213	16	18	59	93	43.66%
40	Harbour Main	339	6	10	166	182	53.69%

POLLING DIVISION
RECAPITULATION OF VOTES
FOR THE ELECTORAL DISTRICT OF
HUMBER - BAY OF ISLANDS

February 13, 2021 Provincial General Election



# **ELECTORAL DISTRICT OF HUMBER - BAY OF ISLANDS: SUMMARY OF POLLING DIVISIONS**

Total number of Polling Divisions in District: 40

	Total Number of Registered Electors in District: 10,399	
Poll	Boundary Descriptions	Registered Electors
1	CORNER BROOK: Bear Head Road; Humber Road (Even numbers 144 to 274, odd numbers 145 to 257, including Corner Brook Housing Apartments, 144 and 146 Humber Road; and Scott Apartments, 160 Humber Road); River Park Place; Riverside Drive (Both sides of Riverside Drive from the intersection of Riverside Drive and Humber Road); and Stan Dawe Terrace.	255
2	CORNER BROOK: Dunfield Place; Johnson's Avenue (Including Johnson's Apartments, 19 Johnson Avenue); Lear's Road; Olympic Place; Osmond's Avenue; Piercey's Lane; Pittman's Lane; Sceviour's Lane; Sherwood Avenue; Smith's Road; Townview Road; and Veteran Square (Including Doyle's Apartments, 3 Veteran Square).	327
3	CORNER BROOK: Bannister's Road; Doves Road; Edinburgh Avenue; Halstead Avenue; Harbourview Road; Middle Lane; Primrose Avenue; and Princess Avenue.	282
4	CORNER BROOK: Batstone's Road; Cook's Avenue; Fudge's Road (Including Premier Apartments, 52 to 54 Fudges Road); Harvey Road; Hillcrest Road; Power's Avenue; Quinton Street; and Seaward's Avenue.	386
5	CORNER BROOK: Ford's Road; Premier Drive (Including Doyle's Apartment, 125 Premier Drive and Mountain View Retirement Centre, 161 Premier Drive); Spencer Street; St. John's Avenue; and St. Mark's Avenue (Including Cole's Apartments, 30 St. Mark's Avenue).	329
6	CORNER BROOK: Batten's Road; Blomidon View Road; Clarence Street (Including Hiscock Manor, 41 Clarence Street and Willow House, 47 Clarence Street); First Avenue; and Peddle's Lane.	249
7	CORNER BROOK: Fisher's Road; Fradshams Lane; Gearyville Road; Hillside Road; Humber Road (Even numbers 2 to 68, odd numbers 9 to 71); Lynche's Lane; MacDonald's Hill; McCarthy's Lane; McWhirter's Lane; Michaels Lane; Moore's Lane; Old Humber Road (Including Bayview Condominiums numbers 10,11 and 12); Riverside Drive (The south side of Riverside Drive from the intersection of Riverside Drive and Lewin Parkway, to the intersection of Riverside Drive and eastern entrance to the old gypsum plant); and Theatre Road.	212
8	CORNER BROOK: Eddy's Lane, Farnell's Lane; Guy's Lane; Hillview Road; Keough's Lane; Layden's Lane; Mattie Mitchell Avenue; Park Lane; Penney's Lane; Randell's Lane; Riverhead Road; Riverside Drive (Both sides of Riverside Drive and Humber Road, to the intersection of Humber Road to the eastern entrance of the old gypsum plant); Robertson's Road; and Station Road.	301
9	CORNER BROOK: Dingwell's Lane; Gillett's Lane; Humber Road (Even and odd numbers 72 to 143); Second Avenue; Third Avenue; and Washington Street.	250
10	IRISHTOWN-SUMMERSIDE (IRISHTOWN) and HUGHES BROOK: Irishtown-Summerside. Main Street (Also known as Highway 440, even numbers 2 to 244, odd numbers 1 to 221, including Bay Shore Estates, 38-60 Main Street, Irishtown). The Town of Hughes Brook including Brook Crescent; First Avenue; Garden Road; Lidstone's Drive; Lidstone's Drive Extension; Park Drive; Suley's Road; Webbers Road; and White's Road.	439

#### **ELECTORAL DISTRICT OF HUMBER - BAY OF ISLANDS: SUMMARY OF POLLING DIVISIONS** Total number of Polling Divisions in District: 40 Total Number of Registered Electors in District: 10,399 **Boundary Descriptions** Registered Electors IRISHTOWN-SUMMERSIDE (IRISHTOWN): Anderson's Lane; Byrne's Lane; Celtic Street; Clover Street; Colsons Road; Highland Street; Humberview Road; Jarvis Road; Main Street (Also known as Highway 440, even numbers 246 to 278, odd numbers 223 to 365); Meadow Lane; Millview Road; 11 320 Mishaud's Road; Ocean Drive; Park Lane; Parson's Lane; Penney's Lane; School Lane Extension; Shamrock Crescent; Simms Lane; Terry's Road; Wells Lane; and Young's Lane. IRISHTOWN-SUMMERSIDE (SUMMERSIDE): Brake Heights; Brook Street; Christopher's Cove Road; Davis Cove Road; Hanns Lookout Road; Loder's Lane; Murphy's Lane; Park Drive; Pynn's Pond Road; Sheppard's Road; Smallwood Drive; Smith's Road; Stares Road; Sweet's Road; Taylor's Road; and 208 Whites Road. IRISHTOWN-SUMMERSIDE (SUMMERSIDE): Fourth Avenue; Main Street (Also known as Highway 440, odd numbers 331 to 605, even numbers 376 to 13 282 562); McAuleys Road; Penneys Road; Second Avenue; and Wheelers Road. MEADOWS: Anderson's Lane; Brake's Lane (Including Mountain View House, 1 to 3 Brake's Lane); Brake's Road; Brook Street; Church Street; Community Hall Road; Country Road; Forest Hill Road; Garden Drive; Hall Road; High Street; Hillcrest Road; Humberview Road; Marine Drive; McCarthy's 291 Road; Meadow Crescent; Mountainview Road; Pioneer Avenue; School Road; Spruce Lane; Tucker's Hill; and Woodcrest Avenue. 214 MEADOWS: Main Street (Also known as Highway 440 and North Shore Highway, odd and even numbers 1 to 215). GILLAMS: The Town of Gillams including Bayview Crescent; Beach Lane; Farm Road; First Avenue; Forest Drive; Meadow Heights; Meadow Heights 313 16 Extension; Mill Road; North Shore Highway; Parkvale Drive; Pioneer Avenue; Second Avenue; and Wharf Road. MCIVERS: Main Street (Also known as North Shore Highway or Highway 440, even numbers 2 to 62 and odd numbers 1 to 139). 196 MCIVERS: Beach Road; Burridge Road; Lovells Road; Lower Cove Road; Lower Cove Road Extension; Main Street (Also known as North Shore Highway or Highway 440, even numbers 64 to 88, odd numbers 141 to 171); Park Road; Park Road Extension; Ricketts Road (Formerly Dump Road); and Wharf 204 18 Road. COX'S COVE: Bayview Drive; Hillview Drive; Main Street (Odd numbers 1 to 89, even numbers 2 to 90); Marine Drive; Mill Road; Park Drive; Water 257 Street: and Woodhead Crescent. COX'S COVE: Brookwell Drive; Central Street; Country Road; Driftwood Avenue; Hank's Road; Hillbrook Crescent; Main Street (Odd numbers 91 to 20 281 131, even numbers 92 to 156); Oceanview Drive; Sunset Crescent; and Willow Drive. CORNER BROOK: Griffin Drive (Odd and even numbers 1 to 290, from St. Mary's Brook to approximately 1 kilometre from Degrouchy Point); Leggo's 218 Avenue; O'Brien's Avenue; Petley Street; Sheppard's Avenue; St. Aiden's Road; and Water Street (Odd and even numbers 3 to 57). CORNER BROOK: Blanchard's Avenue; Byrne's Avenue; Curling Street (Even numbers 108 to 266, odd numbers 109 to 287); Lewin Parkway (The northern side of Lewin Parkway from O'Connell Drive to Curling Street); O'Connell Drive (That portion from the intersections of Lewin Parkway to 141

Woodbine Avenue); O'Rourke's Avenue; Parkway Heights; Parson's Lane; and Woodbine Avenue (Odd numbers 5 to 55).

#### **ELECTORAL DISTRICT OF HUMBER - BAY OF ISLANDS: SUMMARY OF POLLING DIVISIONS** Total number of Polling Divisions in District: 40 Total Number of Registered Electors in District: 10,399 **Boundary Descriptions** Registered Electors CORNER BROOK: Baileys Lane; Barrett's Road; Barry Place; Boland's Avenue; Brakes Road; Compagnon's Lane; Conway Road; Dunbar Avenue; Griffin Drive (Odd and even numbers 291 to 554); Lewis Avenue; McEacheran's Avenue; Musseau's Avenue; Noseworthy's Lane; St. Mary's Road; Star Street; 237 and Weir Place. CORNER BROOK: Cooper's Road; Petries Street (Odd and even numbers 7 to 232); Porter's Lane; and Stone's Road. 274 CORNER BROOK: Burton's Lane; Candow Drive; Georgetown Road (Even and odd numbers 142 to 303); Glenwood Avenue; Greenwood Avenue; Mar-295 tin's Lane; Parkwood Avenue; Ridgewood Avenue; and Wildwood Avenue. CORNER BROOK: Dawe Place; Doman's Lane; Hilliards Road; Knight's Road; Mcleod's Lane; O'Connell Drive (Even and odd numbers 566 to 856, from the intersections of Woodbine Avenue to Petries Street, including Lohnes Seniors Complex, 652 O'Connell Drive); Snook's Lane; Verge Place; and 299 Wareham's Road. CORNER BROOK: Allen's Road; Bartlett's Avenue; Brookside Avenue; Clifton Avenue; Connors Road; Dale Street; Day's Road; Hayes Road; Killick Place; 269 Pike's Avenue; Samm's Road; and Young's Avenue. CORNER BROOK: Curling Street (Even numbers 270 to 510, including Brake's Personal Care Home, 292 Curling Street, odd numbers 289 to 511); and 28 293 Georgetown Road (Odd and even numbers 3 to 141). CORNER BROOK: Basha Place; Birchy Cove Drive; Brosnan Street; Farewell Place; Joyce Place; Penway Street; Quigley Place; Woodbine Avenue (Even 307 numbers 8 to 34); and Woodcrest Avenue. MOUNT MORIAH: Bennett's Lane; Butt's Lane; Council Road; and Main Street. 235 MOUNT MORIAH: Birchy Drive; Cochrane Lane; Davis Drive; Hussey's Lane; MacDonald Drive; Morrison's Lane; Murley's Drive; Park Lane; Serpentine 31 301 Road; Soper's Drive; Stella Street; Sweetapple Drive; Tower Road; and Welshman's Drive. JOHN'S BEACH: The community of John's Beach including Companions Road; Dennis Road; John's Beach Lane; Main Street (Also known as Route 32 108 450); Parson's Road; and Wildwood Avenue. BENOIT'S COVE: Dormody Road; Fifth Avenue; Fir Avenue; First Avenue; Fourth Avenue; Gulf Drive; Hillcrest Road; Innis Mara Drive; Main Road (Also 255 33 known as Route 450, odd numbers 447 to 575, even numbers 456 to 572); Second Avenue; and Third Avenue. BENOIT'S COVE: Forestry Road; Hillview Road; Hynes Road; Pennhaven Drive; Rumbolt's Road; Russells Lane; and Webcon Road. 268 BENOIT'S COVE: Bennett Lane; Bourgeois Lane; Cammies Road; Graveyard Road; Hayward Boulevard; Main Road (Also known as Route 450, odd num-236 bers 187 to 445, even numbers 238 to 454); Molly's Road; and Park Drive. HALFWAY POINT: The community of Halfway Point including Chaytors Road; Crockers Road; Donahue's Road; Route 450; Shady Lane; and Shoreline 36 199 Road. FRENCHMAN'S COVE (BAY OF ISLANDS): The Town of Frenchman's Cove including Boland's Road; Frenchman's Cove Point; Island View Road; John 174

Frank's Road; Main Road (Also known as Route 450); Salt Water Road; Strickland's Road; and Sunset Place.

## **ELECTORAL DISTRICT OF HUMBER - BAY OF ISLANDS: SUMMARY OF POLLING DIVISIONS** Total number of Polling Divisions in District: 40 Total Number of Registered Electors in District: 10,399 **Boundary Descriptions** Registered Electors YORK HARBOUR: The Town of York Harbour including Balsom Drive; Beach Road; Byrne's Road; Child's Road; Copper Mine Brook; Eagle's Nest; Kendell's Lane; Main Street (Also known as Route 450); Mountainview Road; Number 4 Brook; Ocean View Lane; Sheppard's Lane; Snooks Lane; and 295 Wheeler's Lane. LARK HARBOUR: Beacon Road; Birchy Hill Road; Child's Road; Harbourview Road; Joyce Road; Little Port Road; Pennell's Road; and Traverse Road. 203 LARK HARBOUR: Bottle Cove Road; Main Street (Also known as Route 450, including Blow Me Down Retirement Centre, 195A Main Street); Park & 196 40 Youden Road; and Town Hall Road.

	ELECTORAL DISTRICT OF HUMBER - BAY OF ISLANDS: OFFICIAL RESULTS										
No.	Poll	Eligible Vot	ers	Ballots Counted							
		Revised 2021 List	Number of Swear Ins at the Polls	s at Stelman Eddie Robert Ballots				Total Ballots			
1	Advance Poll	10,359	30	149	333	53	4	539			
2	Special Ballots	10,399	-	592	2,655	391	87	3,725			
				741	2,988	444	91	4,264			

# ELECTORAL DISTRICT OF HUMBER - BAY OF ISLANDS VOTER TURNOUT RESULTS

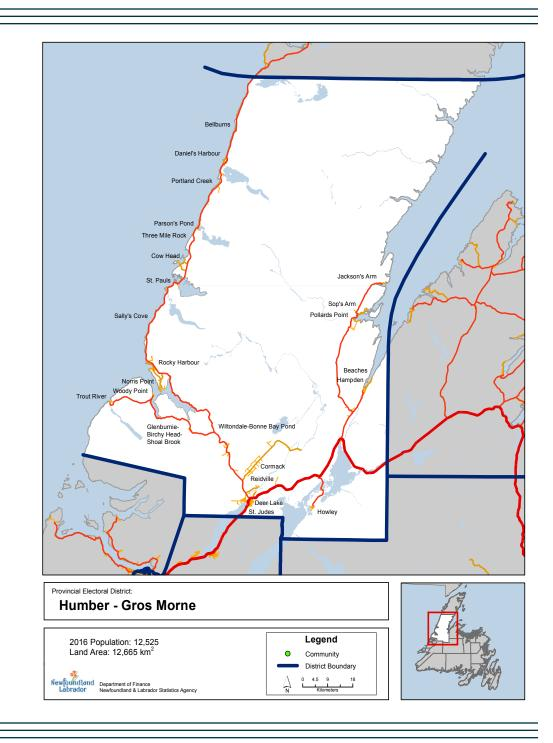
No.	Polling Division	No. of Electors	Advance Polls	Special Ballot Round One	Special Ballot Round Two	Total Voted	Turnout (%)
01	Humber - Bay of Islands	254	35	17	50	102	40.16%
02	Humber - Bay of Islands	333	52	37	61	150	45.05%
03	Humber - Bay of Islands	287	54	15	54	123	42.86%
04	Humber - Bay of Islands	391	53	27	79	159	40.66%
05	Humber - Bay of Islands	325	27	70	67	164	50.46%
06	Humber - Bay of Islands	253	31	15	68	114	45.06%
07	Humber - Bay of Islands	212	18	17	62	97	45.75%
08	Humber - Bay of Islands	308	27	16	53	96	31.17%
09	Humber - Bay of Islands	256	35	28	48	111	43.36%
10	Humber - Bay of Islands	439	14	38	148	200	45.56%
11	Humber - Bay of Islands	349	3	12	115	130	37.25%
12	Humber - Bay of Islands	211	4	7	73	84	39.81%
13	Humber - Bay of Islands	293	3	19	95	117	39.93%
14	Humber - Bay of Islands	299	7	40	96	143	47.83%
15	Humber - Bay of Islands	212	0	11	92	103	48.58%
16	Humber - Bay of Islands	320	7	16	123	146	45.63%
17	Humber - Bay of Islands	155	4	12	52	68	43.87%
18	Humber - Bay of Islands	248	1	0	111	112	45.16%
19	Humber - Bay of Islands	269	0	2	102	104	38.66%
20	Humber - Bay of Islands	289	2	11	114	127	43.94%
21	Humber - Bay of Islands	225	12	13	52	77	34.22%
22	Humber - Bay of Islands	140	2	2	32	36	25.71%
23	Humber - Bay of Islands	249	22	18	72	112	44.98%
24	Humber - Bay of Islands	274	19	33	87	139	50.73%
25	Humber - Bay of Islands	291	8	19	74	101	34.71%
26	Humber - Bay of Islands	301	24	51	60	135	44.85%

# **ELECTORAL DISTRICT OF HUMBER - BAY OF ISLANDS VOTER TURNOUT RESULTS**

No.	Polling Division	No. of Electors	Advance Polls	Special Ballot Round One	Special Ballot Round Two	Total Voted	Turnout (%)
27	Humber - Bay of Islands	291	19	37	95	151	51.89%
28	Humber - Bay of Islands	294	18	35	71	124	42.18%
29	Humber - Bay of Islands	316	10	30	73	113	35.76%
30	Humber - Bay of Islands	241	5	23	102	130	53.94%
31	Humber - Bay of Islands	304	7	20	98	125	41.12%
32	Humber - Bay of Islands	108	0	10	38	48	44.44%
33	Humber - Bay of Islands	265	3	11	103	117	44.15%
34	Humber - Bay of Islands	270	0	4	98	102	37.78%
35	Humber - Bay of Islands	241	4	5	87	96	39.83%
36	Humber - Bay of Islands	199	5	8	64	77	38.69%
37	Humber - Bay of Islands	186	1	4	90	95	51.08%
38	Humber - Bay of Islands	310	1	10	147	158	50.97%
39	Humber - Bay of Islands	207	0	2	83	85	41.06%
40	Humber - Bay of Islands	194	1	10	70	81	41.75%

POLLING DIVISION
RECAPITULATION OF VOTES
FOR THE ELECTORAL DISTRICT OF
HUMBER - GROS MORNE

February 13, 2021 Provincial General Election



## **ELECTORAL DISTRICT OF HUMBER - GROS MORNE: SUMMARY OF POLLING DIVISIONS** Total number of Polling Divisions in District: 39 Total Number of Registered Electors in District: 9,948 **Boundary Descriptions** Registered Electors JACKSON'S ARM: The Town of Jackson's Arm including Church Road; Clinic Road; Combdon's Lane; Dyke's Lane; Ford's Road; Godfather's Cove Road; Hedderson's Lane; Main Street (also known as Highway 420); Old Jackson's Arm Road; Osmond's Road; Reid's Point (formerly Janes Road); Trailer 234 Court Road; and Wick's Road. SOPS ARM: The community of Sops Arm. 130 POLLARD'S POINT: The community of Pollard's Point including Academy Drive (including Main River Retirement Manor); Apple Tree Road; Aspen Lane; Birchview Lane; Cherry Tree Lane; Corner Brook Road; Country Cove Road; Droverville Road; Fortune Lane; Garden Road; Gooseberry Road; 246 Hillview Road; Islandview Road; Juniper Lane; Long Beach Road; Main Street; Middle Road; Oceanview Lane; and Waterhouse Road. HAMPDEN, ROOMS, GEORGE'S COVE, FOX POINT, BEACHES: The Town of Hampden including Bank's Lane; Chouse Brook Road; Church Street; Circular Road; Community Park Road; Country Road; Elm's Place; Forest Road; Fudge's Road; Gale Place; Heath's Lane; Main Road; Marine Drive; Misik 446 Heights; Osmond's Avenue; Palace Avenue; Parsons' Lane; Regular's Lane; Seaside Drive; Stride's Hill; and Well's Lane. The communities of Rooms, George's Cove, Fox Point and Beaches. HOWLEY: The Town of Howley including Birch Road; Birchy Cove Road; Boot Brook Road; Cemetery Road; Deep Cove Road; Deep Cove Road Extension; Eleventh Avenue; Farm Road; First Avenue; Goose Cove Road; Howley Road; Kelly's Point; Kelvin Brook Road; Lakeview Road; Lunch Point Road; 259 Loon Crescent; Main Street; Miramichi Drive; Murray's Pond; Ninth Avenue; Park Road; Partridgeberry Point; Poplar Road; Route 401; Sandy Stream; School Road; Second Avenue; Station Road; Third Avenue; and Winsor Avenue. DEER LAKE: Airport Avenue; Airport Avenue Extension; Boulos Place; Eighth Avenue; Giles Crescent; Langdon's Avenue; Lucas Place; Old Bonne Bay Road (including NuDawn Apartments and Cottages, 7 Old Bonne Bay Road); Owens Drive; Seventh Avenue; Wallace Place; Wellon Drive; and Wood-388 ford Drive. 7 DEER LAKE: Fifth Avenue; Fifth Avenue Extension; Hancock's Road; King's Lane; Sixth Avenue; and Tulk's Lane. 264 297 DEER LAKE: High Street; Juniper Street; Maple Street; Shears Place; Wight's Lane; and Willow Place. DEER LAKE: Commerce Street; Douglas Lane; Olivia Lane; Reid's Lane; Trailer Court Road; Wight's Road; and Williams Avenue. 221 10 DEER LAKE: Chaulk's Lane; First Avenue; Fourth Avenue; Second Avenue; Third Avenue; and Xavier Lane. 181 DEER LAKE: Birch Street; Clinic Drive; Colbourne Street; Farm Road; Jewer's Lane; Morey Avenue; Thomey Place; and Young's Avenue. 182 11 DEER LAKE: Chapel Hill Road; Church Street; Crescent Street; Goodyear's Lane; Mayor Avenue; Nicholsville Road (odd numbers 1 to 35 and even num-269 12

bers 2 to 30); North Main Street; Pennell's Lane; Pine Street; Poplar Road; Powell's Lane; South Main Street; Spence's Lane; and Spruce Street.

# **ELECTORAL DISTRICT OF HUMBER - GROS MORNE: SUMMARY OF POLLING DIVISIONS**

Total number of Polling Divisions in District: 39

	Total Number of Registered Electors in District: 9,948									
Poll	Boundary Descriptions	Registered Electors								
13	DEER LAKE: Canal Road; Middle Road; Philip Drive; and St. George's Street.	233								
14	DEER LAKE: Edward Street; Elizabeth Avenue; and Garden Road.	246								
15	DEER LAKE: Aspen Lane; Devon Row; Dr. T. Milton Green Square; Forest Drive; Gatehouse Road; Glide Lake Road; Hinks Lane; Lakeview Crescent; Main Dam Road; Peddle's Road; and Squires Road.	256								
16	DEER LAKE and ST. JUDES: Deer Lake: Ridgeview Road; Spillway Road; and Sundara West. The Community of St. Judes (including Pool's Road, Felix Road and Trans-Canada Highway).	222								
17	DEER LAKE: Bennett Avenue; Evan's Lane; Kerwin Place; Lakeside Drive; Nicholsville Road (even numbers 64 to 178, odd numbers 117 to 271 including Deer Lake Manor, 117 to 123 Nicholsville Road); Pine Tree Drive; and Queen Street.	372								
18	DEER LAKE: Bailey's Avenue; Ball Street; Cross's Lane; Dr. D. D. MacDonald Drive; Humber View Drive; Jeddore's Lane; Kennedy Street; Lera Street; Lush's Lane; Moss' Lane; Murdoch Drive; Oake's Road; Park Lane; Reginald Drive; Riverside Drive; Shaw's Lane; and Tower Road.	443								
19	DEER LAKE: Albert Lane; Amanda Avenue; Birchview Place; Goose Arm Road; Grace Avenue; Hillside Drive; Islandview Heights; Jack's Place; Joel's Crescent; Katelyn Place; McCarthy Place; Mountain View Place; Nichols Drive; Riverview Place; Scott Drive; Sunrise Crescent; Tiffany Avenue; and Valley View Drive.	388								
20	DEER LAKE: Cross's Heights; George Aaron Drive; Meadow Lane; Riverbank Road; and Stella's Place.	274								
21	REIDVILLE: The Town of Reidville including Circular Road; Circular Road Extension; Community Square; Community Square Extension; Elms Street; Forest Road; Herb Street; Hillview Drive; Kennedy Drive; Lodge Street; Meadow Brook Road; Old Rocky Brook Road; Pearl's Lane; Reid's Lane; Reid's Lane; Reid's Lane; Reid's Lane; Reid's Lane; Reid's Lane; Road (also referred to as Main Street); Riverview Road; Rocky Brook Road; and Tranquil Waters Estates; and Viking Trail (also known as Route 430).	419								
22	CORMACK: Alder Avenue; Ash Avenue; Aspen Avenue; Balsam Avenue; Birch Avenue; Cherrywood Drive; Fir Crescent; Juniper Avenue; Larch Avenue; Maple Avenue; Oak Crescent; Pine Avenue; Pine Avenue Extension; Poplar Crescent; Silverwood Crescent; Spruce Avenue; Viking Trail (also Highway 430 from the Cormack intersection, north along Highway 430 for a distance of approximately 3.5 km); White River Road; and Willow Avenue.	223								
23	CORMACK: Tamarack Drive; and Veteran's Drive.	238								
24	BONNE BAY POND and WILTONDALE: The community of Wiltondale including Depot Road; and Old Bonne Bay Highway (also known as Viking Trail and Highway 430, from Cormack to Wiltondale, excluding that portion beginning at the Cormack intersection and extending a distance of 3.5 km toward Wiltondale). The community of Bonne Bay Pond incluiding Highway 430; Jack Ladder Road; Pond View Road; Old Bonne Bay Pond Road; Rocky Pond Road; Shady Loop Road; Spruce Hill Road; Sunset Drive; The New Road; and White Hills Road.	119								
25	TROUT RIVER: Fisher Drive; Hann's Lane; Herb Street; and Main Street.	212								
26	TROUT RIVER: Duke Street; Feeder Lane; Highway 431; Hillcrest Road; Mountain Drive; Old Highway; Riverside Drive; Rose Avenue; Victoria Street; and Woodlands Road.	203								

## **ELECTORAL DISTRICT OF HUMBER - GROS MORNE: SUMMARY OF POLLING DIVISIONS** Total number of Polling Divisions in District: 39 Total Number of Registered Electors in District: 9,948 **Boundary Descriptions** Registered Electors WOODY POINT, CURZON VILLAGE, and WINTER HOUSE BROOK: The Town of Woody Point including Back Road; Beach Road; Church Lane; Cox's Lane; Cross Lane; Lodge Lane; Main Road; Roberts Road; Trout River Road (also known as Route 431); Water Street; and Wilton Lane. The community of 27 259 Curzon Village including Burden's Lane; Crawley's Brook Lane; Crawley's Cove Road; Fisherman's Road; and Gillam Road. The community of Winter House Brook including Hann's Lane; Lee's Lane; Main Road; Marshall's Lane; and Payne's Brook Road; and Payne's Point Road. GLENBURNIE, BIRCHY HEAD and SHOAL BROOK: The town of Glenburnie including Beach Road; Glenburnie Road; MacKenzie Road; and Tableland Drive. The town of Birchy Head including Goosneys Lane; Silver Point; Silverton Road; and Tableland Drive. The town of Shoal Brook including Bur-168 den's Lane; Shoal Brook Drive; and Tableland Drive. NORRIS POINT: Beach Road; Ben's Lane; Circular Drive; Crocker's Lane; Gill's Lane; Harbourview Drive (including R F Dove Complex, 18 Harbourview Drive); Harbour Road; Hospital Road; Jenniex's Lane; Kingdom Drive; Leslie's Lane; Major's Lane; McKenzie's Lane; Mercer's Lane; Neddies Harbour 298 Road; Park House Road; Reid's Lane; and Whale Cove Road (also known as Wild Cove Road and Fishery Road). NORRIS POINT: Bugden's Cove Road; Church Lane; Clarke's Lane; Cottage Lane; Hiscock's Lane; Holland Memorial Drive; Laing's Lane; Main Street (also known as Route 430-15 including Bonne Bay Health Centre, 131 to 133 Main Street); Maynard's Road; Pierce's Lane; Sacrey's Lane; Samm's 266 Road; Stone's Lane; Walsh's Lane. ROCKY HARBOUR: Birch Lane; Crestview Lane; Evergreen Lane; Juniper Lane; Lookout Road; Pond Road; Spruce Lane; and West Link. 266 ROCKY HARBOUR: Bayview Road; Berry Heights; Circular Lane; Driftwood Lane; Hillside Drive; Main Street South; Old Cove Road; Park Drive; Payne's 237 Path; Ryan's Road; Sam's Lane; Watts Lane; Wight's Lane; and Young's Lane. ROCKY HARBOUR and SALLY'S COVE: Rocky Harbour: Bottom Brook Heights; Butt's Lane; Eastern Drive; Ellsworth's Lane; Harbour Drive; Harbourview Drive; Kin Place; Main Street North; Oceanview Drive; Parsons Lane; Pioneer Lane; Rectory Lane; Shearakin Road; Shears Lane; Shears Village Lane; 268 Spring Lane; and Westview Lane. Sally's Cove: The community of Sally's Cove including Hewlin's Lane; Laing's Lane; and Route 430. ST. PAULS: The Town of St. Pauls including Bennett's Lane; Everett's Road; Fox's Road; Line Path; Main Street; Park Street; Percy's Lane; and Viking 203 Trail (also known as Route 430). COW HEAD: Access Road South (also known as Route 430-21 South); Access Road North (also known as Route 430-21 North); Brown's Lane; Corner Road; Cow's Head Road; D.W. Drive; Dorset Drive; Grades Avenue; Harmony Drive; Hutchings Drive; Juniper Lane; Main Street; Parks Drive; Seashore 329 Drive; Shears Road; Spruce Road; Subdivision Road; Sunset Drive; Tucker's Cove Road and Veterans Drive. PARSON'S POND AND THREE MILE ROCK: Blanchard's Lane; Garden Road; Keough's Bend; Keough's Lane; Mountainview Lane; North Street; Ocean Lane; Payne's Lane; Route 430 (also known as Viking Trail); Sports Avenue (including Charlotte/Elizabeth Seniors Manor, 12 Sports Avenue); Springhill 371 Drive; Spruce Grove; St. Francis Avenue; Subdivision Road; Thornhill's Drive; Verge's Lane; Waterfront Road; and Wildwood Avenue. The community of Three Mile Rock.

PORTLAND CREEK: The community of Portland Creek including Circular Road; Head Road; Main Street; Tom's Lane; and Wentzell's Road.

63

	ELECTORAL DISTRICT OF HUMBER - GROS MORNE: SUMMARY OF POLLING DIVISIONS								
	Total number of Polling Divisions in District: 39								
	Total Number of Registered Electors in District: 9,948								
Poll	Boundary Descriptions	Registered Electors							
38	DANIEL'S HARBOUR: The Town of Daniel's Harbour including Bank Street; Bill's Woods Path; Church Lane; Circular Road; Clinic Hill; Daniel's Harbour By Pass Road (also known as Highway 430); Depot Road; Forest Road; Francis Path; Garden Road; Humber's Avenue; Ingram's Avenue; Kelly's Lane; Main Street; Pearce's Lane; Perry's Lane; Regan Drive; Stadium Road; Storefront Road; Terra Nova Road; Waterfront Road; Wilton's Hill; Winter Garden; and Winterhouse Road.	202							
39	BELLBURNS: The Town of Bellburns including Hillcrest Loop; Main Street; Nim's Road; Ocean Drive; Pittman's Lane; Riverbank Road; and Route 430 (also known as Viking Trail).	53							

	ELECTORAL DISTRICT OF HUMBER - GROS MORNE: OFFICIAL RESULTS									
No.	Poll	Eligible Vot	ers	Ballots Counted						
		Revised 2021 List	Number of Swear Ins at the Polls	at Andrew Jim Sheina Ballots				Total Ballots		
1	Advance Poll	9,920	40	642	281	27	1	951		
2	Special Ballots	9,948	-	2,196	1,211	80	22	3,509		
				2,838	1,492	107	23	4,460		

# **ELECTORAL DISTRICT OF HUMBER - GROS MORNE VOTER TURNOUT RESULTS**

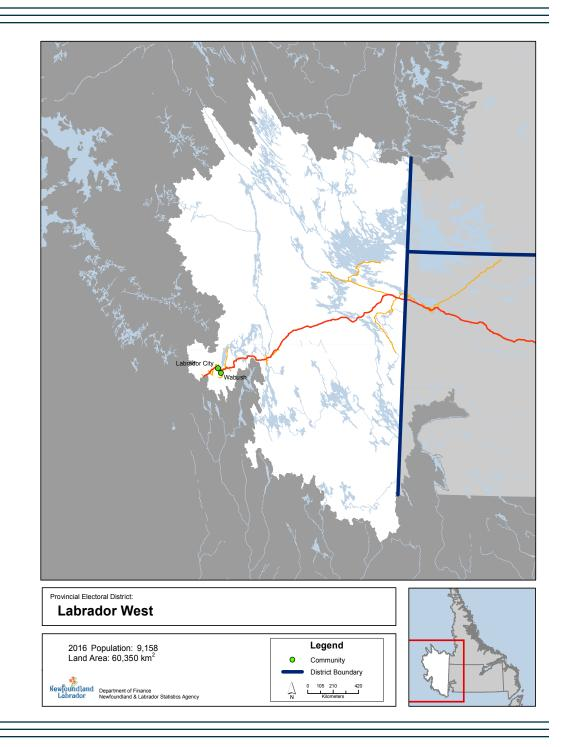
No.	Polling Division	No. of Electors	Advance Polls	Special Ballot Round One	Special Ballot Round Two	Total Voted	Turnout (%)
01	Humber - Gros Morne	233	0	14	126	140	60.09%
02	Humber - Gros Morne	129	0	8	56	64	49.61%
03	Humber - Gros Morne	254	2	8	68	78	30.71%
04	Humber - Gros Morne	460	34	31	132	197	42.83%
05	Humber - Gros Morne	275	6	9	110	125	45.45%
06	Humber - Gros Morne	384	72	40	92	204	53.13%
07	Humber - Gros Morne	265	54	19	57	130	49.06%
08	Humber - Gros Morne	310	50	31	74	155	50.00%
09	Humber - Gros Morne	223	33	17	42	92	41.26%
10	Humber - Gros Morne	188	39	12	50	101	53.72%
11	Humber - Gros Morne	179	40	13	26	79	44.13%
12	Humber - Gros Morne	279	38	35	45	118	42.29%
13	Humber - Gros Morne	235	44	16	56	116	49.36%
14	Humber - Gros Morne	250	46	39	66	151	60.40%
15	Humber - Gros Morne	259	65	22	72	159	61.39%
16	Humber - Gros Morne	230	18	23	52	93	40.43%
17	Humber - Gros Morne	376	40	80	77	197	52.39%
18	Humber - Gros Morne	455	43	25	146	214	47.03%
19	Humber - Gros Morne	413	64	34	136	234	56.66%
20	Humber - Gros Morne	288	51	22	98	171	59.38%
21	Humber - Gros Morne	436	41	20	163	224	51.38%
22	Humber - Gros Morne	225	2	10	71	83	36.89%
23	Humber - Gros Morne	243	8	8	72	88	36.21%
24	Humber - Gros Morne	122	3	10	64	77	63.11%
25	Humber - Gros Morne	213	1	21	63	85	39.91%
26	Humber - Gros Morne	207	0	16	98	114	55.07%

# **ELECTORAL DISTRICT OF HUMBER - GROS MORNE VOTER TURNOUT RESULTS**

No.	Polling Division	No. of Electors	Advance Polls	Special Ballot Round One	Special Ballot Round Two	Total Voted	Turnout (%)
27	Humber - Gros Morne	266	1	21	98	120	45.11%
28	Humber - Gros Morne	175	1	11	77	89	50.86%
29	Humber - Gros Morne	299	10	9	87	106	35.45%
30	Humber - Gros Morne	262	24	10	89	123	46.95%
31	Humber - Gros Morne	277	32	17	95	144	51.99%
32	Humber - Gros Morne	239	36	12	62	110	46.03%
33	Humber - Gros Morne	268	50	7	83	140	52.24%
34	Humber - Gros Morne	201	2	1	48	51	25.37%
35	Humber - Gros Morne	338	0	11	128	139	41.12%
36	Humber - Gros Morne	381	0	37	94	131	34.38%
37	Humber - Gros Morne	65	0	9	24	33	50.77%
38	Humber - Gros Morne	202	1	4	51	56	27.72%
39	Humber - Gros Morne	54	0	4	17	21	38.89%

POLLING DIVISION
RECAPITULATION OF VOTES
FOR THE ELECTORAL DISTRICT OF
LABRADOR WEST

February 13, 2021 Provincial General Election



# **ELECTORAL DISTRICT OF LABRADOR WEST: SUMMARY OF POLLING DIVISIONS**

Total number of Polling Divisions in District: 24

Total Number of Registered Electors in District: 6,289						
Poll	Boundary Descriptions	Registered Electors				
1	WABUSH: Baltimore Avenue; Bowater Extension; Cabot Drive; Shea Street; and Winter Avenue.	243				
2	WABUSH: Gilbert Avenue; Grenfell Drive; and Snow's Drive.	262				
3	WABUSH: Banting Avenue; Bond Avenue; Bowater Drive; Carson Street; and Cormack Avenue.	204				
4	WABUSH: Ashuanipi River (Cabin Area off Route 500 between Wabush and Ashuanipi River); Cashin Avenue; Demille River (Cabin Area off Route 500 between Wabush and Demille River); Dunphy Avenue; Guy Street; Hogan Street; Jennings Avenue; Legge Avenue; Morris Avenue; Reid Street; Squires Avenue; Walsh Street; and Whiteway Drive.	266				
5	WABUSH: Anderson Street; Barron Lane; Dunfield Street; Flynn Lane; McGregor Lane; and Union Street.	210				
6	LABRADOR CITY: Airport Road; Albert Lake Road (Cabin area off Main Highway east of Labrador City); Amherst Avenue; Avalon Drive (Numbers 102 to 300); Hamilton Street (Even and odd numbers 900 to 1001, from the intersection of Hamilton Street and Hudson Drive to the intersection of Hamilton Street and Cashin Crescent); Hudson Drive; Humber Avenue; Humphrey Road; Lorraine Avenue; Luce Street; Raven Avenue (Even numbers 98 to 190); Smallwood Road; and Station Road.	294				
7	LABRADOR CITY: Baltimore Street; Banting Street; Beverly Crescent; Booth Avenue; Carol Drive (Odd and even numbers 303 to 325); Carson Avenue; Gilbert Avenue; Guy Street; Osbourne Street; and Scheffer Street.	273				
8	LABRADOR CITY: Avalon Drive (Numbers 400 to 450); Cabot Crescent; Cartier Avenue; Drake Avenue; Grenfell Crescent; Marconi Avenue; and Sutton Way.	268				
9	LABRADOR CITY: Bartlett Drive (Odd and even numbers 216 to 1161, from the intersections of Circular Road to Drake Avenue).	346				
10	LABRADOR CITY: Beaver Avenue; Dineen Crescent (Including Dineen Place Apartments); Elm Avenue; Embassy Avenue; Juniper Crescent; and Maple Crescent.	194				
11	LABRADOR CITY: Tamarack Drive (Odd and even numbers 301 to 723, from Drake Avenue to Willow Drive).	240				
12	LABRADOR CITY: Lakeside Drive.	222				
13	LABRADOR CITY: Bristol Crescent; Burry Avenue; Campbell Drive; Field Street; Howley Avenue; Matthew Avenue; and Roche Street.	290				
14	LABRADOR CITY: Caribou Crescent; Curtis Crescent; Elizabeth Avenue; Richards Crescent; and Viking Crescent.	256				

# **ELECTORAL DISTRICT OF LABRADOR WEST: SUMMARY OF POLLING DIVISIONS**

Total number of Polling Divisions in District: 24

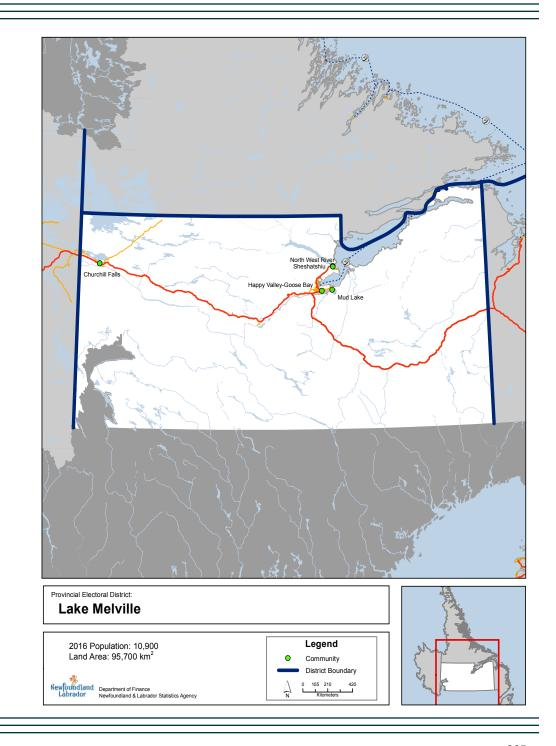
Total Number of Registered Electors in District: 6,289							
Poll	Oll Boundary Descriptions						
15	LABRADOR CITY: Carol Drive (Odd and even numbers 445 to 850); Cook Crescent; and Cormack Street.	233					
16	LABRADOR CITY: Churchill Street; Laurier Avenue; MacDonald Crescent; Murphy Crescent; Nascopie Avenue; and Robertson Avenue.	242					
17	LABRADOR CITY: Jackson Avenue; McParland Drive; Montagnais Avenue; Nichols - Adam Highway (Also known as Route 500, that portion which includes the Labrador West Health Centre, 1700 Nichols-Adam Highway); and Vanier Avenue.	213					
18	LABRADOR CITY: Baden Powell Road; Bond Street; Centennial Drive; D'Aigle Crescent; Massey Crescent; Prowse Avenue; and Retty Street.	250					
19	LABRADOR CITY: Beothuck Street; Cartwright Street; Durrell Street; Hamilton Street (Odd and even numbers 801 to 823, from the intersection of Hamilton Street and Cartwright Street to the intersection of Hamilton Street and Hudson Drive); and Stirling Crescent.	315					
20	LABRADOR CITY: Birch Street; Cashin Crescent; Cavendish Crescent; Cedar Avenue; Pine Avenue; and Poplar Avenue.	285					
21	LABRADOR CITY: Alderdice Avenue; Balsam Crescent; Oak Avenue; Spruce Street; and Willow Drive.	273					
22	LABRADOR CITY: Raven Avenue (Even numbers 76 to 90); Sparrow Street; Tamarack Drive (Even and odd numbers 724 to 1005).	270					
23	LABRADOR CITY: Bartlett Drive (Even and odd numbers 3000 to 4038, from the intersections of Circular Road to Duley Crescent); Circular Road (Including Lakeview Apartments); Harrie Lake Drive; Julien Street; Moss Crescent; Neal Drive; Quartzite Crescent; and Tanya Crescent.	336					
24	LABRADOR CITY: Ashuanipi Crescent; Canning Avenue; Duley Crescent; Duley Lake (Cabin Area); Flora Crescent; Malakoff Crescent; Mills Crescent; and Walsh River Road.	304					

ELECTORAL DISTRICT OF LABRADOR WEST: OFFICIAL RESULTS									
No.	Poll	Eligible Vot	Ballots Counted						
		Revised 2021 List	Number of Swear Ins at the Polls	BROWN, Jordan NDP	BUTTON, Wayne LIB	McGRATH, Nick PC	Rejected Ballots	Total Ballots	
1	Advance Poll	6,232	24	168	97	54	0	319	
2	Special Ballots	6,289	-	1,191	683	523	3	2,400	
				1,359	780	577	3	2,719	

#### **ELECTORAL DISTRICT OF LABRADOR WEST VOTER TURNOUT RESULTS** No. of Advance Special Ballot Special Ballot Turnout (%) **Polling Division** No. **Total Voted** Polls Electors Round One Round Two Labrador West 57.75% **Labrador West** 48.00% **Labrador West** 39.90% **Labrador West** 46.64% 42.67% **Labrador West Labrador West** 44.98% Labrador West 45.80% **Labrador West** 38.91% **Labrador West** 40.06% **Labrador West** 41.71% **Labrador West** 41.56% 49.56% **Labrador West** 44.67% Labrador West 42.31% **Labrador West** 45.92% **Labrador West Labrador West** 51.02% **Labrador West** 44.55% 47.08% **Labrador West** 50.32% Labrador West **Labrador West** 35.31% **Labrador West** 50.91% **Labrador West** 50.36% 41.10% **Labrador West Labrador West** 40.43%

# POLLING DIVISION RECAPITULATION OF VOTES FOR THE ELECTORAL DISTRICT OF LAKE MELVILLE

February 13, 2021 Provincial General Election



# **ELECTORAL DISTRICT OF LAKE MELVILLE: SUMMARY OF POLLING DIVISIONS**

Total number of Polling Divisions in District: 26

Total Number of Registered Electors in District: 6,353						
Poll	Boundary Descriptions	Registered Electors				
1	MUD LAKE: Mud Lake Area.	35				
2	HAPPY VALLEY-GOOSE BAY: Elizabeth Avenue; Mud Lake Road; Riverview Drive; Saunders Street; and Traverspine Street.	188				
3	HAPPY VALLEY-GOOSE BAY: Montagnais Road; and Paddon Road.	176				
4	HAPPY VALLEY-GOOSE BAY: Cartwright Crescent; Cartwright Road; and Corte Real Road.	197				
5	HAPPY VALLEY-GOOSE BAY: Baikie Place; Blake Drive; Garland Street; Hamel Street; Hefler Street; Johnny Hill Drive; Lyall Street; Mclean Crescent; and Mountainview Drive.	279				
6	HAPPY VALLEY-GOOSE BAY: Grand Street; Grenfell Street; Markland Road; Perrault Place; and Strathcona Drive.	289				
7	HAPPY VALLEY-GOOSE BAY: Cabot Crescent; Cook Street (Including Headland Apartments, 10 Cook Street); Courte Manche Street; and Kessessaskiou Street.	259				
8	HAPPY VALLEY-GOOSE BAY: Goose Avenue; Green Street; Palliser Crescent; and Terrington Lane.	303				
9	HAPPY VALLEY-GOOSE BAY: Hillcrest Road; Hunt Street; Pleasant Avenue; Royal Street; Tenth Street; and Windsor Drive.	271				
10	HAPPY VALLEY-GOOSE BAY: Clarence O'Dell Drive; Cooper Crescent; Hope Street; Morris Crescent; Oliver Drive; and Roberts Road.	181				
11	HAPPY VALLEY-GOOSE BAY: Burry Crescent; Chaulk Street; Davis Crescent; Deharving Drive; Gear Street; and Winters Crescent.	252				
12	HAPPY VALLEY-GOOSE BAY: Broomfield Street; Campbell Street; Ford Street; Groves Street; Michelin Street; and White Crescent.	256				
13	HAPPY VALLEY-GOOSE BAY: Brett Street; Justin Avenue; Learning Street; Lethbridge Street (Including Labrador Friendship Centre Assistive Living Program, 8 Lethbridge Street); and Mesher Street.	239				
14	HAPPY VALLEY-GOOSE BAY: Adams Loop; Mitchell Street; Pottle Street; and Tooktoshina Drive.	298				
15	HAPPY VALLEY-GOOSE BAY: Bird Street; Churchill Street; Ikey Street; Martin Crescent; and Randell Crescent.	169				
16	HAPPY VALLEY-GOOSE BAY: Birch Island Road; Commercial Street; Dalton Street; Hamilton River Road (Odd and even numbers 1 to 329, including Labrador Health Care Centre, 227 Hamilton River Road, and Happy Valley-Goose Bay Long Term Care Facility, 229 Hamilton River Road); Haven Street; Quarry Road; and Trans-Labrador Highway.	295				

### **ELECTORAL DISTRICT OF LAKE MELVILLE: SUMMARY OF POLLING DIVISIONS** Total number of Polling Divisions in District: 26 Total Number of Registered Electors in District: 6,353 **Boundary Descriptions** Registered Electors HAPPY VALLEY-GOOSE BAY: Abbott Drive; Aylmer Street; Baden Crescent; Bennett Drive; Chatham Street; Clinton Street; Diefenbaker Street; Hamilton River Road (Odd and even numbers 331 to 368); King Crescent; Laurier Drive; Loring Drive (also known as Laurier Loop); MacKenzie Drive; Marville 17 285 Drive; Meighan Street; Metz Lane; Nomad Street; North Star Drive; Pearson Drive; Portage La Prairie Drive; Rivers Road; Senneterre Street; Shaw Place; Spitfire Place; Tracker Street; Trudeau Street; Tupper Drive; and Westover Street. HAPPY VALLEY-GOOSE BAY: MacDonald Drive; Mealy Mountain Road; and St. Laurent Drive. 227 HAPPY VALLEY-GOOSE BAY: Barrett Street; Edmund Crescent; Hale Street; Thompson Drive; and Valleyview Drive. 263 HAPPY VALLEY-GOOSE BAY: Aspen Drive; Bert's Loop; Hamilton River Road (Even and odd numbers 416 to 465); Juniper Street; Lake Crescent; Park 240 20 Drive; and River Crescent. HAPPY VALLEY-GOOSE BAY: Bay Crescent; Brook Crescent; Grand Lake Road; Halifax Street; Ottawa Avenue; Route 520 (Also known as North West 219 21 River Road, including Goose River Lodge); Spruce Avenue; Stratford Avenue; Terrington Basin; and Woodland Crescent. NORTH WEST RIVER: Bayview Drive; Goudie Hill; Grand Lake Road; Lakeview Drive; Melville Avenue; Montague Road (Odd and even numbers 31 to 22 196 42); Portage Road (Odd and even numbers 1 to 75); and Sunday Hill Road. NORTH WEST RIVER: Airstrip Road; Beach Road; Birch Drive; Blake Lane; Broomfield Lane; Butter and Snow; Curtis Drive; Groves Crescent; Michelin Road; Montague Road (Odd and even numbers 1 to 30); Paddon Road; Portage Road (Even and odd numbers 76 to 129); River Road; and Spruce 201 Lane. SHESHATSHIU: Antane Street; Coronation Street; Edwards Drive (Odd and even numbers 163 to 278, from the intersections of Shimum Street to Antane Street); Kashkam Street; Mani Ashini Street; Mckenzie Drive (Odd and even numbers 1 to 40, from the intersections of Northwest River Road to 324 Asntane Street); Pasteen Street; Peenamin Drive; Pokue Street; Shimun Street; and Shuashim Street. SHESHATSHIU: Edwards Drive (Odd and even numbers 5 to 161, from the intersections of Antane Street to McKenzie Street); Kasseuai Street; Matshateu Street; McKenzie Drive (Odd and even numbers 41 to 460, from the intersections of Antane Street to Ussimitshup Street); Messeku Street; Mis-387 tashini Street; Spastien Street; Tsheniss Drive; Ussimitshup Street; Utshiumau Street and Uabush Drive. CHURCHILL FALLS: The Town of Churchill Falls including A.P. Low Street; Beaver Street; Birch Street; Bowman Crescent; Cantle Avenue; Eagle Street; Frissell Street; Gull Street; Jackson Avenue; John Cabot Street; John McLean Street; Lethbridge Avenue; Lobstick Street; Michikamau Street; Nascopie 324 Street; Osprey Street; Ossokmanuan Street; Porcupine Street; Ptarmigan Street; Raven Street; Ressigieu Drive; Spruce Street; and Tamarack Street.

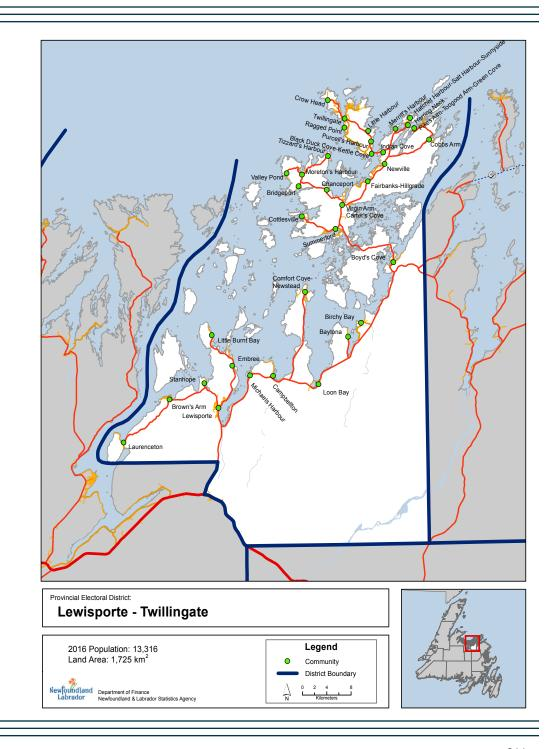
ELECTORAL DISTRICT OF LAKE MELVILLE: OFFICIAL RESULTS										
No.	Poll	Eligibl	le Voters	Ballots Counted						
		Revised 2021 List	Number of Swear Ins at the Polls	ABBASS, Andrew T. N-A	BAIKIE, Michelle LIB	NORMAN, Amy NDP	TOBIN, Shannon John PC	Trimper, Perry N-A	Rejected Ballots	Total Ballots
1	Advance Poll	6,292	66	3	72	66	197	206	4	548
2	Special Ballots	6,353	-	14	234	213	350	937	16	1,764
				17	306	279	547	1,143	20	2,312

# **ELECTORAL DISTRICT OF LAKE MELVILLE VOTER TURNOUT RESULTS**

No.	Polling Division	No. of Electors	Advance Polls	Special Ballot Round One	Special Ballot Round Two	Total Voted	Turnout (%)
01	Lake Melville	40	1	1	22	24	60.00%
02	Lake Melville	190	18	8	46	72	37.89%
03	Lake Melville	173	20	12	25	57	32.95%
04	Lake Melville	199	15	18	51	84	42.21%
05	Lake Melville	301	25	27	104	156	51.83%
06	Lake Melville	292	17	17	52	86	29.45%
07	Lake Melville	260	16	19	55	90	34.62%
08	Lake Melville	309	22	21	92	135	43.69%
09	Lake Melville	276	18	9	56	83	30.07%
10	Lake Melville	182	5	12	29	46	25.27%
11	Lake Melville	261	12	14	48	74	28.35%
12	Lake Melville	264	21	17	60	98	37.12%
13	Lake Melville	240	15	20	36	71	29.58%
14	Lake Melville	314	31	17	88	136	43.31%
15	Lake Melville	170	18	13	54	85	50.00%
16	Lake Melville	307	16	32	66	114	37.13%
17	Lake Melville	316	12	24	89	125	39.56%
18	Lake Melville	239	19	30	70	119	49.79%
19	Lake Melville	271	23	37	90	150	55.35%
20	Lake Melville	260	17	17	80	114	43.85%
21	Lake Melville	222	23	15	61	99	44.59%
22	Lake Melville	202	19	7	44	70	34.65%
23	Lake Melville	202	27	6	58	91	45.05%
24	Lake Melville	337	37	3	37	77	22.85%
25	Lake Melville	406	80	5	52	137	33.74%
26	Lake Melville	331	21	9	109	139	41.99%

POLLING DIVISION
RECAPITULATION OF VOTES
FOR THE ELECTORAL DISTRICT OF
LEWISPORTE - TWILLINGATE

February 13, 2021 Provincial General Election



## **ELECTORAL DISTRICT OF LEWISPORTE - TWILLINGATE: SUMMARY OF POLLING DIVISIONS** Total number of Polling Divisions in District: 45 Total Number of Registered Electors in District: 10,166 **Boundary Descriptions** Registered Electors CROW HEAD and TWILLINGATE: The Town of Crow Head including Bea's Place; Clearview Drive; Doves Crescent; Fairview Drive; Hillview Drive; Lower Head Road (also known as Broadview Street); Lower View Street (also known as Mutford's Cove Road); Main Street; Meadow Drive; Mutford's Drive; 1 195 Oceanview Place; Ralph's Avenue; Seaside Place; Susie's Place; Upperview Drive; and Water Street. Twillingate: Drong Hill; Park Road; Pride's Drong; Sharpes Avenue; Sharpes Lane; and Wild Cove Road. TWILLINGATE: Bridger's Lane; Cat Cove Road; Hodge's Hill; Main Street (even numbers 94 to 288 and odd numbers 119 to 417 including Paradise 236 Apartments, 170 Main Street, and Sunset Manor, 162 Main Street); Paradise Lane; Path End; Scott's Lane; Simm's Lane; and Sunset Crescent. TWILLINGATE: Back Harbour Road; Barrack's Hill; Blackler's Lane; Dock Road; Hugh Lane (Odd and even numbers 1 to 36, from the intersection of Main Street to the cemetery); Hynes Lane; Newman's Hill; Old House Cove Road; Peyton's Road; Pippy's Lane; Robin's Cove Road; Smith's Lookout; 211 St. Peter's Church Road; Stuckless Lane; Tickle Point Road; Watkins Lane; Well's Lane; White's Hill; Whitehorne's Hill; and Young's Point. TWILLINGATE: Main Street (odd numbers 1 to 115 and even numbers 1 to 92 including Marshall Hall Apartments, 17 Main Street); Rink Road; Toul-4 264 inguet Street; Wood's Street; and Young's Lane. TWILLINGATE: Blandford's Lane; Butt's Lane; Carter's Head; Church Lane; Cooper's Lane; Froude's Hill; Froude's Lane; Grimes Street; Hayward's Lane; Hospital Lane (including Notre Dame Bay Memorial Centre, 6 Hospital Lane); Knott's Lane; Ochre Pit Road; Randell's Lane; Shore Road; Skinner's 223 Lane; Stockley's Hill; and Upper Jenkins Cove Road. TWILLINGATE: Churchill's Pond Lane; Gillesport Road; Ings Lane; Legge's Hill North; Legge's Hill South; Long Lane; Long Road; Oxford's Lane; and 210 Parson's Lane. TWILLINGATE: Blake's Hill; Blow-Me-Down Lane; Browney's Cove Road; Durrell Street; Earle's Lane; Farmer's Arm Road; Howlett's Road; Meadow 258 Lane; Minty's Farm Road; Museum Road; Primmer's Lane; Slade's Lane; Smith's Lane; Snow Point Road; and Vineham's Lane. TWILLINGATE: Bayview Street; and Point Road. 208 TWILLINGATE, KETTLE COVE, BLACK DUCK COVE (Twillingate Island), RAGGED POINT, LITTLE HARBOUR (Twillingate Island), and PURCELL'S HARBOUR: Twillingate (Bayview) includes Baggs Lane; Garden Lane; Gillard's Lane; Greenham's Point; Hull's Lane; and Main Street. The community of Kettle Cove. The community of Little Harbour. The community of Ragged Point including Hugh Lane (Odd and even numbers 37 to 128, formerly known as 237 White's Lane; Rideout's Lane and Main Road); and Ragged Point Road. The community of Black Duck Cove including Road to the Isles. The community of Purcell's Harbour including Anstey's Lane; Eveleigh's Lane; Main Street; Road to the Isles; and South Side Road. HERRING NECK, SALT HARBOUR ISLAND, and MERRITT'S HARBOUR: The community of Herring Neck including Hatchet Harbour Road; Main Road; and Plant Hill. The community of Salt Harbour Island including Church Road; King's Lane; Longliner Hill; Salt Harbour Road; Shop Road; and Tickleview 152 Road. The community of Merritt's Harbour including Main Road.

### **ELECTORAL DISTRICT OF LEWISPORTE - TWILLINGATE: SUMMARY OF POLLING DIVISIONS** Total number of Polling Divisions in District: 45 Total Number of Registered Electors in District: 10,166 **Boundary Descriptions** Registered Electors COBBS ARM, ROGERS COVE, PIKE'S ARM, TOO GOOD ARM, and GREEN COVE: The community of Cobb's Arm including Cobb's Arm Road; and Cutler Road. The community of Roger's Cove including Rogers Cove Road; and Roger's Cove North Road. The community of Pikes Arm including Local Road; 11 221 and Pikes Arm Road (also known as Main Road). The community of Too Good Arm including Russell's Road; Salvation Army Road; Sheppard's Road; Stuckey's Road; and Too Good Arm Road. The community of Green Cove including Green Cove Road. INDIAN COVE, NEWVILLE and HILLGRADE: The community of Indian Cove including Main Road; and Rideout's Road. The community of Newville including Keefe's Road; Main Road; Mehaney's Road; and Road to the Isles. The community of Hillgrade including Church Road; Cooze's Road; Country 175 Road; Hillgrade Road; Road to the Isles; Sansome's Place; Willie's Road; and Wharf Road. FAIRBANKS: The community of Fairbanks including Gedge's Point; Gillard's Road; Hillier's Point; Jenkins Lane; Main Street; Road to the Isles; Rogers 134 Road; Salvation Army Cemetery Road; Samson's Road; and Sunset Road. VIRGIN ARM: Burry's Road; Moreton's Harbour Road; Nelson Burt's Road; Old Road #1; Parkview Road; Rick Burt's Road; Route 340 (also known as 183 14 Road to the Isles); Virgin Arm South Road; and Wilson's Harvey's Road. VIRGIN ARM, CARTERS COVE, and CHANCEPORT: The community of Virgin Arm including Church Road; Clayton Burt's Road; Main Street; Stan Burt's Road; Virgin Arm Point Road; Wharf Road; and Wheelers Road. The community of Carters Cove including Borden's Road; Esau Ing's Road; Farr's Road; 258 Main Street; and Point Road. The Community of Chanceport including Wharf Road. BRIDGEPORT, MORETON'S HARBOUR, and VALLEY POND: The community of Bridgeport including Boyd's Road; Bridgeport Road; Little Bridgeport Road; Plant Road; School Road; The Route; and Tizzard Harbour Road. The community of Valley Pond including Fawcett's Cove Road; Fudge's Road; 260 16 Hayward's Cove Road; and Main Street. The community of Moreton's Harbour including Muddy Harbour East Road; Small's Branch Road; and Taylor's Room Road. TIZZARD'S HARBOUR: The Community of Tizzard's Harbour including Church Road; French's Point Road; Main Street; Newman's Point; School Road; 48 17 Slipway Road; Tizzard Harbour Road and Wharf Road. SUMMERFORD: Anstey's Road; Border Lane; Church Road; Hawkin's Road; Island Drive; Main Street (even numbers 2 to 26 and odd numbers 1 to 313 41); Overback Road; Road to the Isles (including Beachside Apartments, 15 Road to the Isles); and Wiseman's Cove Road. SUMMERFORD: Barrack's Road; Daniel's Road; Freshwater Road; Harbour View Road; Main Street (even numbers 34 to 198, odd numbers 67 to 195. 349 including Evergreen Manor, 195 Main Street); Ocean Lane; Troake's Road; Village Cove Road East; Village Cove Road West; and Wharf Loop Road. COTTLESVILLE: The Town of Cottlesville including Anchor Point; Anstey's Lane; Blackhead Road; Canning's Lane; Circular Drive; Cottlesville Access Road; Flight's Lane; Govt. Wharf Road; Hillview Drive; Little Harbour Road; Luke's Arm Road; Main Street; Millview Drive; Oceanview Drive; Philride's 201 Drive; Seaview Lane; and Townsview Drive (including Oceanview Manor, 6 Townsview Drive). BOYD'S COVE, BOYD'S HARBOUR and PICKETT'S BROOK: The Community of Boyd's Harbour including Boyd's Harbour North Road; and Boyd's Harbour South Road. The community of Boyd's Cove including Boyd's Cove Dump Road; Boyd's Cove North Road; Boyd's Cove South Road; Church Road; 171

Coastal Wharf Road; Main Road; and The Road To The Isles. The community of Pickett's Brook.

#### **ELECTORAL DISTRICT OF LEWISPORTE - TWILLINGATE: SUMMARY OF POLLING DIVISIONS** Total number of Polling Divisions in District: 45 Total Number of Registered Electors in District: 10,166 **Boundary Descriptions** Registered Electors BIRCHY BAY: Aspen Cove Road; Beechside Road; Main Street (even numbers 308 to 474, odd numbers 335 to 485); Maple Street; Pine Crescent; and 231 22 Road to the Isles. BIRCHY BAY: Juniper Road; Main Street (odd numbers 1 to 323, even numbers 2 to 306); Spruce Lane; and Willow Street. 227 BAYTONA: The Town of Baytona including Main Street. 215 24 LOON BAY: The Town of Loon Bay including Bayview Drive; Beach Road; Cottage Lane; Dan's Road; Mill's Road; Millers Crescent; and Road to the Isles. 153 CAMPBELLTON: Bayview Road; Bob Clark Drive (odd and even numbers 1 to 57); Decker Drive; Harbourview Hill (odd numbers); Indian Arm Road; 26 199 Kingman Drive; River View Road; Road to Comfort Cove (Highway 343); Road to the Isles; and Seaview Lane. MICHAEL'S HARBOUR & CAMPBELLTON: The community of Michael's Harbour. The community of Campbellton including Birchy Point Road; Bob Clark 238 Drive (even and odd numbers 58 to 214); and Harbourview Hill (even numbers). COMFORT COVE-NEWSTEAD: The community of Comfort Cove-Newstead including Adams Avenue; Bight Road; Brentons Road; Brett's Lane; Canning's Point Lane; Church Street; Comfort Cove Road (also Known as Highway 343); Cove Road; Dump Road; East End Drive; Ed's Lane; Government 316 Wharf Road; Harbour View Drive; Main Street(odd and even numbers 1 to 96); Memorial Avenue; Memorial Drive; Mills Avenue; Park Road; Pine Hill; Poplar Avenue; Pumphouse Road; Turtle Creek; Well's Lane; Wharf Road (Council); and White's Road. LEWISPORTE: Blue Water Drive; Burry Place; Carson Place; Forward Street; Indian Arm Pond Road (West, Central and East, Cabin area); Main Street (odd and even numbers 301 to 431A); Monroe Pond (Cabin Area); Noseworthy Street; Notre Dame Junction; Pelley Street; Poplar Street; Porte Street; Rainbow Drive; Road to the Isles (Also known as Route 340, The portion from the Expoits district boundary to the Trans-Canada Highway); Route 340; 310 S.S. Springdale Street; Station Road; Trans-Canada Highway (The portion of the Trans-Canada Highway from the intersections of Route 340 to the district boundary of Lewisporte - Twillingate); Village Place and Whitemarsh Drive. LEWISPORTE: Fairview Street; Layte's Avenue; Lockmoor Street; Main Street (odd and even numbers 213 to 269); Park Street; Pleasant Street (includ-328 ing Pleasantview Manor, 14 Pleasant Street); Rowe Street; Wildwood Street; Willis Avenue; Willis Place; and Woolfrey Street. LEWISPORTE: Coronation Street; George Street; Main Street (even and odd numbers 270 to 300); Mill Street; Pioneer Drive; Pond Road; Robert 31 255 Street; and Sunset Drive. 287 LEWISPORTE: Bayview Heights; First Avenue; Harbourview Terrace; Hillgrade Street; and Second Avenue. LEWISPORTE: Albert Street; Bayside Place; Dildo Street; Elizabeth Street; Jo-Am Street; Lincoln Road; Main Street (odd and even numbers 1 to 75); 299 33 Old Briton Crescent: Russann Street: Seamore Street: and Tizzard Street. LEWISPORTE: Beaumont Street; Exploits Street; Harvey Street; Main Street (even and odd numbers 76 to 212); Perry Street; Quinton Street; Veteran's 220

34

Drive (previously know as Cabot Street); and Young Street.

## **ELECTORAL DISTRICT OF LEWISPORTE - TWILLINGATE: SUMMARY OF POLLING DIVISIONS**

Total Number of Registered Electors in District: 10,166								
Poll	Boundary Descriptions	Registered Electors						
35	LEWISPORTE: Alder Road; Cedar Drive; Church Street; Council Road; Evergreen Place; Juniper Drive; King Street; Oak Street; Pine Avenue (odd and even numbers 69 to 80); Range Road; Ridgewood Drive; Smallwood Drive; Spruce Avenue (odd and even numbers 1 to 39); and White Pine Drive.	343						
36	LEWISPORTE: Aspen Place; Birch Street; Pine Avenue (odd and even numbers 1 to 68); and Reid Street.	232						
37	LEWISPORTE: Academy Street; Bowater Avenue; Miller Road; Moyles Lane; Premier Drive; Station Road; and Viewmore Terrace.	248						
38	LEWISPORTE: Centennial Drive (including Lewisporte Health Care Centre, North Haven Manor, 21 Centennial Drive); Hillside Place; Maple Crescent; Maple Place; Spruce Avenue (even and odd numbers 40 to 56); and Willow Place.	138						
39	STANHOPE: The community of Stanhope including Clarke's Lane; Main Street; Milord's Arm Road; Oceanview Road; and Stanhope Road.	236						
40	BROWN'S ARM: The community of Brown's Arm including Clyde's Lane; Main Street (even and odd numbers 48 to 137); and Trail Avenue.	179						
41	BROWN'S ARM & PORTERVILLE: The community of Porterville including Cemetery Road; Main Road and Wharf Road. The community of Brown's Arm including Brown's Arm Road; and Main Street (odd and even numbers 1 to 47 including White's Family Care Residence, 15 Main Street).	157						
42	LAURENCETON: The community of Laurenceton including Burnt Arm Road; Hill Side Drive; and Main Street (also known as Highway 341).	132						
43	EMBREE: Alex Lane; Allen's Avenue; Bayview Road; Harbourview Road; Main Street (also known as Highway 342, even numbers 22 to 206, odd numbers 19 to 205, including Twilight Manor, 19 Main Street); Nippard's Lane; and Pond Road.	253						
44	EMBREE: Church Road; Guy's Lane; Main Street (also known as Highway 342, even numbers 208 to 274 and odd numbers 207 to 275); Marks Road; Mason Street; Mill Road; and Water Street.	245						
45	LITTLE BURNT BAY: The Town of Little Burnt Bay including Aspen Street; Bay Street; Circular Road; Harbourview Terrace; Hillview Drive; Main Street (even numbers 1 to 248 and odd numbers 1 to 239); Maple Street; Mill Road; Ocean Drive; Route 342; Spruce Street; and Water Street.	198						

ELECTORAL DISTRICT OF LEWISPORTE - TWILLINGATE: OFFICIAL RESULTS										
No.	Poll	Eligible Vot	gible Voters Ballots Counted							
		Revised 2021 List	Number of Swear Ins at the Polls	BENNETT, Derek J. LIB	SIMMS, Rhonda Lee PC	Rejected Ballots	Total Ballots			
1	Advance Poll	10,125	29	286	143	1	430			
2	Special Ballots	10,166	-	2,307	1,417	20	3,744			
				2,593	1,560	21	4,174			

## **ELECTORAL DISTRICT OF LEWISPORTE - TWILINGATE VOTER TURNOUT RESULTS**

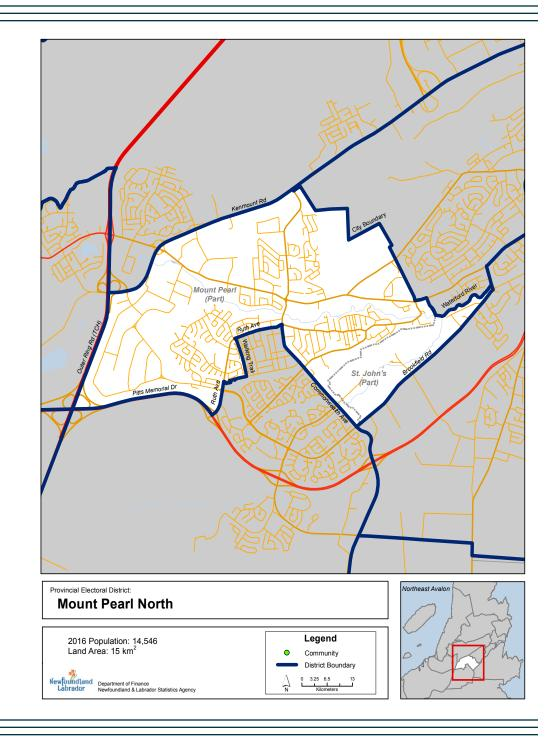
No.	Polling Division	No. of Electors	Advance Polls	Special Ballot Round One	Special Ballot Round Two	Total Voted	Turnout (%)
01	Lewisporte - Twillingate	196	4	5	77	86	43.88%
02	Lewisporte - Twillingate	238	2	35	69	106	44.54%
03	Lewisporte - Twillingate	222	0	25	64	89	40.09%
04	Lewisporte - Twillingate	274	4	29	88	121	44.16%
05	Lewisporte - Twillingate	228	5	16	67	88	38.60%
06	Lewisporte - Twillingate	215	3	4	55	62	28.84%
07	Lewisporte - Twillingate	263	1	12	97	110	41.83%
08	Lewisporte - Twillingate	207	0	2	55	57	27.54%
09	Lewisporte - Twillingate	233	5	20	58	83	35.62%
10	Lewisporte - Twillingate	164	8	1	71	80	48.78%
11	Lewisporte - Twillingate	226	7	5	43	55	24.34%
12	Lewisporte - Twillingate	174	5	1	34	40	22.99%
13	Lewisporte - Twillingate	139	13	3	36	52	37.41%
14	Lewisporte - Twillingate	185	1	0	48	49	26.49%
15	Lewisporte - Twillingate	265	7	6	64	77	29.06%
16	Lewisporte - Twillingate	282	10	4	107	121	42.91%
17	Lewisporte - Twillingate	51	0	1	34	35	68.63%
18	Lewisporte - Twillingate	315	10	10	92	112	35.56%
19	Lewisporte - Twillingate	361	7	7	98	112	31.02%
20	Lewisporte - Twillingate	202	0	9	86	95	47.03%
21	Lewisporte - Twillingate	175	4	4	62	70	40.00%
22	Lewisporte - Twillingate	231	3	7	81	91	39.39%
23	Lewisporte - Twillingate	232	3	6	70	79	34.05%
24	Lewisporte - Twillingate	220	3	4	97	104	47.27%
25	Lewisporte - Twillingate	155	2	9	44	55	35.48%
26	Lewisporte - Twillingate	215	1	9	85	95	44.19%

## **ELECTORAL DISTRICT OF LEWISPORTE - TWILINGATE VOTER TURNOUT RESULTS**

No.	Polling Division	No. of Electors	Advance Polls	Special Ballot Round One	Special Ballot Round Two	Total Voted	Turnout (%)
27	Lewisporte - Twillingate	237	4	9	61	74	31.22%
28	Lewisporte - Twillingate	319	0	10	93	103	32.29%
29	Lewisporte - Twillingate	323	30	39	121	190	58.82%
30	Lewisporte - Twillingate	329	22	94	74	190	57.75%
31	Lewisporte - Twillingate	254	25	36	81	142	55.91%
32	Lewisporte - Twillingate	281	45	47	67	159	56.58%
33	Lewisporte - Twillingate	307	30	81	73	184	59.93%
34	Lewisporte - Twillingate	222	24	29	60	113	50.90%
35	Lewisporte - Twillingate	364	43	75	106	224	61.54%
36	Lewisporte - Twillingate	239	19	31	64	114	47.70%
37	Lewisporte - Twillingate	256	29	25	83	137	53.52%
38	Lewisporte - Twillingate	147	15	20	35	70	47.62%
39	Lewisporte - Twillingate	235	3	10	66	79	33.62%
40	Lewisporte - Twillingate	189	5	19	67	91	48.15%
41	Lewisporte - Twillingate	159	3	32	47	82	51.57%
42	Lewisporte - Twillingate	137	3	3	57	63	45.99%
43	Lewisporte - Twillingate	270	10	10	92	112	41.48%
44	Lewisporte - Twillingate	251	5	11	87	103	41.04%
45	Lewisporte - Twillingate	209	7	2	84	93	44.50%

POLLING DIVISION
RECAPITULATION OF VOTES
FOR THE ELECTORAL DISTRICT OF
MOUNT PEARL NORTH

February 13, 2021 Provincial General Election



# **ELECTORAL DISTRICT OF MOUNT PEARL NORTH: SUMMARY OF POLLING DIVISIONS**

Total Number of Registered Electors in District: 10,531							
Poll	Boundary Descriptions	Registered Electors					
1	ST. JOHN'S: Bastow Court; Brookfield Road (even numbers 78 To 310, north side of Brookfield Road from the intersection of Waterford Bridge Road to the intersection of Commonwealth Avenue); Conpro Street; Edison Place; Mifflin Court and Pearl Place.	273					
2	ST. JOHN'S: Aldergrove Place; Ballylee Crescent; Castle Bridge Drive; Dunkerry Crescent; Glen Abbey Street; Lismore Place; and Rose Abbey Street;.	423					
3	MOUNT PEARL: Bannister Street; Burrage Avenue; Centennial Street (including One Centennial Condominiums, 1 Centennial Street); Churchill Avenue and Commonwealth Avenue (Odd numbers 11 to 83, the east side of Commonwealth Avenue from the intersection of Commonwealth Avenue and Park Avenue to the intersection of Commonwealth Avenue and Smallwood Drive).	296					
4	MOUNT PEARL and ST. JOHN'S: Mount Pearl: Commonwealth Avenue (odd numbers 85 to 221, the east side of Commonwealth Avenue from the intersections Smallwood Drive to Brookfield Road); and Smallwood Drive (odd numbers 1 to 147, from the intersections of Park Avenue to Commonwealth Avenue). St. John's: Emberley Place; Francis Street; Tralee Street; and Tullamore Street.	348					
5	MOUNT PEARL: Firgreen Avenue; Jersey Avenue; Penmore Drive; Pittman Place; and Smallwood Drive (even numbers 62 to 124, from the Church of the Ascension to the intersection of Commonwealth Avenue).	304					
6	MOUNT PEARL: Billard Avenue; Birch Avenue; Delaney Avenue; Marclay Avenue; Orchard Avenue; Park Avenue (Even numbers 128 to 250, from the intersection of Delaney Avenue to Commonwealth Avenue); Riverview Avenue; and Winston Avenue.	260					
7	MOUNT PEARL: Blossom Avenue; Davis Place; Groves Place; Jubilee Place; O'Keefe Avenue; Pleasant Avenue; Smallwood Drive (even numbers 2 to 60 from the intersection of Park Avenue to the Church of the Ascension); and Stapleton Road.	274					
8	MOUNT PEARL: Forest Avenue; Maple Street; Municipal Avenue; Parsons Avenue; Pinebud Crescent; and Sycamore Place.	237					
9	MOUNT PEARL: Park Avenue (even numbers 2 to 126 and odd numbers 7 to 249 including Parkdale Manor, 65 Park Avenue and Pearl House Manor, 163 Park Avenue).	311					
10	MOUNT PEARL: Avery Place; Careen Lane; Cochius Lane; Commander Place; Croucher Crescent; Rosedale Place; Spruce Avenue; Valleyview Avenue; and Worrall Crescent.	272					
11	MOUNT PEARL: Blackmarsh Road (odd numbers 753 to 835, even numbers 828 to 940); Gadwall Place; Goldeneye Place; Harlequin Crescent; Pembury Close; and Stonegate Crescent.	368					
12	MOUNT PEARL: Clover Brae Crescent; Dunn's Lane; Dunn's Road; Forsey Place; Greenwood Crescent; and Topsail Road (odd numbers 701 to 1231, from St. John's municipal boundary line to Corisande Drive, even numbers 858 to 1236 from the intersection of Topsail Road and Goldeneye Place to the intersection of Topsail Road and Corey King Drive including Cradea Manor, 1234 Topsail Road).	273					
13	MOUNT PEARL: Farrell Drive.	267					

# **ELECTORAL DISTRICT OF MOUNT PEARL NORTH: SUMMARY OF POLLING DIVISIONS**

	Total Number of Registered Electors in District: 10,531	
Poll	Boundary Descriptions	Registered Electors
14	MOUNT PEARL: Blamey Place; Galway Crescent; Holden Street; Lady Anne Place; Nash Crescent; and Tavenor Place.	290
15	MOUNT PEARL: Ambassador Place; Evans Place; Ingerman Street; Luther Place; Seabright Place; and Wyatt Boulevard.	261
16	MOUNT PEARL: Aspenwood Place; Dunrobin Street; Elmcliffe Street; Hillhurst Street; Montclair Street; and Stonefield Place.	294
17	MOUNT PEARL: Kenmount Road (that portion of Kenmount Road from the intersection of Mount Carson Avenue to the intersection of Topsail Road); and Masonic Drive (including Masonic Park complex).	294
18	MOUNT PEARL: Brodie Street; Castlehaven Place; Dunluce Crescent; Finlaystone Drive; Kelburn Place; Macroom Place; Mount Carson Avenue (including Hillcrest Estates, 16 Mount Carson Avenue); and Mount Carson Place.	423
19	MOUNT PEARL: Baffin Drive; Champlain Crescent; Eriksson Crescent; Hubbard Place; Larsen Street; LaSalle Drive; Maisonneuve Drive; and Simcoe Drive.	427
20	MOUNT PEARL: Beclin Road; Corey King Drive; Corte Real Place; Frobisher Avenue; Frontenac Avenue; Hemmer Jane Drive; Moffatt Road; Selkirk Drive; and Thomas Byrne Place.	360
21	MOUNT PEARL: Badger Place; Brant Drive; Castors Drive; Chambers Cove Avenue; Exploits Place; Iron Springs Road; Lawn Point Avenue; Pollux Drive; Trout Place; Truxton Place; and Wilkes Avenue.	300
22	MOUNT PEARL: Blade Crescent; Grandy Crescent; Humber Drive; Marlin Drive; and Pinware Crescent.	281
23	MOUNT PEARL: Commonwealth Avenue (odd and even numbers 1 to 9, from the intersection of Topsail Road to the intersection of Ruth Avenue); First Street (odd and even numbers 1 to 6, from the intersection of Glendale Avenue to the intersection of Ruth Avenue); Glendale Avenue; Glendale Court; Roosevelt Avenue (odd numbers 1 to 17, even numbers 2 to 24, from the Newfoundland Trailway to the intersection of Ruth Avenue) and Ruth Avenue (even numbers 2 to 28, North side of Ruth Avenue from the intersection of Commonwealth Avenue to the intersection of Roosevelt Avenue).	239
24	MOUNT PEARL: Bradley Place; Donovan Street; Keough Crescent; Montgomery Street; Ruth Avenue (even numbers 30 to 44, North side of Ruth Avenue from the intersection of Roosevelt Avenue to the intersection of Michener Avenue); and Sears Street.	232
25	MOUNT PEARL: MacCarthy Crescent; and Tweedsmuir Place.	218
26	MOUNT PEARL: Clinton Place; Harnum Crescent; Leger Crescent and Massey Crescent.	290
27	MOUNT PEARL: Bonfoy Place; Grey Place; Medley Place, Muskerry Place; Toope Place; and Webb Place.	279
28	MOUNT PEARL: Darby Place and Michener Avenue (even numbers 2 to 104, odd numbers 1 to 63).	214
29	MOUNT PEARL: Edwards Place; Moores Drive; and Schreyer Crescent.	309

### **ELECTORAL DISTRICT OF MOUNT PEARL NORTH: SUMMARY OF POLLING DIVISIONS** Total number of Polling Divisions in District: 37 Total Number of Registered Electors in District: 10,531 **Boundary Descriptions** Registered Electors MOUNT PEARL: Crewe Place; Gillespie Place; Glendenning Place; Lindbergh Crescent (even numbers 62 and greater); Nelson Place; Ruth Avenue (The 30 229 southern portion of Ruth Avenue from the Ruth Avenue walking trail to the entrance of O'Donel High School) and Scammell Crescent. MOUNT PEARL: Lindbergh Crescent (odd numbers 1 to 45, even numbers 2 to 60); Marconi Place and Wellington Crescent. 235 31 MOUNT PEARL: Benson Place; Jacobs Place; McGrath Crescent; and Trudeau Place. 231 32 MOUNT PEARL: Michener Avenue (odd numbers 65 to 137, even numbers 106 to 160); Paddon Place; and Peckford Place. 247 33 MOUNT PEARL: Lidstone Crescent; Samson Street; and Senate Crescent. 266 35 MOUNT PEARL: Dollard Place; Rideau Place; Sauve Street; and Talon Place. 235 219 36 MOUNT PEARL: O'Flaherty Crescent; and Osmond Place. MOUNT PEARL: Babb Crescent; Bruce Street; Clyde Avenue; Corisande Drive; Cunard Place; Dundee Avenue; Erna Place; Glencoe Drive; Home Street; Kyle Avenue; Lintrose Place; Nelder Drive; Old Placentia Road (to Ruth Avenue - Donovans Industrial Park); Panther Place; Sagona Avenue; Southern 252 Cross Road; Tricco's Road; and Wells Crescent.

ELECTORAL DISTRICT OF MOUNT PEARL NORTH: OFFICIAL RESULTS										
No.	Poll	Eligible V	oters	Ballots Counted						
		Revised 2021 List	Number of Swear Ins at the Polls	LESTER, Jim PC	McCREATH, Jennifer J.G NDP	NEVILLE, William NL ALL	STOYLES, Lucy S. LIB	Rejected Ballots	Total Ballots	
1	Advance Poll	10,425	0	450	56	23	590	5	1,124	
2	Special Ballots	10,531	-	1,869	281	93	1,838	23	4,104	
				2,319	337	116	2,428	28	5,228	

## **ELECTORAL DISTRICT OF MOUNT PEARL NORTH VOTER TURNOUT RESULTS**

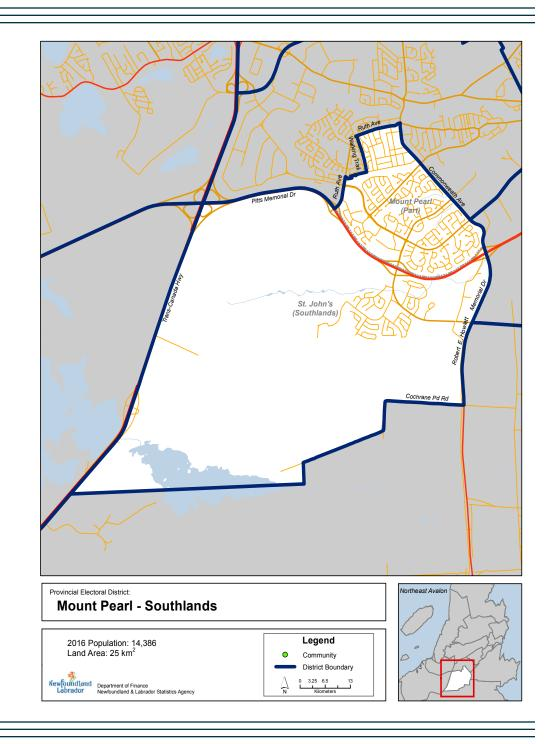
No.	Polling Division	No. of Electors	Advance Polls	Special Ballot Round One	Special Ballot Round Two	Total Voted	Turnout (%)
01	Mount Pearl North	284	23	31	75	129	45.42%
02	Mount Pearl North	455	59	85	155	299	65.71%
03	Mount Pearl North	299	38	39	54	131	43.81%
04	Mount Pearl North	365	42	52	118	212	58.08%
05	Mount Pearl North	310	39	44	84	167	53.87%
06	Mount Pearl North	265	28	18	57	103	38.87%
07	Mount Pearl North	283	20	38	69	127	44.88%
08	Mount Pearl North	239	22	27	74	123	51.46%
09	Mount Pearl North	306	34	38	58	130	42.48%
10	Mount Pearl North	286	49	30	68	147	51.40%
11	Mount Pearl North	377	58	76	125	259	68.70%
12	Mount Pearl North	279	8	39	57	104	37.28%
13	Mount Pearl North	261	11	22	68	101	38.70%
14	Mount Pearl North	294	16	26	78	120	40.82%
15	Mount Pearl North	265	34	22	66	122	46.04%
16	Mount Pearl North	304	36	22	87	145	47.70%
17	Mount Pearl North	303	23	89	94	206	67.99%
18	Mount Pearl North	443	31	86	130	247	55.76%
19	Mount Pearl North	451	39	71	144	254	56.32%
20	Mount Pearl North	382	27	35	91	153	40.05%
21	Mount Pearl North	337	42	74	116	232	68.84%
22	Mount Pearl North	278	43	43	67	153	55.04%
23	Mount Pearl North	252	37	36	55	128	50.79%
24	Mount Pearl North	234	17	18	84	119	50.85%
25	Mount Pearl North	214	27	28	43	98	45.79%
26	Mount Pearl North	294	27	32	85	144	48.98%

## **ELECTORAL DISTRICT OF MOUNT PEARL NORTH VOTER TURNOUT RESULTS**

No.	Polling Division	No. of Electors	Advance Polls	Special Ballot Round One	Special Ballot Round Two	Total Voted	Turnout (%)
27	Mount Pearl North	273	18	40	68	126	46.15%
28	Mount Pearl North	226	40	24	66	130	57.52%
29	Mount Pearl North	310	32	47	88	167	53.87%
30	Mount Pearl North	231	24	23	49	96	41.56%
31	Mount Pearl North	236	15	26	77	118	50.00%
32	Mount Pearl North	229	20	34	56	110	48.03%
33	Mount Pearl North	251	29	34	80	143	56.97%
34	Mount Pearl North	265	31	24	71	126	47.55%
35	Mount Pearl North	234	37	23	68	128	54.70%
36	Mount Pearl North	228	31	10	80	121	53.07%
37	Mount Pearl North	245	20	29	73	122	49.80%

POLLING DIVISION
RECAPITULATION OF VOTES
FOR THE ELECTORAL DISTRICT OF
MOUNT PEARL - SOUTHLANDS

February 13, 2021 Provincial General Election



# **ELECTORAL DISTRICT OF MOUNT PEARL - SOUTHLANDS: SUMMARY OF POLLING DIVISIONS**

	Total Number of Registered Electors in District: 10,647	
Poll	Boundary Descriptions	Registered Electors
1	MOUNT PEARL: Fleet Street; Gibraltar Close; Horatio Close; Old Placentia Road (601 Old Placentia Road only); Portsmouth Close; Trafalgar Drive (Odd numbers 1 to 21, from the intersections of Old Placentia Road to the south intersection of Victory Lane, even numbers 2 to 12 from the intersections of Old Placentia Road to Horatio Close); and Victory Lane.	326
2	MOUNT PEARL: Abbey Lane; Cadiz Close; Collingwood Crescent; Royal Sovereign Close; Sandhurst Close; and Trafalgar Drive (Even numbers 14 and higher from the intersections of Horatio Close to Old Placentia Road, odd numbers 23 and higher from the south intersection of Victory Lane westward to Old Placentia Road).	315
3	MOUNT PEARL: Brett Place; Graham Place; Mortimore Drive (odd numbers 17 to 81, even numbers 18 to 66); Rodes Place; and Wilcox Place.	324
4	MOUNT PEARL: Gilham Crescent; McCurdy Place; Mortimore Drive (odd numbers 1 to 15, even numbers 2 to 16) Murley Drive (odd numbers 43 to 69, even numbers 26 to 44); Relay Road; Tower Lane; and Wilchris Place.	325
5	MOUNT PEARL: Chancery Place; Gates Place; Roehampton Place; Thames Place; Westbrook Landing; Westminster Drive (odd numbers 1 to 35, even numbers 2 to 28); and Whitehall Place.	302
6	MOUNT PEARL: Bletchley Crescent; Crystal Place; Putney Place; Wembley Crescent; and Westminster Drive (odd numbers 37 to 93, even numbers 30 to 62).	282
7	MOUNT PEARL: Bettney Place; Denine Place; Emerald Drive (Odd numbers 45 to 61, even numbers 48 to 60); Gosse Place; Hagen Place; Hodder Place; and Murley Drive (odd numbers 1 to 41, even numbers 2 to 24).	279
8	MOUNT PEARL: Amber Place; Emerald Drive (Odd numbers 1 to 43, even numbers 2 to 46); Opal Place; Sapphire Crescent; and Topaz Place.	323
9	MOUNT PEARL: Bragg Crescent; Gillett Place; Halloran Place; Norman Drive; and Pike Place.	207
10	MOUNT PEARL: Ash Place; Blandford Place; Jackman Drive; and Neal Place.	275
11	MOUNT PEARL: Carroll Drive; Crocker Place; Hanrahan Place; and Yetman Drive.	292
12	MOUNT PEARL: Barbour Drive; Burgess Avenue; Dalton Avenue (including Edgewood Park Condominiums, 20 Dalton Avenue); and Winsor Place.	287
13	MOUNT PEARL: Commonwealth Avenue (even numbers 80 and higher, from the intersection of Commonwealth Avenue and Sunrise Avenue to the intersection of Commonwealth Avenue and Brookfield Road); Gushue Avenue; Hann Place; LeDrew Place; Thomey Place; Whiteley Drive (odd numbers 1 to 25, even numbers 2 to 28).	254
14	MOUNT PEARL: Giles Place; Pumphrey Avenue; Whiteley Drive (odd numbers 27 to 65, even numbers 30 to 94); and Woodford Drive.	262

### **ELECTORAL DISTRICT OF MOUNT PEARL - SOUTHLANDS: SUMMARY OF POLLING DIVISIONS** Total number of Polling Divisions in District: 34 Total Number of Registered Electors in District: 10,647 **Boundary Descriptions** Registered Electors MOUNT PEARL: Commonwealth Avenue (even numbers 14 to 64, the west side of Commonwealth Avenue from the intersections Ruth Avenue to Sunrise Avenue); Edinburgh Drive; First Street (Odd and even numbers 7 to 62, the portion of First Street from the intersections Ruth Avenue to Sunrise Avenue); St. Andrew's Avenue (odd numbers 7 to 27 south side of St. Andrews Avenue from the intersections of Commonwealth Avenue to Sec-277 ond Street, even numbers 12 to 26 north side of St Andrew's Avenue from the intersections of Commonwealth Avenue to Second Street); St. David's Avenue; Sunrise Avenue (even numbers 2 to 26, north side of Sunrise Avenue from the intersections of Commonwealth Avenue to Second Street. odd numbers 1 to 39, from the intersections of Sunrise Avenue to Second Street); and Teasdale Street. MOUNT PEARL: Jacqueline Road; Norma's Avenue; Roosevelt Avenue (odd numbers 19 to 67, even numbers 26 to 60 southern portion of Roosevelt Avenue from the intersections of Ruth Avenue to St Andrew's Avenue); Ruth Avenue (odd numbers 5 to 21, the southern portion of Ruth Avenue from the intersections of Commonwealth Avenue to Kennedy Place); Second Street; and St. Andrew's Avenue (odd numbers 29 to 53 the southern 304 portion of St Andrew's Avenue from the intersections of Second Street to Third Street, even numbers 28 to 44 the northern portion of St. Andrews Avenue from the intersections of Roosevelt Avenue to Third Street). MOUNT PEARL: Bartlett Place; Kennedy Place; Roland Drive; Sunrise Avenue (even numbers 28 to 48, odd numbers 41 to 87 from the intersections of 297 17 Second Street to Fourth Street); and Third Street. MOUNT PEARL: Armstrong Crescent; Collins Place; Fourth Street; Kean Place and Sunrise Avenue (odd numbers 89 and higher from the intersection 314 18 of Fourth Street westward to the end of Sunrise Avenue). MOUNT PEARL: Carleton Drive; Diamond Place; Jeffers Drive (odd numbers 1 to 35, even numbers 2 to 22 from the intersections of Smallwood Drive 19 285 to Fairweather Avenue and Badcock Place); McMaster Place; Woodford Place; and Yale Place. MOUNT PEARL: Badcock Place; Fairweather Avenue; Jeffers Drive (odd numbers 37 and higher, even numbers 24 and higher from the intersections of 310 20 Fairweather Avenue and Badcock Place westward to Smallwood Drive); Whelan Avenue; and White Place. MOUNT PEARL: Harvard Drive; Jeffers Place; Lancaster Crescent; and Oxford Crescent. 329 MOUNT PEARL: Ashford Drive (Odd numbers 1 to 39 and even numbers 32 to 104 from the intersection of Smallwood Drive to the Mount Pearl Cita-22 306 del); Dalhousie Crescent; Princeton Crescent; MOUNT PEARL: Ashford Drive (odd numbers 41 to 95, even numbers 106 to 134); Easton Place; Laval Place; McGill Crescent; and Waterloo Crescent. 23 331 MOUNT PEARL: Hounsell Avenue; Munden Drive (including Pearlgate Apartments, 54 Munden Drive). 287 MOUNT PEARL and ST. JOHN'S: Athens Drive; Laumann Place; Olympic Drive; Ruth Avenue (the southern portion of Ruth Avenue from O'Donel High School to Pitts Memorial Drive exit ramp); Smallwood Drive (even numbers 128 to 146, odd numbers 149 to 165); and Surin Street. St. John's: Clad-238 dagh Road; Clifden Wood's; Duffetts Road; Galway Boulevard and Terry Lane.

MOUNT PEARL: Manley Place; Stojko Place; and Wilson Crescent.

277

### **ELECTORAL DISTRICT OF MOUNT PEARL - SOUTHLANDS: SUMMARY OF POLLING DIVISIONS** Total number of Polling Divisions in District: 34 Total Number of Registered Electors in District: 10,647 **Boundary Descriptions** Registered Electors ST. JOHN'S: Banyan Place: Briarwood Place: Cottonwood Crescent: Great Southern Drive: Jacaranda Place: Lilac Crescent: and Southlands Boulevard. 337 ST. JOHN'S: Cherrybark Crescent; Cypress Street; Gabriel Road; Ginger Street; Mahogany Place; Ozark Place; Pepperwood Drive; Peppertree Place; 28 437 Redberry Street; Sugar Pine Crescent and Tree Top Drive. ST. JOHN'S: Bayberry Place; Palm Drive; and Parkview Crescent. 318 30 ST. JOHN'S: Almond Crescent; Mark Nichols Place; Mike Adam Place; and Toby McDonald Street. 368 ST. JOHN'S: Brad Gushue Crescent; Gold Medal Drive; Jamie Korab Street; and Russ Howard Street. 332 339 32 ST. JOHN'S: Butterworth Place; Fallowtree Place; Jennmar Crescent; Rivergreen Close; Serpentine Street; Sprucedale Drive; and Triton Place. ST. JOHN'S: Bulrush Avenue; Diamond Marsh Drive; Gisborne Place; Green Acre Drive; Heavy Tree Road (odd numbers 29 to 59, even numbers 30 to 78); Ruby Line (even numbers 270 to 358, odd numbers 285 to 345, from Robert E. Howlett Memorial Drive Overpass to Southlands Boulevard); and 471 Ruby Place (including Ruby Manor, 10 Ruby Place).

ST. JOHN'S: Cheeseman Drive; Cochrane Pond Road (north side of Cochrane Pond Road from the intersection of Robert E. Howlett Memorial Drive to

Cochrane Pond); Douglas Street; Ironwood Place; Kenai Crescent; Sequoia Drive; Sitka Street; Sumac Street and Teakwood Drive.

437

	ELECTORAL DISTRICT OF MOUN PEARL - SOUTHLANDS OFFICIAL RESULTS										
No.	Poll	Eligible	Voters		Ballots Counted						
		Revised 2021 List	Number of Swear Ins at the Polls	GRANT, Cindy PC	HAYWARD, Karla LIB	LANE, Paul N-A	WINSOR, Cara Krista NDP	Rejected Ballots	Total Ballots		
1	Advance Poll	10,524	120	150	324	707	29	6	1,216		
2	Special Ballots	10,647	-	647	1,062	2.738	123	28	4,598		
				797	1,386	3,445	152	34	5,814		

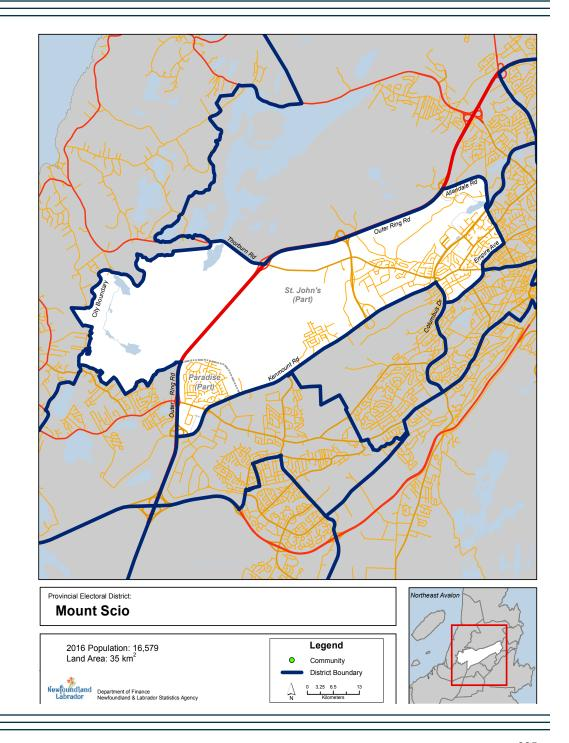
## **ELECTORAL DISTRICT OF MOUNT PEARL - SOUTHLANDS VOTER TURNOUT RESULTS**

No.	Polling Division	No. of Electors	Advance Polls	Special Ballot Round One	Special Ballot Round Two	Total Voted	Turnout (%)
01	Mount Pearl - Southlands	325	50	37	89	176	54.15%
02	Mount Pearl - Southlands	309	42	38	103	183	59.22%
03	Mount Pearl - Southlands	325	48	51	97	196	60.31%
04	Mount Pearl - Southlands	332	43	54	92	189	56.93%
05	Mount Pearl - Southlands	307	47	31	108	186	60.59%
06	Mount Pearl - Southlands	286	37	26	107	170	59.44%
07	Mount Pearl - Southlands	288	52	33	77	162	56.25%
08	Mount Pearl - Southlands	317	34	36	98	168	53.00%
09	Mount Pearl - Southlands	210	13	18	72	103	49.05%
10	Mount Pearl - Southlands	275	33	38	88	159	57.82%
11	Mount Pearl - Southlands	292	30	38	80	148	50.68%
12	Mount Pearl - Southlands	295	38	62	60	160	54.24%
13	Mount Pearl - Southlands	252	36	32	56	124	49.21%
14	Mount Pearl - Southlands	256	26	23	68	117	45.70%
15	Mount Pearl - Southlands	274	35	37	64	136	49.64%
16	Mount Pearl - Southlands	309	26	36	86	148	47.90%
17	Mount Pearl - Southlands	303	17	40	78	135	44.55%
18	Mount Pearl - Southlands	317	44	35	76	155	48.90%
19	Mount Pearl - Southlands	285	27	22	70	119	41.75%
20	Mount Pearl - Southlands	311	39	32	74	145	46.62%
21	Mount Pearl - Southlands	339	39	36	89	164	48.38%
22	Mount Pearl - Southlands	308	51	38	85	174	56.49%
23	Mount Pearl - Southlands	336	48	48	86	182	54.17%
24	Mount Pearl - Southlands	290	18	32	62	112	38.62%
25	Mount Pearl - Southlands	277	17	35	99	151	54.51%
26	Mount Pearl - Southlands	279	17	30	75	122	43.73%

### **ELECTORAL DISTRICT OF MOUNT PEARL - SOUTHLANDS VOTER TURNOUT RESULTS** No. of Advance Special Ballot Special Ballot Polling Division Turnout (%) No. Total Voted Round One Round Two Electors Polls Mount Pearl - Southlands 67.61% Mount Pearl - Southlands 62.28% Mount Pearl - Southlands 61.05% Mount Pearl - Southlands 60.21% Mount Pearl - Southlands 60.36% Mount Pearl - Southlands 59.48% Mount Pearl - Southlands 64.53% Mount Pearl - Southlands 69.08%

POLLING DIVISION
RECAPITULATION OF VOTES
FOR THE ELECTORAL DISTRICT OF
MOUNT SCIO

February 13, 2021 Provincial General Election



# **ELECTORAL DISTRICT OF MOUNT SCIO: SUMMARY OF POLLING DIVISIONS**

Total Number of Registered Electors in District: 9,356						
Poll	Boundary Descriptions	Registered Electors				
1	ST. JOHN'S: Bonaventure Avenue (Odd numbers 99 to 131); Byron Street; Elizabeth Avenue (Odd numbers 201 to 253, from Allandale Road to Newtown Road and even numbers 200 to 208, from Allandale Road to Westerland Road); Empire Avenue (Even numbers 116 to 130, from Mayor Avenue to Newtown Road); Halliday Place; Newtown Road (Even numbers 82 to 136, east side of Newtown Road from Elizabeth Avenue to Empire Avenue); Pine Bud Place; Rodney Street; Wallace Place; and Whiteway Street (Odd and even numbers 1 to 57, from Bonaventure Avenue to Newtown Road).	305				
2	ST. JOHN'S: Allandale Road (Number 57, MUN Apartments including Baltimore Court; Burtons Pond; Cabot Court; Cartier Court; Gilbert Court; and Guy Court); Burtons Pond Road; Clark Place; Irwins Road; Livyers Loop (Including MacPherson College, Cluett Hall; and Shiwak Hall, 40 Livyers Loop); Paton College Residences (Including Barnes House; Blackall House; Bowater House; Burke House; Curtis House; Doyle House; Hatcher House; Rothermere House; and Squires House); Pedagogues Close; Phelan Road; Prince Philip Drive (The south side of Prince Philip Drive from the intersection of Prince Philip Drive and Westerland Road, to the intersection of Prince Philip Drive and Allandale Road); and Russell Road.	35				
3	ST. JOHN'S: Baltimore Street; Cowperthwaite Court; Empire Avenue (Even numbers 134 to 272, from Newtown Road to Freshwater Road); Guy Street; Hoyles Avenue; Kirke Place; Little Street; Newtown Road (Odd numbers 93 to 147, from Empire Avenue to Elizabeth Avenue); and Whiteway Street (Odd and even numbers 59 to 114).	367				
4	ST. JOHN'S: Anderson Avenue; Elizabeth Avenue (Even numbers 386 to 416, odd numbers 257 to 415, from Newtown Road to Freshwater Road, including Summerville Condominiums, 386 Elizabeth Avenue); Ellis Place; Gibbs Place; Gosling Street; Graves Street; Howlett Avenue; Keegan Court; Mitchell Court; and Stabb Court.	344				
5	ST. JOHN'S: Blackall Place; Burke Place; Curtis Place; Gambier Street; Lambe's Lane; Paton Street; Prince Philip Drive (The south side of Prince Philip Drive from the intersection Westerland Road to Clinch Cresent); University Avenue; and Westerland Road (The west side of Westerland Road).	283				
6	ST. JOHN'S: Dorset Street; Dundas Street; Hatcher Street; Oxen Pond Road (Odd and even numbers 3 to 54); Prince Philip Parkway (From directly across from Clinch Crescent to the Thorburn Road intersection); and Wexford Street.	322				
7	ST. JOHN'S: Abbott Avenue; Algerine Place; Empire Avenue (The north side of Empire avenue from the intersection of Empire Avenue and Freshwater Road, to the intersection of Empire Avenue and Stamps Lane); Freshwater Road (Even and odd numbers 206 to 342, including Freshwater Plaza Apartments numbers 279, 285 and 293); Stamp's Lane (Odd and even numbers 37 to 81); Terra Nova Road (Odd and even numbers 1 to 61, from Freshwater Road to Stamp's Lane); Wishingwell Place; and Wishingwell Road (Even and odd numbers 6 to 46, from Terra Nova Road to Stamp's Lane).	361				
8	ST. JOHN'S: Crosbie Place; Crosbie Road (Including Columbus Terrace and Grenfell Court Apartments, 30 and 64 Crosbie Road); and Empire Avenue (Even numbers 346 to 416, from Stamps Lane to Columbus Drive, including Kelly's Brook Apartments, 346 to 356 Empire Avenue).	331				
9	ST. JOHN'S: Portia Place; Terra Nova Road (Odd and even numbers 67 to 124, including Terra Nova Manor and Valleyview Apartments); Thetis Place; and Wishingwell Road (Odd and even numbers 51 to 75).	241				
10	ST. JOHN'S: Ayrshire Place; Baird Place; Glasgow Place; Prestwick Place; Vinnicombe Place; Vinnicombe Street (Odd and even numbers 1 to 20); and Wicklow Street.	273				
11	ST. JOHN'S: MacPherson Avenue; Oxen Pond Place; Oxen Pond Road (Even and odd numbers 72 to 98); Thorburn Road (Even numbers 2 to 46): Vinnicombe Street (Even and odd numbers 22 to 42); Weymouth Street; and Wickham Place.	250				

# **ELECTORAL DISTRICT OF MOUNT SCIO: SUMMARY OF POLLING DIVISIONS**

	Total Number of Registered Electors in District: 9,356						
Poll	Poll Boundary Descriptions						
12	ST. JOHN'S: Arctic Avenue; Blaketown Place; Clinch Crescent (Including Ronald McDonald House, 150 Clinch Crescent); Donegal Place; Exmouth Street; Kerwin Place; Larkhall Street (Including Forest Hill Apartments, 91 Larkhall Street); Morrissey Road; Mosdell Road; Mount Scio Place; Mount Scio Road (Odd numbers 1 to 335, south side of Mount Scio Road from Thorburn Road easterly, to its intersection with Mount Scio Place. Also the residences from Mount Scio Place to Ridge Road and even numbers 2 to 348, north side of Mount Scio Road from Thorburn Road easterly to Mount Scio Place); Nagle's Place; O'Brien's Hill; Oxen Pond Road (Odd and even numbers 149 to 150); Prince Philip Drive (North side, from Allandale Road to Wicklow Street, including Coughlan College and Health Sciences Centre, 300 Prince Philip Drive); Sandpits Road; Thorburn Road (Even numbers 48 to 82, including Exmouth Manor Apartments, 78 Thorburn Road and Thornlea Manor, 82 Thorburn Road); and Warners Road.	309					
13	ST. JOHN'S: Bambrick Street; Bergeron Place; Faulkner Street; Gillies Road; Groves Road (Odd and even numbers from 35 to 254, the south-east portion of Groves Road from Mount Scio Road to the Outer Ring Road); MacLaren Place; Marshall Place; Meeker Place and Seaborn Street.	420					
14	ST. JOHN'S: Cumberland Crescent.	243					
15	ST. JOHN'S: Austin Street (Even numbers 70 to 88); Duffy Place; Goldstone Street; Hallett Crescent; Ledum Place; Mews Place; Moss Heather Drive; Mullaly Street; O'Leary Avenue; Peet Street; Picea Lane; Pippy Place; and Thorburn Road (Odd numbers 81 to 109).	234					
16	ST. JOHN'S: Cedar Brae Crescent; Evelyn Place; and Thorburn Road (Odd numbers 111 to 815, even numbers 186 to 582).	286					
17	ST. JOHN'S: Critch's Path; Lobelia Street; Sorrel Drive; Wigmore Court (Including Wigmore Court Apartments, Building Numbers 1, 5, 6, 12, 14 and 16; Wigmore Court Manor, Building Number 11; and Avalon Apartments, 2 Wigmore Court).	230					
18	ST. JOHN'S: Adventure Avenue; Ariel Place; Capulet Street; Curlew Place; Hamlet Street; Huntsman Place; Kelsey Drive; Kenmount Road (Even numbers 30 to 480, north side of Kenmount Road); Kiwanis Street; Ladysmith Drive; Maurice Putt Crescent; Messenger Drive; Miranda Street; Nautilus Street; Ophelia Place; Parrell's Lane; Solway Crescent; and Tigress Street.	331					
19	ST. JOHN'S: Blue Jacket Place; Caribou Place; Great Eastern Avenue (Odd and even numbers 1 to 56); Marsland Place; and Plover Street.	147					
20	ST. JOHN'S: Antelope Street; Dauntless Street; Georgina Street; Nerissa Place; Petite Forte Drive; and Rosalind Street.	261					
21	ST. JOHN'S: Desola Street; Duke Street; Hopedale Crescent; Lady Anderson Street; Orlando Place; Stephano Street; and Wolf Street.	271					
22	ST. JOHN'S: Gil Eannes Drive; Nonia Street; and Northern Ranger Street.	202					
23	ST. JOHN'S: Ann Harvey Place; Bar Haven Street; Cape Norman Street; Great Eastern Avenue (Odd and even numbers greater than 56); Henry Larsen Street; Iceland Place; Leonard J. Cowley Street; Oberon Street; Pluto Street; Sir Wilfred Grenfell Street; and Titania Place.	328					
24	PARADISE: Canterbury Drive; Drummond Place; Evergreen Drive; Hancock Place; Hillsdale Crescent; Rathburn Drive; and Tennyson Place.	336					
25	PARADISE: Arcadian Close; Castletown Place; Clevedon Crescent; Elgin Drive; Gainsborough Place; Moorgate Close; Newcastle Place; and Ulverston Close.	255					

### **ELECTORAL DISTRICT OF MOUNT SCIO: SUMMARY OF POLLING DIVISIONS** Total number of Polling Divisions in District: 33 Total Number of Registered Electors in District: 9,356 **Boundary Descriptions** Registered Electors 249 PARADISE: Calderwood Place; Cardiff Place; Dungarvan Street; Ellesmere Avenue; Sandhurst Place; and Stonehaven Place. PARADISE: Beechnut Drive; Carlisle Drive (All even numbers, odd numbers 33 and greater); Elizabeth Drive (Odd and even numbers 159 and higher); 27 390 Maple Drive (Even numbers); and Willow Drive (Even numbers 2 to 4). PARADISE: Bridgewater Place; Horncastle Drive; Palmerston Drive; Summerford Place; and Sunderland Drive. 337 28 PARADISE: Aragon Crescent; Brougham Drive; Burlington Place; Denehurst Street; Durango Drive; Elliston Street; Gervase Place; Kenmount Road 397 (North side); Kenora Place; Montana Drive; and Superior Street. PARADISE: Ashley Place; Elizabeth Drive (Even and odd numbers 104 to 158); Gillian Place; Joanna Place; Priscilla Place; and Stephanie Avenue. 315 230 PARADISE: Ashgrove Drive; Christine Crescent; Iris Place; and Jane Heights. 31 PARADISE: Carlisle Drive (Odd numbers 1 to 49); Cedar Drive; Juniper Drive; Lombardy Place; Magnolia Drive; Maple Drive (Odd numbers 1 to 55); 248 32 Pinegrove Drive; and Willow Drive (Odd numbers, even numbers 6 and greater). PARADISE: Elizabeth Drive (Odd and even numbers 1 to 103A); Kinsdale Road; St. Anne's Crescent; Topsail Road (Even numbers 1268 to 1328, from Kenmount Road to Outer Ring Road Overpasses and odd numbers 1297 to 1345, from Kenmount Road to Outer Ring Road Overpasses); and Wyn-225

nford Drive.

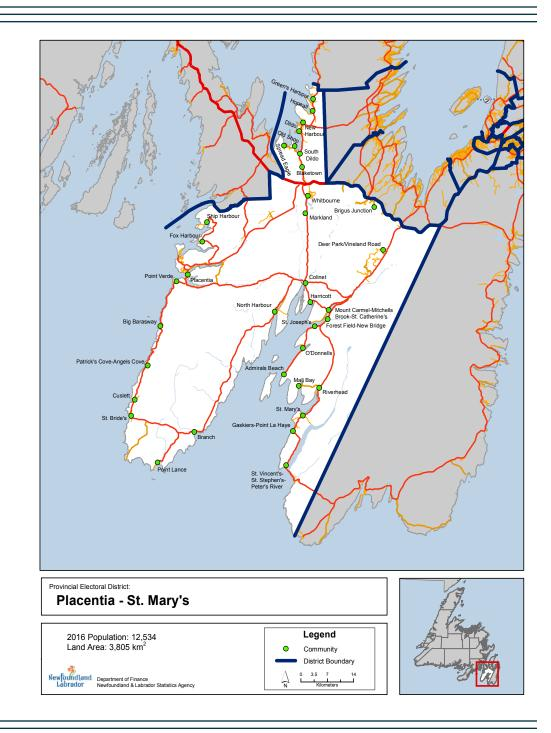
	ELECTORAL DISTRICT OF MOUNT SCIO: OFFICIAL RESULTS										
No.	Poll	Eligible	e Voters		Ballots Counted						
		Revised 2021 List	Number of Swear Ins at the Polls	BORNE, Larry G. N-A	FOLLETT, Damian PC	NEWBURY, Andrea NL ALL	O'LEARY, Sheilagh NDP	STOODLEY, Sarah LIB	Rejected Ballots	Total Ballots	
1	Advance Poll	9,242	141	3	259	11	232	508	0	1,013	
2	Special Ballots	9,356	-	15	893	49	842	1,503	64	3,366	
				18	1,152	60	1,074	2,011	64	4,379	

ELECTORAL DISTRICT OF MOUNT SCIO VOTER TURNOUT RESULTS									
No.	Polling Division	No. of Electors	Advance Polls	Special Ballot Round One	Special Ballot Round Two	Total Voted	Turnout (%)		
01	Mount Scio	307	48	38	70	156	50.81%		
02	Mount Scio	36	1	3	6	10	27.78%		
03	Mount Scio	384	26	38	64	128	33.33%		
04	Mount Scio	351	27	26	85	138	39.32%		
05	Mount Scio	279	28	48	53	129	46.24%		
06	Mount Scio	334	44	63	73	180	53.89%		
07	Mount Scio	360	37	27	72	136	37.78%		
08	Mount Scio	342	17	33	69	119	34.80%		
09	Mount Scio	235	12	19	45	76	32.34%		
10	Mount Scio	268	22	36	55	113	42.16%		
11	Mount Scio	253	34	26	54	114	45.06%		
12	Mount Scio	319	23	49	79	151	47.34%		
13	Mount Scio	426	23	48	101	172	40.38%		
14	Mount Scio	252	10	21	60	91	36.11%		
15	Mount Scio	239	8	33	57	98	41.00%		
16	Mount Scio	299	20	44	72	136	45.48%		
17	Mount Scio	236	13	42	58	113	47.88%		
18	Mount Scio	407	41	62	168	271	66.58%		
19	Mount Scio	160	19	19	47	85	53.13%		
20	Mount Scio	291	26	51	96	173	59.45%		
21	Mount Scio	291	50	38	72	160	54.98%		
22	Mount Scio	206	23	18	53	94	45.63%		
23	Mount Scio	374	42	35	155	232	62.03%		
24	Mount Scio	356	51	37	107	195	54.78%		
25	Mount Scio	265	38	25	79	142	53.58%		
26	Mount Scio	270	31	25	70	126	46.67%		

ELECTORAL DISTRICT OF MOUNT SCIO VOTER TURNOUT RESULTS										
No. Polling Division		No. of Electors	Advance Polls	Special Ballot Round One	Special Ballot Round Two	Total Voted	Turnout (%)			
27	Mount Scio	417	61	40	125	226	54.20%			
28	Mount Scio	360	44	44	128	216	60.00%			
29	Mount Scio	435	72	46	128	246	56.55%			
30	Mount Scio	311	31	39	63	133	42.77%			
31	Mount Scio	230	39	19	58	116	50.43%			
32	Mount Scio	253	26	9	61	96	37.94%			
33	Mount Scio	232	29	23	54	106	45.69%			

POLLING DIVISION
RECAPITULATION OF VOTES
FOR THE ELECTORAL DISTRICT OF
PLACENTIA - ST. MARY'S

February 13, 2021 Provincial General Election



### **ELECTORAL DISTRICT OF PLACENTIA - ST. MARY'S: SUMMARY OF POLLING DIVISIONS** Total number of Polling Divisions in District: 41 Total Number of Registered Electors in District: 9,303 **Boundary Descriptions** Registered Electors SALMONIER LINE: The Community of Salmonier Line (all residences south of the intersection of the Trans-Canada Highway and the Salmonier Line); Beaver Pond Road; Belbins Pond Road; Bull Pond Road; Cleary's Drive; Deer Park Road; Governors Park Road; Hender's Road; Loone Lane; Moon Light | 128 Lane; Murphy's Path; Penny's Lane; Pioneer Line; and Vineland Road. BRIGUS JUNCTION - MAHERS and MIDDLE GULL POND: The Cabin areas of Brigus Junction; Mahers; and Middle Gull Pond including Angle Avenue; Birch Place; Bluejay Lane; Brigus Junction Road; Connor's Cove; Country Lane; Emberly Place; Hall's Lane; Hawco's Road; Junction Heights; Junction Park; Juniper Crescent; Larch Place; Leary's Place; Mahers Road; Main Road; Maple Place; Marsh Place; Middle Gull Pond Road; Mill Road; Old 132 Junction Road; Penney Lane; Penney Lane Extension; Ryan's Lane; Ryan's Pond; Spruce Place; Strawberry Hill Road; Third Junction; Upshall's Road; Watergate Place; Whelan's Pond; Whitbourne Avenue; and Williams Place. WHITBOURNE and OCEAN POND: Whitbourne: Autumn Drive; Beechwood Drive; Birchy Road; Bishops Lane; Brigus Road (including Legion Homes, 7 Brigus Road); Evergreen Place; Gushue Drive; Hutching's Lane; Lakeview Drive; Little Goose Drive; Main Street; Old Brigus Road; Sharpe Place; Vokey 393 Place; Vokey's Road; Wade Place; and Whitbourne Avenue. Ocean Pond (cabin area) including Amber Drive; Cottage Place; Del Ray Road; Gould's Pond; Gould's Pond Extension; Juniper Grove Road; Ocean Pond Road; and Rocky Pond. Woody Acres Camp Facility (off the Trans-Canada Highway). NEW HARBOUR: Harbour Drive; Higdon's Hill; Higdon's Lane; Main Road; Miller's Lane; Old Cemetery Road; Route 80 (from the intersection of Route 315 80 and Route 73 to the community of New Harbour); Woodman's Lane; and Woodman's Road. NEW HARBOUR: Allan George's Road; Anderson's Cove Road; Church Hill; Church Road; Deering's Road; Denny's Pond; Fish Plant Road; Gilbert's Road; Higdon's Road; Hill Road; Lodge Road; New Harbour Barrens; Newhooks Hill; Point Road; Pond Road; Sim's Loop; Smith's Road; Thorne's Road; 277 Thorne's Road Extension: West Side Road: William's Hill: and William's Road. HOPEALL: The community of Hopeall including Cumbys Road; East Side Road; Gilberts Road; Hopeall Road; Main Highway (Also Known as Trinity Road 162 South); Mount Eagle Drive; Perry's Road; Pitcher's Road; and Simmons Lane. GREEN'S HARBOUR: Brace's Road; Glover Road; Golden Arm Road; Green's Lane; Hilliers Lane; Lew Reids Road; Main Highway (also known as Route 80, odd and even numbers 1 to 89 from the intersections of Main Road in Hopeall to Brace's Road); Mill Road; Old Hopeall Road; Route 80 (from the 205 intersection of Route # 80 and Route # 73 to the community of Hopeall); Simmon's Road; South Side Road; and West Side Road. GREEN'S HARBOUR: Coopers Hill; Crocker's Hill; Crocker's Cove Road; East Side Road; Jack's Lane; Main Highway (also known as Route 80, even and odd numbers 90 to 209 from the intersections of Brace's Road to the community boundary of Green's Harbour); March's Lane; Old Track Road; and 271 Vaters Road. DILDO: Cecil Reids Road; Cemetery Road; Church Hill; Elfords Road; Harnums Point; Head Road; Head Cove Road; Hill Road; Main Road (including 276 Honeysuckle Estates, 79 Main Road); Point Road; Pretty's Hill; Pretty's Lane; Reids Lane; and Viking Place. DILDO and BROAD COVE (Trinity Bay): Dildo: Anderson's Cove Road; Backside Road; Ballfield Road; David Thorne Road; Front Road; George's Road; Lockyer's Road; Newhook's Road; Pinsent's Road; Pumphouse Road; Rube Reids Lane; Station Road; Winter's Road; and Woodrow Reid's Road. The 306 community of Broad Cove including Main Road; and Old Broad Cove Road.

### **ELECTORAL DISTRICT OF PLACENTIA - ST. MARY'S: SUMMARY OF POLLING DIVISIONS** Total number of Polling Divisions in District: 41 Total Number of Registered Electors in District: 9,303 **Boundary Descriptions** Registered Electors SOUTH DILDO, OLD SHOP and SPREAD EAGLE: The community of Old Shop including Atlantic View Avenue; Main Road; Old Shop Road; Peddles Road; Spread Eagle Road; and Thorne's Road. The community of Spread Eagle including Alva Drive; Burnt Point Road; Island Pond Road; and Old Chapel Arm | 347 Road. The community of South Dildo including Brazil's Road; Day's Road; Fish Plant Road; Main Road; Old Shop Road; and Reid's Road. BLAKETOWN: Country Lane; Dawe's Hill; Eldred's Lane; Ethan's Lane; Evergreen Crescent; Genesis Drive; Harley Road; Hillier's Road; Holiday Hill; Lakeview Drive; Mason Lane; McKenley Drive; North Ridge Avenue; North Ridge Crescent; Old Track Road; Old Trinity Road South Highway; River 251 Road; Russell Crescent; Smith's Road; Swamp Land; Timberland Estates; and Trinity Road South (odd numbers 1 to 193, even numbers 2 to 104). BLAKETOWN: Trinity Road South (even numbers 106 to 274, odd numbers 195 to 443). 193 179 MARKLAND: The community of Markland including Griffin's Road; Hurley's Road; Markland Road; and William Baldwin's Road. 14 WHITBOURNE and PLACENTIA JUNCTION: Bond Road; Brown's Crescent; Brown's Place; Cabot Avenue; Cabot Avenue Extension; Circular Road; Forestry Road; Grange Road; Jones Lane; Main Road; Mills Lane; Petipas Road; Station Road; Whitbourne Avenue; and Whitbourne Avenue Extension. 291 Placentia Junction (Cabin Area). DUNVILLE: Clarke's Hill; Main Road (including Golden Care Retirement Home). 288 16 DUNVILLE: Church Road; Davis Hill; Fox Harbour Road; Frecker Place; Frecker Place Extension; Hunts Road; Mill Brook Road; P4 Place; Power Street; 17 307 Station Road; Villa Marie Drive; and Villa Marie Drive Extension. DUNVILLE: Ferndale Road (northern non-residential area); Fewer's Road; Follett's Lane; Harbour Drive; Hickey's Lane; Lake's Road; Lake's Road Exten-203 sion; Murphy's Lane; and Trailer Park. FOX HARBOUR: The Town of Fox Harbour including Burnt Hill Lane; Church Loop; Dreaddy's Road; Graveyard Road; Green Road; Healey's Lane; Kelly's Lane; King's Point; Main Road; Murray's Lane; O'Leary's Lane; Sampson's Lane; Seaview Lane; Ship Harbour Road; Southside Road; Traverse's Lane; 178 and Whiffen's Road. 117 SHIP HARBOUR: The community of Ship Harbour. JERSEYSIDE: Battery Road; Blanche Street; Bradshaw Place; Cabot Street; Castle Hill Road; Elizabeth Street; Ferndale Road (southern residential area); Fort Louis Road; Gardiner Place; Guy Street; Humphrey Street; Jerseyside Hill; Joan's Place; O'Keefe's Lane; Old Castle Hill Road; Pittman Place; 287 Power's Lane: and Whelan Place. FRESHWATER (PLACENTIA BAY): Brook Lane; Brook Road; Duke's Lane; New Settlement Hill; Old Settlement Hill; Sampson's Lane; and Sampson's Lane 227 Extension. FRESHWATER (PLACENTIA BAY): Back Path Road; Evely's Hill; First Street; Freshwater Crescent; Kelly's Lane; Larkin Drive; Murphy's Lane; and Second 23 207

Street.

# **ELECTORAL DISTRICT OF PLACENTIA - ST. MARY'S: SUMMARY OF POLLING DIVISIONS**

	Total Humber of Foling Divisions in District. 41						
	Total Number of Registered Electors in District: 9,303						
Poll	Poll Boundary Descriptions						
24	PLACENTIA: Amherst Road; Banker's Road; Basque Avenue; Blenheim Street; Cabot Street; Flynn Street; Gilbert Street; Gilwell Street; Hartigan Street; Hillview Street; Jubilee Street; Legion Street; McKendrick Street; Mount Pleasant Street; O'Keefe Street; O'Reilly Street; Orcan Drive; Osbourne Street; Patterson Drive; Riverside Crescent; Roche Street; Swan's Road; and Sweetman Avenue.	278					
25	PLACENTIA: Atlantic Avenue; Bartlett Street; Beach Road; Blockhouse Road; Bruley Avenue; Churchill Avenue; Collins Lane; Collins Place; Corbin Street; Corrigan Place(Including Lions Manor Nursing Home and Placentia Health Care Centre, 1 Corrigan Place); Dixon Street; Gale's Road; Greene Street; Hatfield Place; King Street; Morley Drive (Including Beachside Manor, 11 Morley Drive); Prince William Drive; Roosevelt Avenue; and Verran Street.	332					
26	PLACENTIA: Blockhouse Drive; Bonds Lane; Bond's Path; Burnt Woods Place; Lannon Place; Main Road; O'Flaherty Avenue; Old Point Verde Road; Smelt River Road; and Tunis Street.	230					
27	PLACENTIA: Hannon's Avenue; Kelly Crescent; King's Lane; Miller's Road; Morrissey's Lane; O'Brien Street; Shaw's Lane; and Southeast Road (including the portion also known as Colinet Road that extends to Bridge number 5).	306					
28	POINT VERDE, LITTLE BARASWAY (Placentia Bay), GREAT BARASWAY, SHIP COVE (Placentia Bay), and GOOSEBERRY COVE (Placentia Bay): The community of Point Verde including Cape Shore Highway; Lighthouse Road; Main Road; and Point Verde Road. The community of Little Barasway including Main Road; and Old Road. The community of Great Barasway including Main Road; Merrigan's Road; O'Keefe's Lane; and Old Road. The community of Ship Cove including Main Road. The community of Gooseberry Cove.						
29	ANGEL'S COVE, PATRICK'S COVE and CUSLETT: The community of Angel's Cove including Coffey's Road; Cove Road; and Main Road. The community of Patrick's Cove including Beach Road; Main Road; McGrath's Road; and Mountain Road. The community of Cuslett including Main Road and Old Road.	100					
30	ST. BRIDE'S: The Town of St. Bride's including Foley's Square; Main Street; and Meadowbrook Villa.	260					
31	POINT LANCE: The Town of Point Lance including Hill Road; Main Road; and Old Church Road.	93					
32	BRANCH: The Town of Branch including Campbell's Lane; Main Road; Top Road; and Wester Cove Road.	226					
33	NORTH HARBOUR (St. Mary's Bay): The community of North Harbour (St. Mary's Bay).	82					
34	COLINET and HARRICOTT: The Town of Colinet including Colinet Road (from the Main Road in Colinet to No 5 Bridge). The community of Harricott.	153					
35	MOUNT CARMEL - MITCHELL'S BROOK - ST. CATHERINE'S: The Town of Mount Carmel - Mitchell's Brook - St. Catherine's.	283					
36	ST. JOSEPH'S, FOREST FIELD, NEWBRIDGE and O'DONNELLS: The Town of St. Joseph's. The community of Forest Field. The community of Newbridge. The community of O'Donnells.	242					
37	ADMIRAL'S BEACH: The Town of Admiral's Beach including Corcoran's Lane; Main Road; and Old Road.	114					
38	RIVERHEAD and MALL BAY: The community of Mall Bay. The Town of Riverhead (including Lewis Personal Care Home, Riverhead).	143					

	ELECTORAL DISTRICT OF PLACENTIA - ST. MARY'S: SUMMARY OF POLLING DIVISIONS						
	Total number of Polling Divisions in District: 41						
	Total Number of Registered Electors in District: 9,303						
Poll	Boundary Descriptions	Registered Electors					
39	ST. MARY'S: Back Road; Battery Road; Bonia's Lane; Bowen's Lane; Cemetery Road; Court House Hill; Davis Lane; Dillon's Lane; Gulch Road; Lance Cove Road; Main Road (including Neville's Special Care Home, 483 Main Road); Molloy's Hill; Molloy's Lane; Mooney's Lane; Mount Road; Path End Road; Pitty Paw Path; Plant Road; Point Road; Walsh's Lane; and Yetman's Lane.	317					
40	GASKIERS-POINT LA HAYE: The community of Point La Haye including Bishop's Road; Dunphy's Lane; East Loop Road; Main Road; and Timber Cove Road. The community of Gaskiers including Bog Land Road; Critch's Lane; Critch's Road; Highway 90; Kielly's Lane; Main Road; Old Back Road; Pumphouse Road; and West Loop Road.	194					
41	ST. VINCENT'S, ST. STEPHEN'S and PETER'S RIVER: The town of St. Vincent's including Cape English Road; Cemetery Road; Charlie's Hill; Gibbon's Road; Hayward's Road; Highway 90; Main Road; Mayor Avenue; Moriarty's Lane; Moriarity's Road; Museum Road; Stamps Hill; The Flat; and Watson's Road. The town of St. Stephen's including Cove Hill and Highway 10 (That portion of Highway #10 within the municipal boundaries of St. Stephen's and Peter's River and that section which extends approximately 1.8 kilometers past the municipal boundary, toward the road leading to St. Shotts). The town of Peter's River including Fisherman's Road; Flemings Hill; Mill Road; and Molloy's Lane.						

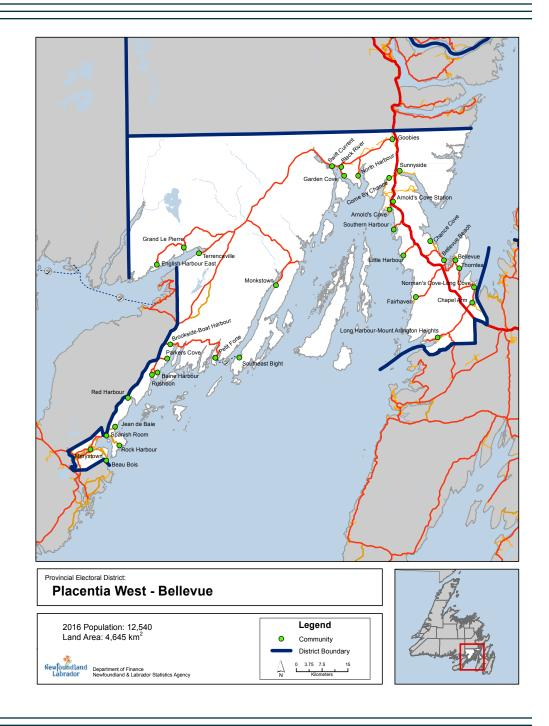
	ELECTORAL DISTRICT OF PLACENTIA - ST. MARY'S: OFFICIAL RESULTS									
No.	Poll	Eligible Vot	Ballots Counted							
		Revised 2021 List	Number of Swear Ins at the Polls	GAMBIN- WALSH, Sherry LIB	MANNING, Calvin PC	WHITTLE, Clem J. NL ALL	Rejected Ballots	Total Ballots		
1	Advance Poll	9,222	68	478	466	17	3	964		
2	Special Ballots	9,303	-	2,074	1,870	114	29	4,087		
				2,552	2,336	131	32	5,051		

### **ELECTORAL DISTRICT OF PLACENTIA - ST. MARY'S VOTER TURNOUT RESULTS** Advance Special Ballot Special Ballot No. of Turnout (%) **Polling Division** No. Total Voted Polls Round One Round Two Electors 100.00% Placentia - St. Mary's 54.84% Placentia - St. Mary's 60.40% Placentia - St. Mary's Placentia - St. Mary's 51.57% Placentia - St. Mary's 48.80% 43.25% Placentia - St. Mary's 49.09% Placentia - St. Mary's 46.05% Placentia - St. Mary's Placentia - St. Mary's 43.46% Placentia - St. Mary's 55.17% Placentia - St. Mary's 49.35% Placentia - St. Mary's 47.27% 52.07% Placentia - St. Mary's 34.09% Placentia - St. Mary's Placentia - St. Mary's 42.16% Placentia - St. Mary's 47.94% Placentia - St. Mary's 51.74% Placentia - St. Mary's 64.58% Placentia - St. Mary's 53.74% Placentia - St. Mary's 60.44% Placentia - St. Mary's 53.97% Placentia - St. Mary's 54.42% Placentia - St. Mary's 39.74% 54.50% Placentia - St. Mary's Placentia - St. Mary's 58.16% Placentia - St. Mary's 52.19%

### **ELECTORAL DISTRICT OF PLACENTIA - ST. MARY'S VOTER TURNOUT RESULTS** Special Ballot Special Ballot No. of Advance Turnout (%) **Polling Division Total Voted** Polls Round One Round Two Electors Placentia - St. Mary's 61.60% Placentia - St. Mary's 57.36% Placentia - St. Mary's 72.62% Placentia - St. Mary's 70.71% Placentia - St. Mary's 67.31% Placentia - St. Mary's 81.00% Placentia - St. Mary's 69.53% Placentia - St. Mary's 67.86% Placentia - St. Mary's 61.49% 46.96% Placentia - St. Mary's Placentia - St. Mary's 49.60% Placentia - St. Mary's 57.02% Placentia - St. Mary's 61.70% Placentia - St. Mary's 68.82% Placentia - St. Mary's 51.03% Placentia - St. Mary's 60.69%

POLLING DIVISION
RECAPITULATION OF VOTES
FOR THE ELECTORAL DISTRICT OF
PLACENTIA WEST - BELLEVUE

February 13, 2021 Provincial General Election



	Total Number of Registered Electors in District: 9,674	
Poll	Boundary Descriptions	Registered Electors
1	LONG HARBOUR - MOUNT ARLINGTON HEIGHTS: The town of Long Harbour-Mount Arlington Heights including Bar Haven Road; Big Head Road; Brookside Boulevard; Church Road; Depot Road; Gambin's Road; Heritage Road; Keating's Point Road; King's Point Road; Long Harbour Road; Main Street (odd numbers 1 to 925A, even numbers 2 to 924); Maturin Crescent; Middle Pond Road; Newtown Road; Norman's Lane; Norman's Path; Old Mill Road; PumpHouse Road; and Veteran's Road.	192
2	CHAPEL ARM: The town of Chapel Arm including A M Pretty's Road; Arch Path Road; Bridget's Lane; Charlie's Cove Road; Gran's Lane; Little Gut Road; Main Road (odd and even numbers 1 to 499); Mill Path Road; Old Cabot Highway; Piste aux Mere Road; Pondside Road; Southern Cove Road; and Woodpath Road.	351
3	NORMAN'S COVE-LONG COVE: The community of Normans Cove including Back Road; Cemetery Road; Garden Hill Road; Hilltop Lane; Main Street (even numbers 2 to 238, odd numbers 1 to 233); Norman's Cove Lane; Norman's Cove Lane Extension; Piercey's Lane; Riverside Drive; and Riverview Avenue (including Green Mountain Lodge, 43 Riverview Avenue); and Smith's Lane.	293
4	NORMAN'S COVE-LONG COVE: The community of Long Cove including Beach Road; Long Cove Subdivision; Long Rocks Road; Main Street (odd numbers 237 to 371, even numbers 240 to 364); Oceanview Drive; Upshall's Lane; and White's Lane.	226
5	THORNLEA: The community of Thornlea including Maggie's Hill; Main Road; Myrtle's Place; and Thorne's Road.	89
6	FAIRHAVEN: The community of Fairhaven including Fairhaven Access Road; Lew Jarvis's Hill; and Main Road.	74
7	BELLEVUE: The community of Bellevue including Big Pond Path; Birchen Hill Lane; Black Brook Road; Cabot Highway (Route 201); Kristen Eva Lane; Long Point Road; Lynch's Lane; Main road; Mark's Lane; Old Road; Pike's Lane; Pinsent Lane; Ralph's Lane; Rattles Road; Southern Point; and Tamarack Place.	179
8	CHANCE COVE: The Town of Chance Cove including Back Cove Road; Bayview Road; Bram's Lane; Crann Lane; Forest Avenue; Forest Road; Harbour View Heights; Hilltop Road; Hollett's Road; Jacob's Lane; Main Road; Rantem Road; Saltwater Lane; Seaview Lane; Smith's Lane; Smith's Road; and Warren's Lane.	211
9	LITTLE HARBOUR EAST (PLACENTIA BAY): The community of Little Harbour East (Placentia Bay) including Bayview Drive; Church Road; Kingwell Crescent; Main Road; and Rueben's Lane.	76
10	SOUTHERN HARBOUR: Centennial Drive; Marine Drive; and Marine Centre Road.	172
11	SOUTHERN HARBOUR: Bayview Drive; Centennial Hill; Hickey's Lane; Municipal Drive; Oceanview Drive; Parsons Road; Red Island Place; St. Joseph's Place; Valleyview Drive; and Whiffen's Road.	163
12	ARNOLD'S COVE and ARNOLD'S COVE STATION: Arnold's Cove: Bordeaux Drive; Carolyn Drive; Cemetery Road; Harbour View Avenue; Harbour View Avenue Extension; Haystack Avenue; Monkstown Road; Port Anne Heights; Spencer's Cove Road (including Golden Years Manor, 42 to 44 Spencer's Cove Road and Hilltop Manor, 96 Spencer's Cove Road); Whiffen Head Road; and Woody Island Drive. The Community of Arnold's Cove Station including Main Road.	297

	Total Number of Registered Electors in District: 9,674	
Poll	Boundary Descriptions	Registered Electors
13	ARNOLD'S COVE: Anderson Avenue; Church Road; High Liner Drive; Hollett Avenue; Kingwell Crescent; Main Road (including Killick Apartments, 268 Main Road); Peach Street; and Trowbridge Lane.	198
14	ARNOLD'S COVE: Adams Place; Bar Haven Heights; Harbour Buffett Road; Hynes Heights; Isle Valen Place; Merasheen Crescent; Slade's Lane; Tack's Beach Place; and Wareham Avenue.	245
15	COME BY CHANCE: The Town of Come By Chance including Alexander Gilbert Street; Coffen's Place; Cumby Road; Dan's Place; Lion's Place; Main Road; Refinery Road; Rose's Lane; and Shaheen Crescent.	165
16	SUNNYSIDE: The town of Sunnyside including Bennett's Hill; Foote Avenue; Goulding Avenue; Leander Place; Luther's Lane; Luther's Point; Main Street; Max's Lane; Mercer Street; Parson's Road; Path End; Post Office Road; School Lane; The Point; Thistle Street; and Tower Road.	308
17	GOOBIES: The community of Goobies including Green's Lane; Main Road (also known as Goobies North; Goobies South); Old Mill Road; and Tramway Cove Road.	98
18	NORTH HARBOUR (Placentia Bay): The community of North Harbour (Placentia Bay) including Brookside Lane; Gaze Point; Goose Cove Road; Hoben's Hill; Island Road; Main Road; Parsonage Road; Reid's Lane; The Point; and Woody Island Road.	146
19	GARDEN COVE: The community of Garden Cove including Church Road; Hollett's Road; Lockyer's Road; and Main Road.	74
20	SWIFT CURRENT: The community of Swift Current including Academy Hill; Black River; Darby's Cove Road; Highway 210 (that section of highway from Swift Current to Pipers Hole River Park including Brookside Lane and Rattlin' Brook Crescent); Hollett's Point; Maple Crescent; Memorial Lane; Old Church Road; Seaview Drive; Sharp's Lane; and Shoal Cove Heights.	179
21	MONKSTOWN: The community of Monkstown.	22
22	TERRENCEVILLE: Main Drive (even and odd numbers 2 to 687).	177
23	TERRENCEVILLE: Barasway Drive; Central Drive; East Side Drive; First Avenue; Ocean View Drive; Second Avenue; Third Avenue; and West Side Drive.	193
24	GRAND LE PIERRE: The Town of Grand Le Pierre including Cabot Road; Carson Avenue; Cemetery Road; Church Street; Grip Hill Road; Harbour View Drive; Kearley's Lane; Main Street; Newtown Road; and Thomas Street.	189
25	ENGLISH HARBOUR EAST: The Town of English Harbour East including Beaver Pond Road; Emberly's Lane; Joe's Hill; Main Street; Old Path; Old School Road; School Road; and Wharf Road.	113
26	BOAT HARBOUR WEST: The community of Boat Harbour West including Main Street.	136
27	PETITE FORTE: The community of Petite Forte including Main Road.	68
28	SOUTH EAST BIGHT: The community of South East Bight.	75

Total Number of Registered Electors in District: 9,674							
Poll	Boundary Descriptions	Registered Electors					
29	BROOKSIDE: The community of Brookside including Main Street.	54					
30	PARKERS COVE: The Town of Parkers Cove including Alex Murphy's Road; Church Road; Ed Synard's Road; Foote's Lane; Fred Synard's Road; Hayes Point; Jones Lane; M.G. Road; Main Road( with portions of the main road also known as Harbour Road and The Gut); New Branch Road; Oceanview Drive; Old Branch Road; Red Cove; and Synard's Lane.	238					
31	RUSHOON: The Town of Rushoon including Cliff Road; Main Road; Old Road; Playground Loop; Shop Lane; and Wharf Road.	221					
32	BAINE HARBOUR: The Town of Baine Harbour including Baine Harbour Road; Balsolm Place; Church Road; Hall Road; Hill Road; Main Road; and Slip Road.	106					
33	RED HARBOUR: The Town of Red Harbour including Access Road; Fireman's Lane; Main Road; Paddle's Lane; Senior's Road; Smith's Lane; and Wharf Road.	136					
34	SPANISH ROOM, JEAN DE BAIE and MARYSTOWN (MOORING COVE): The community of Spanish Room including Brake's Road; Cashel's Cove Road; Old Road North; Old Road South; Old South Road Extension; and Spanish Room Road (also known as Main Road). The community of Jean de Baie including Back Road; Coady's Lane; Community Center Road; Main Road; and Molloy's Lane. The community of Mooring Cove including Atlantic Street; Clam Pond Access Road; Foxhill Resovoir Access Road; John McCarthy's Road; McGettigan Boulevard (odd numbers 369 to 783, even numbers 370 to 782); Nolan's Road; and Power's Road.	353					
35	ROCK HARBOUR: The community of Rock Harbour.	37					
36	MARYSTOWN: Argyle Street; Baird Place; Bayview Street (East and West portions including Fitzpatricks and Dober Apartments); Butler's Road; Coady's Meadow; Dock Lane; Ducey's Lane; Ducey's Trailer Park; Lambe's Road; Max Shea's Road; Memorial Drive; Michael Ducy's Road; Sadie Ducy's Road; and Smith's Road.	217					
37	MARYSTOWN: Centennial Road; Forest Road (including Kinsmen Manor, 46 to 54 Forest Road); Harris Drive (odd numbers 1 to 41); Harris Drive Extension; Harris Drive Business Park Road; Park Road; Thompson Street; and Wilson Street.	242					
38	MARYSTOWN: Atlantic Crescent; Brenton Place; Fleming Place; Harris Drive (even numbers 2 to 124, odd numbers 45 to 123 including Brentwood Village, 85A Harris Drive); Smallwood Crescent; St. Mary's Road; and Track Road.	320					
39	MARYSTOWN: Baker Place; Baker's Cove Road; Bill Barry's Road; Columbia Drive; John Hannam's Road; McGettigan Boulevard (odd numbers 1 to 265, even numbers 2 to 168); Penney Street; Queen Street; School Road; Stapleton's Road; and Ville Marie Drive (even numbers 2 to 362, odd numbers 1 to 373 including Archies Apartments, 181 Ville Marie Drive).	232					
40	MARYSTOWN: Basin Crescent; Brake's Subdivision; Cyril Drake's Road; Drake's Road; Hannam Road; Harbourview Crescent; Lundrigan's Road; Maryanne Place; Mitchell's Road North; Mitchell's Road South; Pittman's Road; Powers Lane; and Ville Marie Drive (even numbers 364 to 582, odd numbers 375 to 579 including Harbour View Apartments, 577 Ville Marie Drive).	312					

Total number of Polling Divisions in District: 51

# Total Number of Registered Electors in District: 9,674

	Total Number of Registered Electors III District. 9,074	
Poll	Boundary Descriptions	Registered Electors
41	MARYSTOWN (CRESTON NORTH): Bill Hodder's Road; Bridget Place; Church Road; Collins' Road; Dick's Head Road; Dock Point Road; Isaac's Point Road; King's Road; Mayo's Lane; Northwest Road; Rogers' Road; Spruce Place; Spruce Hill Road (including Smiths Apartments, 4 Spruce Hill Road); and Ville Marie Drive (odd numbers 581 to 961, even numbers 584 to 958).	300
42	MARYSTOWN (CRESTON): Barter's Place; Birchy Island Road; Cleal's Road; Creston Boulevard (even numbers 140 to 342, odd numbers 151 to 391); Dodge's Road; Dunford Place; Elizabeth Street; Gifford's Road; Roger's Place; Sea Bonnie Place and Wiscombe's Road.	299
43	MARYSTOWN: Cheeke's Road; Clarke's Road; Creston Boulevard (odd numbers 1 to 149, even numbers 2 to 138); Gover's Road; Reddy's Road; Stacey's Road; Tolt Road; and Water Street West.	245
44	MARYSTOWN: Bellaventure Heights; Brennan's Road; Kelly's Road; Leteic's Road; Marine Drive (odd numbers 1 to 35, even numbers 2 to 122); Molloy's Lane; Narcissus Road; Old Mill Road; Spencer's Road; Water Street East; and William Drake's Road.	182
45	MARYSTOWN: Mount Vincent Crescent (including Marystown Retirement Centre, 66 Mount Vincent Crescent).	219
46	MARYSTOWN: Dunphy's Road; Hobey's Road; Isabella Street; Marine Drive (even numbers 124 to 264, odd numbers 125 to 247); Pidgeon's Road; and Reid Crescent.	244
47	MARYSTOWN (LITTLE BAY): Catherine Street; Dober's Lane; Dober's Road; Hanrahan's Road; Jim Farrell's Road; Kelly's Pond Road; Kilfoy's Road; Marine Drive (odd numbers 249 to 331, even numbers 266 to 350); Murphy's Hill; Murphy's Road; and Peter Murphy's Road.	169
48	MARYSTOWN (LITTLE BAY) and BEAU BOIS: Aloysius Farrell's Road; Fitzpatrick's Road; Hillview Heights; Hillview Road; Leo Power's Road; Main Street; Martin Farrell's Road; Rennie's Road; Walsh's Road; and Wilson's Lane. The community of Beau Bois.	188
49	MARYSTOWN (CRESTON): Bertha's Place; Greenwood Street; Greenwood Street Extension; Greenwood Street West; Henry Mayo's Road; John Street; and Samenea's Place.	192
50	MARYSTOWN (CRESTON): Brake's Place; Canning Road; Charlotte Avenue (including Ducet Apartments, 4 Charlotte Avenue); Charlotte Street; Doucette Place; Farewell's Road; Janie's Place; Kimberly Place; Levi's Road; Mayo's Road; Rebecca's Road; and Silver Maple Court.	166
51	MARYSTOWN (CRESTON): Chislett's Road; Creston Boulevard (even numbers 354 to 680, odd numbers 399 to 681); Crocker's Crescent; Crocker's Road; Crocker's Point Road; Dinah's Road; Dowden Place; Hollett's Road; Hollett's Road Extension; Legge's Road; Markland Road.	293

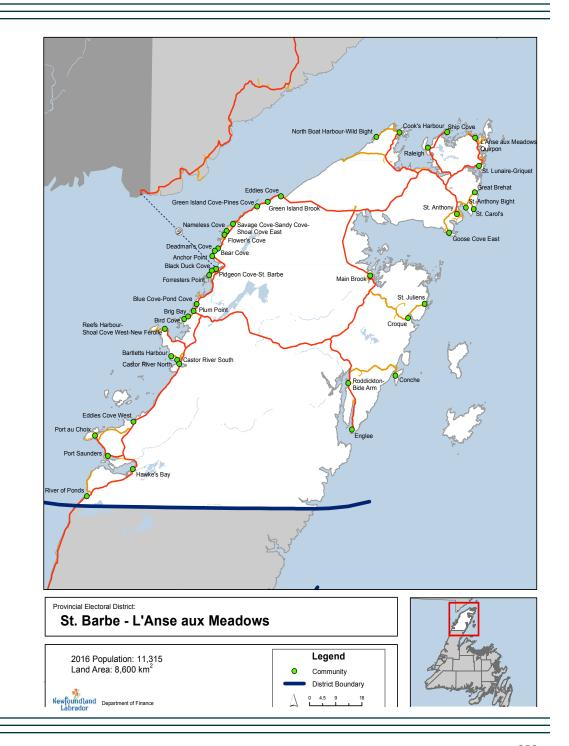
	ELECTORAL DISTRICT OF PLACENTIA WEST - BELLEVUE: OFFICIAL RESULTS											
No.	Poll	Eligible Vot	Ballots Counted									
		Revised 2021 List	Number of Swear Ins at the Polls	DAVIS, Carolyn A. NDP	DWYER, Jeff PC	SYNARD, Sam LIB	Rejected Ballots	Total Ballots				
1	Advance Poll	9,589	37	30	306	277	3	613				
2	Special Ballots	9,674	-	159	2,659	2,027	38	4,883				
				189	2,965	2,304	41	5,499				

	ELECTORAL DISTRICT OF PLACENITA WEST - BELLEVUE VOTER TURNOUT RESULTS											
No.	Polling Division	No. of Electors	Advance Polls	Special Ballot Round One	Special Ballot Round Two	Total Voted	Turnout (%)					
01	Placentia West - Bellevue	210	4	6	109	119	56.67%					
02	Placentia West - Bellevue	362	61	10	128	199	54.97%					
03	Placentia West - Bellevue	296	24	11	117	152	51.35%					
04	Placentia West - Bellevue	235	18	13	107	138	58.72%					
05	Placentia West - Bellevue	89	2	1	45	48	53.93%					
06	Placentia West - Bellevue	73	4	0	36	40	54.79%					
07	Placentia West - Bellevue	192	4	19	95	118	61.46%					
08	Placentia West - Bellevue	217	7	5	128	140	64.52%					
09	Placentia West - Bellevue	84	0	0	42	42	50.00%					
10	Placentia West - Bellevue	171	10	9	75	94	54.97%					
11	Placentia West - Bellevue	162	2	4	77	83	51.23%					
12	Placentia West - Bellevue	312	45	36	129	210	67.31%					
13	Placentia West - Bellevue	202	40	2	80	122	60.40%					
14	Placentia West - Bellevue	257	32	4	108	144	56.03%					
15	Placentia West - Bellevue	174	12	3	95	110	63.22%					
16	Placentia West - Bellevue	323	7	18	163	188	58.20%					
17	Placentia West - Bellevue	103	2	6	41	49	47.57%					
18	Placentia West - Bellevue	150	0	26	65	91	60.67%					
19	Placentia West - Bellevue	76	1	7	31	39	51.32%					
20	Placentia West - Bellevue	191	0	15	112	127	66.49%					
21	Placentia West - Bellevue	24	0	1	12	13	54.17%					
22	Placentia West - Bellevue	182	0	4	67	71	39.01%					
23	Placentia West - Bellevue	204	0	0	79	79	38.73%					
24	Placentia West - Bellevue	194	0	8	87	95	48.97%					
25	Placentia West - Bellevue	118	1	1	62	64	54.24%					
26	Placentia West - Bellevue	35	0	1	32	33	94.29%					

	ELECTORAL DISTRICT OF PLACENITA WEST - BELLEVUE VOTER TURNOUT RESULTS											
No.	Polling Division	No. of Electors	Advance Polls	Special Ballot Round One	Special Ballot Round Two	Total Voted	Turnout (%)					
27	Placentia West - Bellevue	70	0	1	45	46	65.71%					
28	Placentia West - Bellevue	81	0	1	46	47	58.02%					
29	Placentia West - Bellevue	54	0	3	28	31	57.41%					
30	Placentia West - Bellevue	357	7	25	177	209	58.54%					
31	Placentia West - Bellevue	222	3	10	115	128	57.66%					
32	Placentia West - Bellevue	106	4	13	61	78	73.58%					
33	Placentia West - Bellevue	142	2	5	68	75	52.82%					
34	Placentia West - Bellevue	386	31	73	168	272	70.47%					
35	Placentia West - Bellevue	37	2	1	23	26	70.27%					
36	Placentia West - Bellevue	221	22	57	58	137	61.99%					
37	Placentia West - Bellevue	251	22	37	88	147	58.57%					
38	Placentia West - Bellevue	333	14	44	98	156	46.85%					
39	Placentia West - Bellevue	236	19	66	75	160	67.80%					
40	Placentia West - Bellevue	321	30	46	123	199	61.99%					
41	Placentia West - Bellevue	328	31	58	109	198	60.37%					
42	Placentia West - Bellevue	308	24	47	106	177	57.47%					
43	Placentia West - Bellevue	254	12	56	69	137	53.94%					
44	Placentia West - Bellevue	193	23	35	70	128	66.32%					
45	Placentia West - Bellevue	223	7	76	38	121	54.26%					
46	Placentia West - Bellevue	245	19	30	74	123	50.20%					
47	Placentia West - Bellevue	168	11	32	70	113	67.26%					
48	Placentia West - Bellevue	199	2	26	113	141	70.85%					
49	Placentia West - Bellevue	198	28	33	61	122	61.62%					
50	Placentia West - Bellevue	179	12	35	66	113	63.13%					
51	Placentia West - Bellevue	304	14	37	87	138	45.39%					

POLLING DIVISION
RECAPITULATION OF VOTES
FOR THE ELECTORAL DISTRICT OF
ST. BARBE - L'ANSE AUX MEADOWS

February 13, 2021 Provincial General Election



# ELECTORAL DISTRICT OF ST. BARBE - L'ANSE AUX MEADOWS: SUMMARY OF POLLING DIVISIONS Total number of Polling Divisions in District: 44

	Total Number of Registered Electors in District: 9,078	
Poll	Boundary Descriptions	Registered Electors
1	STRAITSVIEW, HAY COVE, L'ANSE-AUX-MEADOWS, NODDY BAY and QUIRPON: The communities of Straitsview; Hay Cove; L'Anse-Aux-Meadows; Noddy Bay including Pete's Road and Quirpon including Boyce Robert's Avenue; Quirpon Road; and Southern Tickle Road.	228
2	ST. LUNAIRE-GRIQUET: The community of Griquet including Centennial Drive; Dark Tickle Junction; Deer View Drive; East Shore Drive; Evergreen Avenue; Fairview Road; Fish Brook Valley; Gunners Brook Road; Harbour View Drive; Hillgrade Drive; Island View Drive; Main Street; Newtown Road; Russell Brook Road; Shady Lane; Stoneville Lane; White Cape Avenue; and Wildwood Drive.	219
3	ST. LUNAIRE-GRIQUET: The community of St. Lunaire including Bayview Drive; Circular Road; Edgewood Lane; Grassy Lane; Hillview Heights; Lower Cove Road; Main Loop; Main Street (also known as Highway 436); Meadow Lane; Mountain Drive; Old Peat Road; Pier Drive; Pleasant Drive; Prospect Lane; Spruce Lane; Sugar Heights; and Sunset Drive.	241
4	SHIP COVE (Northern Peninsula) and CAPE ONION: The community of Ship Cove including Decker's Lane; Droke Road; Eldred Bessey's Road; Jenney's Lane; Main Street; Point Road; Ron Taylor's Road; and Taylor's Lane. The community of Cape Onion.	72
5	RALEIGH: The Town of Raleigh including Back Cove Road; C and D Taylor's Lane; Cape Road; Lodge Road; Loop Road; Main Road; Neck Road; Raleigh Road; School Road; Ship Cove Road; Smith's Lane; and Taylor's Lane.	146
6	ST. ANTHONY BIGHT, ST. CAROLS and GREAT BREHAT: The community of St. Anthony Bight including Bern Pilgrim's Road; Dean Patey's Road; Ern Patey's Road; Jim Pilgrim's Road; Lorne Pilgrim's Road; Main Road; Ralph Simm's Road; Tom Simm's Road; Wade Pilgrim's Road. The community of Great Brehat including Alex Noble's Road; Garland Hillier's Road; Jim Cull's Road; Main Road; and Wilf Cull's Road. The community of St. Carols.	231
7	ST. ANTHONY: Brunswick Road; Elm Road; Juniper Road; Locke's Cove Road; North Street (odd numbers 1 to 51); Short Street; and Willow Road.	184
8	ST. ANTHONY: Birch Road; Cabot Street; Cormack Street; East Street (odd numbers 1 to 77, even numbers 2 to 80); North Street (even numbers 2 to 80); and Oak Road.	212
9	ST. ANTHONY: Alder Road; Avalon Road; Boyd's Road; East Street (even numbers 172 to 294, odd numbers 227 to 327); English Drive; Essex Drive; Fennimore Road; Johnson's Road; Lamage Point Road; LeMaire Road; Murray's Road; Patey's Road; Richard's Road; Squires Avenue; St. Marguerite Road; and Theatre Road.	246
10	ST. ANTHONY: Barney Place; Bayview Road; East Street (odd numbers 79 to 225 and even numbers 82 to 170); Little Brehat Road; Snow's Road; Spruce Lane; Trawl Cove Road; and Water Street.	304
11	ST. ANTHONY: Barn Road; Carlson Drive; Elementary School Road; Goose Cove Road; Harbourview Road; Hospital Road; Husky Drive; Maraval Road; Marine Drive; McCado Drive; MCPL Kirk Noel Drive; Moores Drive; Old Peat Road; Ollerhead Road; Pike's Lane; Simms Lane; and West Street (Odd numbers 1 to 227, Even numbers 2 to 228 including Charles S. Curtis Memorial Hospital, 200 West Street and excluding Shirley's Haven Seniors Citizens Home, 148 West Street; John M. Gray Centre, 178 West Street; Old Hospital, 262-272 West Street; and Mack House 282-288 West Street.	284
12	ST. ANTHONY: Douglas Crescent (odd and even numbers 1 to 40 including Senior Cottages and McConnel Centre); Grenfell Crescent; High School Road; Starigan Hill; Tucker's Lane; and West Street (Numbers 148, 178 to 200, 262 to 272, and 282 to 288 including Shirley's Haven Seniors Citizens Home, 148 West Street; John M. Gray Centre, 178-200 West Street; Old Hospital, 262-272 West Street; and Mack House, 282-288 West Street).	234

## **ELECTORAL DISTRICT OF ST. BARBE - L'ANSE AUX MEADOWS: SUMMARY OF POLLING DIVISIONS** Total number of Polling Divisions in District: 44 Total Number of Registered Electors in District: 9,078 **Boundary Descriptions** Registered Electors ST. ANTHONY: American Drive; Balsam Drive; Cremaillere Road; Fishing Point Road; Gully Bank Road; Lodge Hill Place; Mountain Drive; North West Arm (Cabin Area); Pateyville Road; Penney Place; Sulley Road, and West Street (odd numbers 229 to 367, even numbers 278 to 390 excluding Mack 275 House, 282-288 West Street). GOOSE COVE EAST: The Town of Goose Cove East including: Circle Road; Fishot Drive; Harbourview Drive; Main Street; Main Road; Marsh Road; 168 Midway Avenue; and Seashore Road. COOK'S HARBOUR, WILD BIGHT, CAPE NORMAN, NORTH BOAT HARBOUR: The Town of Cook's Harbour including Back Cove Road; Bay View Road; Bedrock Lane; Cook's Lane; Hillcrest Avenue; Main Street; Ocean View Road; Pleasant Avenue; Rainbow Crescent; and Valley Road. The communities 157 of Wild Bight, Cape Norman, and North Boat Harbour. GREEN ISLAND BROOK, LOWER COVE (Northern Peninsula) and EDDIES COVE: The community of Green Island Brook including Diamond Road; Henry Hughes Road; Herb Diamond's Road; Levi Noseworthy's Road; Main Road; and Wharf Road. The community of Eddies Cove including Parrill's Road; 200 William's Road; and Will Coates Road. The community of Lower Cove. GREEN ISLAND COVE and PINES COVE: The community of Green Island Cove including 430 Highway (That portion extending through Green Island Cove); Bushy's Road; Elared McLean's Road; George Mitchelmore's Road; John Tom's Road; Main Road; Raymond McLean's Road; Willis Mitchel-184 more's Road; Winsor McLean's Road. The community of Pines Cove including Pines Cove Road; Ralph Crane's Road; and Stanley Hedge's Road. SANDY COVE (Northern Peninsula) and SHOAL COVE EAST: The town of Sandy Cove including Alvin White's Road; Cliff White's Road; Curling White's Road; Elared Cole's Road; George Will White's Road; Gerald Cole's Road; Harrison White Sr. Road; Harrison White Jr. Road; Henry White's Road; Highway 430 (that portion beginning in Sandy Cove, Northern Peninsula and extending east through Shoal Cove East); Howard White's Road; Jacob 174 White's Road; Minnie White's Road; Nelson White's Road; Tamsie White's Road; Trent White's Road; Warehouse Road; Wharf Road; Winston Cole's Road. The community of Shoal Cove East including Shoal Cove East Road. SAVAGE COVE: The community of Savage Cove including Albert Cole's Road; Clayton Way's Road; Don Way's Road; Earl Way's Road; Hodges Road; 163 Lloyd Cole's Crescent; Main Street; Matchim's Road; Noseworthy's Lane; Quinlan's Road; Scott Way's Road; Steven's Road; and Wharf Road. FLOWER'S COVE and NAMELESS COVE: The Town of Flower's Cove including Burkes Road; Canon Richards Road; Carnell's Lane; Cemetery Road; Cross Street; Gardners Lane; Genge Place; Grenfell Avenue; Hilltop Lane; Lawless's Road; Main Street; Norman's Place; Park Avenue; Rose's Hill; Seaside 277 Avenue; Smallwood Place; Viking Trail (including Ivy Durley Place and Richfell Place); Way's Street; Whalen's Lane. The community of Nameless Cove. DEADMAN'S COVE, SALMON ROCK and BEAR COVE (Northern Peninsula): The community of Deadman's Cove including Main Road. The community of Salmon Rock including Carl Gould's Road; Chamber's Road; Curtis Chamber's Road; Garfield Gould's Road; and Main Road. The community of Bear 101 Cove including Augus Gould's Road; Don Gould's Road; Main Road; Porter's Road; and Wharf Road. ANCHOR POINT: The Town of Anchor Point including Anchor Place; Beetle Lane; Center Road; Crescent Street; Genge Place; Loop Road; Main Street; 238 22 North Street; Oceanview Drive; South Street; Subdivision Road; Teacher's Lane; and Wizard Street.

### **ELECTORAL DISTRICT OF ST. BARBE - L'ANSE AUX MEADOWS: SUMMARY OF POLLING DIVISIONS** Total number of Polling Divisions in District: 44 Total Number of Registered Electors in District: 9,078 **Boundary Descriptions** Registered Electors BLACK DUCK COVE (Northern Peninsula), PIGEON COVE, AND ST. BARBE: The community of Black Duck Cove including Curtis Dredge Road; Jacob Dredge Road; Loop Road; and Post Office Road. The community of Pigeon Cove including Pigeon Cove Road. The Town of St. Barbe including Applin's 260 Road; Doyle's Road; Mary Toope's Road; and St. Barbe Ferry Road. 168 FORRESTERS POINT: The community of Forresters Point including Cat Road; Forresters Point Main Road; Loop Road; and Taylor's Road. POND COVE, BLUE COVE, PLUM POINT and BRIG BAY: The community of Pond Cove including Pond Cove Road. The community of Blue Cove including Carnell's Road; David Chamber's Road; Eastern Blue Cove Road; Garfield Chamber's Road; School Road; and Western Cove Road. The community of Plum Point including 430 Highway (That portion extending from its intersection with Highway 432 eastwards through Plum Point); Ben Coomb's Road; 269 Chesley Samson's Road; Coomb's Auto Body Road; Ethridge's Road; Howard Coomb's Road; Plum Point Wharf Road; and Roy Gibbons Drive. The community of Brig Bay including Brig Bay Road; Fish Plant Road; Hoddiniott's Road; Old School Road; Peter Samson's Road; and Sansford's Road. BIRD COVE: The Town of Bird Cove including Big Droke Drive; Birchwood Lane; Caines Lane; Circle Drive; Evergreen Lane; French Shore Drive; Gould's Lane; Long Pond Lane; Mahar's Lane; Maple Lane; Michael's Drive; Myer's Lane; Oceanview Lane; Parish Lane; Pondview Lane; Seaside Drive; and 157 Woody Hill Lane. CASTOR RIVER SOUTH and CASTOR RIVER NORTH: The community of Castor River South including Castor River South Local Road; Lawrence Rumbolt's Road; Ruban Gaulton's Road; and Wharf Road. The community of Castor River North including Abe Rumbolt's Road; Castor River North Local 240 Road; Pius Tatchell's Road; and Post Office Road. BARTLETT'S HARBOUR: The community of Bartlett's Harbour including Cemetery Road; Dorman Caine Road; Eugeen Plowman's Road; Gerald Caines 98 28 Road; Main Street; Myer's Road; Ron Myer's Road; and Wharf Road. EDDIES COVE WEST AND BARR'D HARBOUR: The community of Eddies Cove West including Eddies Cove West Local Road; Eymard Offrey's Road; Gal-39 liott's Road and Highway 430 (also known as Main Road). The community of Barr'd Harbour including Highway 430 (also known as Main Road). HAWKE'S BAY: The Town of Hawke's Bay including Alexander's Lane; Bayview Drive (also known as Back Road); Bowater Drive; Farm Road; Main 291 Street (also known as Route 430); Otter Pond Road; Perry's Lane; Playground Road; Torrent River Road; Valley Drive; and Valley Drive Extension. RIVER OF PONDS: The Town of River of Ponds including Beach Street; Branch Road; Church Street; First Street; Harpoon Road; Harpoon Road Exten-161 31 sion; High Street; High Street Extension; Main Road (also known as Route 430); Second Street; and Spirity Cove Road. PORT SAUNDERS: Biggin's Lane; Caines Road; Church Avenue; Church of England Road; Dobbin's Lane; Main Street; Marine Drive; Payne's Lane; Saun-225 32 ders Avenue: and Trailer Court Road. PORT SAUNDERS: Central Avenue; Coles Lane; Hamlyn's Road; Head Road; Hillside Avenue; Hospital Lane (including Northern Retirement Home, 1 Hospital Lane; and Rufus Guinchard Health Care Centre, 1 to 3 Hospital Lane); House's Lane; Lavers' Lane; Oceanview Drive; Route 430-28 (includ-287

ing St. Barbe Central Manor for Seniors, 160 Route 430-28); Ryan's Road; Seaview Avenue; Shoreline Avenue; Spruce Drive; Sunset Drive; Taylor's

Avenue; and Tuckamore Place.

## **ELECTORAL DISTRICT OF ST. BARBE - L'ANSE AUX MEADOWS: SUMMARY OF POLLING DIVISIONS** Total number of Polling Divisions in District: 44 Total Number of Registered Electors in District: 9,078 **Boundary Descriptions** Registered Electors PORT AU CHOIX: Atkin's Drive; Beothuck Drive; Billard's Lane; Bromley Drive; Bromley Drive Extension; Brookside Avenue; Carty Place; Dorset Drive; Elizabeth Square; Fairview Avenue; Farwell Drive; Harbourview Drive; Lavers' Drive; Park Street; Point Riche Road; Spruce Road; Summit Lane; Trailer 283 Court Road; and Winterhouse Road. PORT AU CHOIX: Back Arm Road; Burnt Marsh Road; Catoche Place; Dobbin's Lane; Fisher's Street; Forest Road; Gaslard's Lane; Gould's Lane; Kelly's Lane; Murphy's Drive; Northcott's Lane; Old Eddies Cove Road; Philip Drive; Plowman's Field; Ridge Road; Route 430-28; Rue Belanger; Rumbolt's 255 Field; Shoreline Road; Spence's Lane; and Woodland Road. SHOAL COVE WEST, REEFS HARBOUR and NEW FEROLLE: The community of Shoal Cove West including Back Road; George Baines Road; Israel Coombs Road; Reef's Harbour Road; Royal Applin's Road; Ryland Road; Tim Applin's Road; and Tom Barnes Road. The community of Reefs Harbour including 199 School Road; and White's Road. The community of New Ferolle including Ferolle Harbour; Ferolle Point; Hughes Road; Jim Doyles Road; John Hynes Road; and Raymond Hynes Road. MAIN BROOK and BURNT POINT (Northern Peninsula): The Town of Main Brook including; Cemetary Road; D.O.T. Road; Eighteen Road; Florence Avenue; Main Street; Ollerhead's Avenue; Park Avenue; Pilgrim's Avenue; Tickle Lane; Town Avenue; Water Street; and William's Avenue. The com-222 munity of Burnt Point including Bowater Drive; Government Wharf Road; and Southwest Pond Road. CROQUE and ST. JULIENS: The community of Croque including Flynn's Road; Stage Road; and Wharf Road. The community of St. Juliens including 56 Plant Road. CONCHE: The Town of Conche including Bernies Lane; Casey's Lane; Chaytors Lane; Church Lane; Crouse Drive; Dowers Lane; Foley's Avenue; Harbour

RODDICKTON-BIDE ARM: Roddickton: Balsam Avenue; Circular Road; Dawes Lane; Decker Lane; Grenfell Place; Harbour Drive (even numbers 2 to 28, odd numbers 1 to 25 including Roddickton House, 1 to 3 Harbour Drive); Humby's Road; Major's Street; Norman's Lane; Pollard's Road; Reids Lane;

RODDICKTON-BIDE ARM: Roddickton: Bayview Road; Brookside Drive; Church Road; Cloud Drive; Collegiate Drive; Frank's Road; Harbour Drive (even

ENGLEE: Canning's Heights; Darius Street; Dorset Drive; Fillier's Road; French Isle Road; French's Lane; Gillard Place; Hillview Road; Hiscock's Lane;

ENGLEE: Barrick's Hill; Batteau Cove Road; Bayview Court; Bayview Heights; Hancock's Lane; Heights Cove Road; Hillside Avenue; and Marine Side

numbers 30 to 58, odd numbers 27 to 51); Harbour Drive Extension; Hilltop Crescent; Marine Drive; and Old Mill Road.

Main Street: Manuse Road: McDonald Drive: Newman's Lane: Philips Drive: Shoe Pond Court: and White's Road.

RODDICKTON-BIDE ARM: The community of Bide Arm including Lower Road; Main Road; and Route 433.

Drive.

Drive; Island View Drive; Martingue Drive; Simmonds Hill; and Stage Cove Road.

Tiggie's Lane; and Weir's Avenue (formerly known as Central Avenue).

140

331

286

144

259

	ELECTORAL DISTRICT OF ST. BARBE - L'ANSE AUX MEADOWS: OFFICIAL RESULTS												
No.	Poll Eligible Voters Ballots Counted												
		Revised 2021 List	Number of Swear Ins at the Polls	FITZGERALD, Sheila PC	HOWELL, Krista Lynn LIB	McCLUSKY, John NDP	MITCHELMORE, Ford N-A	Rejected Ballots	Total Ballots				
1	Advance Poll	9,004	0	290	363	6	3	0	662				
2	Special Ballots	9,078	-	1,869	2,012	32	67	15	3,995				
				2,159	2,375	38	70	15	4,657				

# **ELECTORAL DISTRICT OF ST. BARBE - L'ANSE AUX MEADOWS VOTER TURNOUT RESULTS**

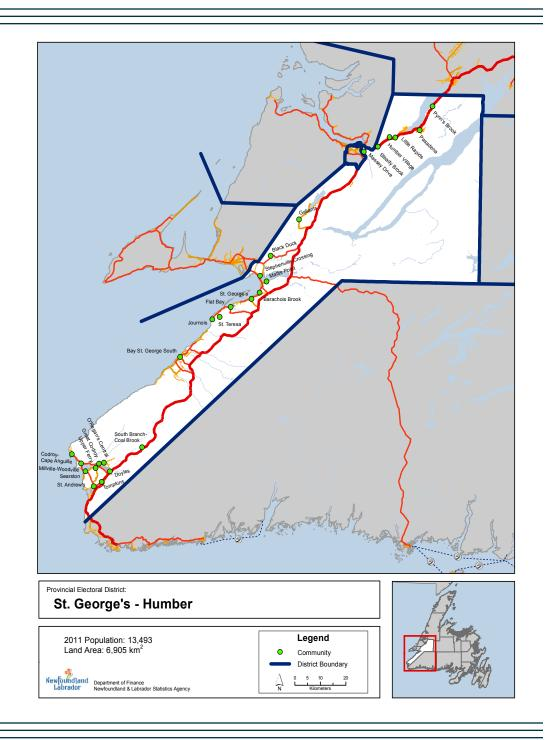
No.	Polling Division	No. of Electors	Advance Polls	Special Ballot Round One	Special Ballot Round Two	Total Voted	Turnout (%)
01	St. Barbe - L'Anse aux Meadows	228	3	14	106	123	53.95%
02	St. Barbe - L'Anse aux Meadows	218	3	13	104	120	55.05%
03	St. Barbe - L'Anse aux Meadows	249	5	14	99	118	47.39%
04	St. Barbe - L'Anse aux Meadows	72	0	0	27	27	37.50%
05	St. Barbe - L'Anse aux Meadows	153	4	3	60	67	43.79%
06	St. Barbe - L'Anse aux Meadows	240	9	9	97	115	47.92%
07	St. Barbe - L'Anse aux Meadows	188	35	33	51	119	63.30%
08	St. Barbe - L'Anse aux Meadows	216	27	37	75	139	64.35%
09	St. Barbe - L'Anse aux Meadows	251	39	33	53	125	49.80%
10	St. Barbe - L'Anse aux Meadows	317	58	31	77	166	52.37%
11	St. Barbe - L'Anse aux Meadows	304	57	31	98	186	61.18%
12	St. Barbe - L'Anse aux Meadows	231	15	81	28	124	53.68%
13	St. Barbe - L'Anse aux Meadows	286	51	35	80	166	58.04%
14	St. Barbe - L'Anse aux Meadows	166	3	2	87	92	55.42%
15	St. Barbe - L'Anse aux Meadows	158	0	6	65	71	44.94%
16	St. Barbe - L'Anse aux Meadows	204	7	7	94	108	52.94%
17	St. Barbe - L'Anse aux Meadows	190	5	6	68	79	41.58%
18	St. Barbe - L'Anse aux Meadows	179	6	1	70	77	43.02%
19	St. Barbe - L'Anse aux Meadows	160	1	1	84	86	53.75%
20	St. Barbe - L'Anse aux Meadows	296	1	33	108	142	47.97%
21	St. Barbe - L'Anse aux Meadows	94	2	2	44	48	51.06%
22	St. Barbe - L'Anse aux Meadows	245	11	1	115	127	51.84%
23	St. Barbe - L'Anse aux Meadows	276	32	6	128	166	60.14%
24	St. Barbe - L'Anse aux Meadows	175	43	2	66	111	63.43%
25	St. Barbe - L'Anse aux Meadows	281	22	11	163	196	69.75%
26	St. Barbe - L'Anse aux Meadows	163	7	4	83	94	57.67%

# **ELECTORAL DISTRICT OF ST. BARBE - L'ANSE AUX MEADOWS VOTER TURNOUT RESULTS**

No.	Polling Division	No. of Electors	Advance Polls	Special Ballot Round One	Special Ballot Round Two	Total Voted	Turnout (%)
27	St. Barbe - L'Anse aux Meadows	243	0	2	82	84	34.57%
28	St. Barbe - L'Anse aux Meadows	107	1	1	43	45	42.06%
29	St. Barbe - L'Anse aux Meadows	39	0	1	13	14	35.90%
30	St. Barbe - L'Anse aux Meadows	318	3	10	157	170	53.46%
31	St. Barbe - L'Anse aux Meadows	168	4	4	88	96	57.14%
32	St. Barbe - L'Anse aux Meadows	234	42	8	68	118	50.43%
33	St. Barbe - L'Anse aux Meadows	297	38	35	89	162	54.55%
34	St. Barbe - L'Anse aux Meadows	296	10	16	121	147	49.66%
35	St. Barbe - L'Anse aux Meadows	265	18	8	127	153	57.74%
36	St. Barbe - L'Anse aux Meadows	206	0	2	89	91	44.17%
37	St. Barbe - L'Anse aux Meadows	225	2	6	145	153	68.00%
38	St. Barbe - L'Anse aux Meadows	60	0	0	35	35	58.33%
39	St. Barbe - L'Anse aux Meadows	147	1	3	71	75	51.02%
40	St. Barbe - L'Anse aux Meadows	334	47	17	147	211	63.17%
41	St. Barbe - L'Anse aux Meadows	302	37	11	114	162	53.64%
42	St. Barbe - L'Anse aux Meadows	149	9	5	59	73	48.99%
43	St. Barbe - L'Anse aux Meadows	263	3	6	119	128	48.67%
44	St. Barbe - L'Anse aux Meadows	170	1	0	52	53	31.18%

POLLING DIVISION
RECAPITULATION OF VOTES
FOR THE ELECTORAL DISTRICT OF
ST. GEORGE'S - HUMBER

February 13, 2021 Provincial General Election



# **ELECTORAL DISTRICT OF ST. GEORGE'S - HUMBER: SUMMARY OF POLLING DIVISIONS** Total number of Polling Divisions in District: 37 Total Number of Registered Electors in District: 9,545 **Boundary Descriptions** Registered Electors PASADENA: Atkinson Drive; Bishop's Avenue; Clarke Drive; Glendale Avenue; Haines Place; Harvey Wight Crescent; Hillier Drive; Martin Drive; Penney Drive; Pine Avenue; Rose Drive; Rouken Glen; Wagg Place; Walsh's Avenue; Warren Drive; Whelan Drive; Whiffin Drive; Wildwood Place; Willow 389 Drive; Woodly Drive; Wright's Crescent. PASADENA: Carroll Avenue; Castlewood Drive; Foote Street; French Street; Midland Row; Moulton Street; and White's Avenue. 407 PASADENA: Birchview Drive; Hodder Drive; and Spruce Street. 234 279 PASADENA: Aspen Avenue; Bonnell Drive; Cedar Drive; Elmwood Crescent; Ross Avenue; Tamarack Avenue; Tenth Avenue; and Thistle Avenue. PASADENA: Dawson Drive; Earle Drive; Eighth Avenue; and Sixth Avenue. 249 PASADENA, PYNN'S BROOK, and LITTLE HARBOUR (Deer Lake): Pasadena: Antle Drive; Bonia Avenue; Eastern Brook Road; Fourth Avenue; King Street; Lakeshore Drive Extension; Main Street (Even numbers greater than 60, odd numbers greater than 97, the north side of Main Street, from the intersection with Blue Gulch Brook to its intersection with the Trans-Canada Highway, including Sunset Village, 84 Main Street); Pelley's Crescent; Sandy 344 Cove Street B; and Tipping Drive. The community of Pynn's Brook. The community of Little Harbour including International Drive; and Trans-Canada Highway. PASADENA: Church Street; Fifth Avenue; Ninth Avenue; Seventh Avenue; Third Avenue; Watton's Grove; and Wellsdale Avenue. 212 PASADENA: Adam Crescent; Bennett Drive; Berkshire Avenue; Brook Side; Carter Avenue; Chestnut Drive; Columbus Way; Dawe Place; Fern Place; 291 Forest Road; Hillview Avenue; Major's Lane; Maple Place; McLeod's Lane; Second Avenue; and Skinner Drive (Formerly known as Bowater Drive). PASADENA: Berkshire Road; Boom Siding (Civic numbers 1 to 23); Bowater Boulevard; Circular Road; First Avenue; Glide Path; Lakeshore Drive; Lakeview Drive; Lakewood Drive; Main Street (Even numbers 2 to 60, odd numbers 1 to 97, the north side of Main Street, from the intersection with Ride-263 out's Lane to the intersection with Blue Gulch Brook); Rideout's Lane; Ryan's Road; Ryan's Road Extension; South Brook Drive; and Westhaven Drive. LITTLE RAPIDS and HUMBER VILLAGE: The community of Little Rapids including Alenby Place; Bonnell Drive; Boom Siding (Civic numbers 24 and higher); Brake's Lane; Cherry Hill; Country Lane; Elizabeth Drive; Farmview Lane; Hammond Lane; Hammond Lane Extension; Johnson's Drive; Ledingham Drive; Marble Drive Extension; Mountainview Drive; Robert's Drive; Strawberry Loop; and Humber Valley Resort which includes Alder Place; Babbling Brook Lane; Beach Place; Birch Grove, Boom Close; Brook Close; Caribou Place; Clubhouse Hill; Creek Grove; Eagle Place; Hillside Drive; Juniper 406

Grove; Lake Close; Lakeside Drive; Lakeview Drive; Little North Drive; Moose Lane; Pine Loop; Poplar Place; Ridgeview Drive; River Grove; Riverside Drive; Shoreline Drive; Spruce Grove; Valley Drive; and Weldon Place. The Community of Humber Village including Aspen Street, Balsam Street, Birch Street, Cherry Lane, Maple Street, Marble View Estates; Pine Street, Sharpe's Farm Road; Spruce Drive; Tamarack Street; and Witch Hazel Place.

### **ELECTORAL DISTRICT OF ST. GEORGE'S - HUMBER: SUMMARY OF POLLING DIVISIONS** Total number of Polling Divisions in District: 37 Total Number of Registered Electors in District: 9,545 **Boundary Descriptions** Registered Electors STEADY BROOK: The Town of Steady Brook including Birch Place; Coles Avenue; Dogwood Drive; Dominion Drive; Falls Avenue; Forest Drive; Keough's Lane; Marble Drive; Mountainvale Park; Musgrave Drive; Thistle Drive (Including Marblewood Village Resort); Trans-Canada Highway; Up River Road; 304 11 Willow Avenue; Wilton Street; and Woodland Place. MASSEY DRIVE: Albert Street; Benjamin Drive; Hanlon Drive; Lakeview Road; Link Pond Drive; Mountain View Road; Randell Drive; Samuel Crescent; 376 12 Sunset Boulevard; and Warren Drive. MASSEY DRIVE: Country Lane; Harvey's Road; Keith Street; Massey Drive (Even numbers 2 to 86, odd numbers 1 to 199); Miller Crescent; and Prince 396 13 Charles Road. MASSEY DRIVE, PINCHGUT LAKE and BLUE POND PARK: Massey Drive: Bellwood Drive; Dove Crescent; Lady Diana Crescent (South side of the Trans-Canada Highway from Pinchgut Lake to Blue Pond Park); Massey Drive (Even numbers 90 to 194); and Targett Drive. The community of Pinchgut Lake. 331 The community of Blue Pond Park. GALLANTS, SPRUCE BROOK and GEORGE'S LAKE: The Town of Gallants including Farm Road; and Main Road. The community of Spruce Brook. The 63 community of George's Lake including Beaver Bank Road; Beaver Pond Road; Coleman's Cove Road; and Lakeview Drive. BLACK DUCK SIDING: The community of Black Duck Siding including Route 460. 70 STEPHENVILLE CROSSING: Bennett Drive: Brook Street: Brookside Drive: Brookside Drive Extension: Cherrywood Drive: and Terra Nova Loop. 262 17 STEPHENVILLE CROSSING: Bayview Avenue; Church Street; Crescent Street; Lucas Drive; Maple Street; Ocean Drive; Old Cove Loop; Old Cove Loop Extension; Ridgewood Drive; Seal Cove Road (Including Senior's Cottages, 1 Seal Cove Road; and Bay St. George Long Term Care Center, 1 to 13 Seal 315 18 Cove Road); Spruce Lane; and Summit Drive. STEPHENVILLE CROSSING: Alexander Drive; Barter's Lane; Brake Street; Brumsey's Lane; Courtland Drive; Dwyer Drive; Elizabeth Avenue; Forest Drive; Forest Hill Lane; Gale Drive; Highland Drive; Hillview Avenue; Hogan's Crescent; Hospital Road; Hydes Lane; Midland Drive; Mountain View 308

Road; Oakland Drive; Old Shore Lane; Payne's Lane; Pelley's Brook Lane; Russells Lane; South Street; Valley Road; Walsh's Lane; and Willie's Hill.

STEPHENVILLE CROSSING: Beach Street; Downeys Lane; Hawkins Lane; Ingram Lane; Legion Road; Lilly Lane; Main Street (Including Emile Benoit House, 78 Main Street and Emile Benoit Cottages, 82 Main Street); Pieroway Lane; Queen Street; Queen Street Extension; Rosedale Drive; Rothesay

STEPHENVILLE CROSSING and MATTIS POINT: Stephenville Crossing including Critchley's Island; Grove Street; Island View Drive; Lakeshore Drive; Park

ST. GEORGE'S: Abbott's Lane; Alder Place; Barachois Drive; Brookside Lane; Chestnut Street; Colson Crescent; Diamond Court; Farm Road; Fillatre's Lane; Flat Bay River Road; Flat Bay Brook Road; Forest Drive; Harview's Lane; Harview's Lane Extension; Mercer's Lane; Mission Cross Road; Muise's

Street; Pleasant Street; Station Road; Water Street; West Street; and Youngs Lane. The community of Mattis Point.

Lane; Old Mill Road; Path End Road; Pellys Lane; Shore Lane; Steel Mountain Road; Sullivan's Lane; and Woodland Drive.

Place; Webb's Field; Wells Avenue; and Westland Drive.

BARACHOIS BROOK: The community of Barachois Brook.

21

22

292

269

103

### **ELECTORAL DISTRICT OF ST. GEORGE'S - HUMBER: SUMMARY OF POLLING DIVISIONS** Total number of Polling Divisions in District: 37 Total Number of Registered Electors in District: 9,545 **Boundary Descriptions** Registered Electors ST. GEORGE'S: Alexander's Lane; Bayview Avenue; Beach Lane; Blanchards Lane; Boyd's Lane; Brakes Road; Butts Lane; Church Street; Court House Road; Goodyears Lane; Goodyears Lane Extension; Hayes Lane; Hillside Lane; Hudson's Lane; Lee's Road; Legges Road; Main Street (Odd and even numbers 441 to 724); Marine Drive; Messervey's Road; Moonlight Drive; Morris Lane; O'Quinns Lane; Parsons Lane; Pieroway Place; Pitt Road; 294 Ralph's Lane; School Road; Shallop Cove Brook; Siding Road; Station Road; Sunset Drive; Swyer's Place; White House Road; White's Lane; and Youngs Lane. ST. GEORGE'S: Main Street (Odd and even numbers 1 to 440). 237 26 FLAT BAY, ST. TERESA and JOURNOIS BROOK: The community of Flat Bay. The community of St. Teresa. The community of Journois Brook. 304 ROBINSONS AND CARTYVILLE: The community of Robinsons including Highway 1; Robinsons Road; and Crosswinds Seniors Resort, 303A Station Road. 27 238 The community of Cartyville including Main Street. HEATHERTON: The community of Heatherton including Main Road (Also known as Highway 404); and Station Road. 154 28 MCKAY'S: The community of McKay's including Brook Road; Fox Head Road; Main Road; and Sam's Road. 114 JEFFREY'S: The community of Jeffrey's including Fortune's Road; Jeffrey's By Road; Main Road (Also known as Highway 404). 134 ST. DAVID'S, MAIDSTONE, ST. FINTAN'S, LOCH LEVEN, and CODROY POND: The community of St. David's including Beach Road; Maidstone Road; Main Road; Taylor's Road; and Winterhouse Road. The community of Maidstone. The community of St. Fintan's. The community of Loch Leven. The com-277 munity of Codroy Pond including Highway 405. HIGHLANDS: The community of Highlands. 55 32 SOUTH BRANCH AND COAL BROOK: The community of South Branch. The community of Coal Brook. 195 33 DOYLES, BENOIT'S SIDING and UPPER FERRY: The community of Doyles. The Community of Benoit's Siding. The community of Upper Ferry. 243 MILLVILLE, GREAT CODROY, SEARSTON and O'REGAN'S: The community of Millville. The community of Great Codroy. The community of Searston. The 296 35 community of O'Regan's. CODROY, CAPE ANGUILLE AND WOODVILLE: The community of Codroy (Including Oceanside Home Care, Codroy). The community of Cape Anguille. 289 The community of Woodville. ST. ANDREWS, LOCH LOMOND, TOMPKINS, MCDOUGALS, and RED ROCKS: The community of St. Andrews including Radio Range Road. The community of Loch Lomond. The community of Tompkins including Manuel Road (Cabin area located off the Trans-Canada Highway, south of the community 242 of Tompkins). The community of McDougals (Cabin area) including Barry's Road; and Shoal Point Road. The community of Red Rocks.

	ELECTORAL DISTRICT OF ST. GEORGE'S - HUMBER: OFFICIAL RESULTS												
No.	o. Poll Eligible Voters			Ballots Counted									
		Revised 2021 List	Number of Swear Ins at the Polls	BISHOP, Gary W. PC	REID, Scott LIB	SAMMS, Melissa Lindsey NDP	SNOOK, Shane NL ALL	Rejected Ballots	Total Ballots				
1	Advance Poll	9,483	60	228	489	38	11	0	766				
2	Special Ballots	9,545	-	1,246	1,931	153	38	37	3,405				
				1,474	2,420	191	49	37	4,171				

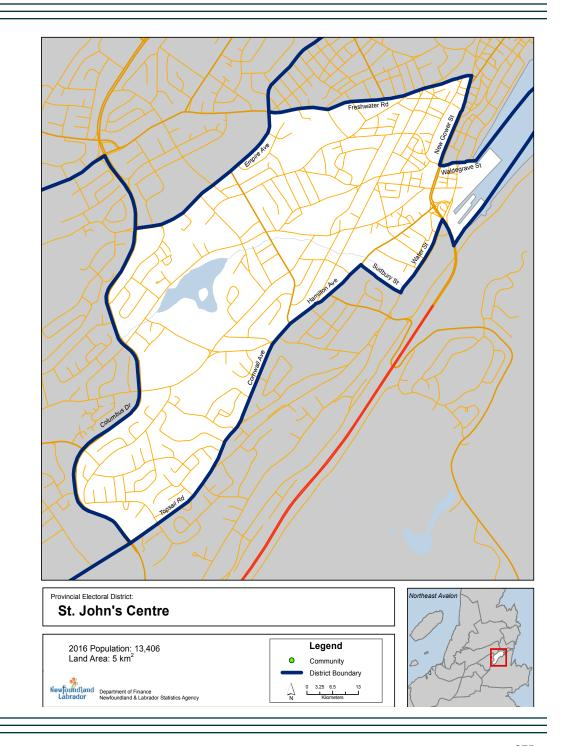
# **ELECTORAL DISTRICT OF ST. GEORGE'S - HUMBER VOTER TURNOUT RESULTS**

No.	Polling Division	No. of Electors	Advance Polls	Special Ballot Round One	Special Ballot Round Two	Total Voted	Turnout (%)
01	St. George's - Humber	418	63	35	162	260	62.20%
02	St. George's - Humber	440	54	39	179	272	61.82%
03	St. George's - Humber	243	37	18	97	152	62.55%
04	St. George's - Humber	286	36	22	101	159	55.59%
05	St. George's - Humber	254	37	22	79	138	54.33%
06	St. George's - Humber	364	60	25	133	218	59.89%
07	St. George's - Humber	220	22	22	77	121	55.00%
08	St. George's - Humber	309	32	33	104	169	54.69%
09	St. George's - Humber	283	38	19	111	168	59.36%
10	St. George's - Humber	441	15	34	185	234	53.06%
11	St. George's - Humber	317	2	10	155	167	52.68%
12	St. George's - Humber	397	44	27	112	183	46.10%
13	St. George's - Humber	406	64	19	120	203	50.00%
14	St. George's - Humber	345	45	12	98	155	44.93%
15	St. George's - Humber	81	4	11	32	47	58.02%
16	St. George's - Humber	74	0	0	22	22	29.73%
17	St. George's - Humber	262	5	6	59	70	26.72%
18	St. George's - Humber	320	2	47	65	114	35.63%
19	St. George's - Humber	314	7	12	88	107	34.08%
20	St. George's - Humber	296	6	15	70	91	30.74%
21	St. George's - Humber	271	4	2	58	64	23.62%
22	St. George's - Humber	105	0	0	31	31	29.52%
23	St. George's - Humber	319	20	15	87	122	38.24%
24	St. George's - Humber	308	23	11	97	131	42.53%
25	St. George's - Humber	245	27	4	61	92	37.55%

### **ELECTORAL DISTRICT OF ST. GEORGE'S - HUMBER VOTER TURNOUT RESULTS** Advance No. of Special Ballot Special Ballot Polling Division Turnout (%) No. Total Voted Electors Polls Round One Round Two St. George's - Humber 13.77% St. George's - Humber 49.60% St. George's - Humber 31.01% St. George's - Humber 35.25% St. George's - Humber 53.28% St. George's - Humber 45.52% St. George's - Humber 59.70% 36.04% St. George's - Humber St. George's - Humber 39.85% St. George's - Humber 37.81% St. George's - Humber 39.67% St. George's - Humber 37.39%

POLLING DIVISION
RECAPITULATION OF VOTES
FOR THE ELECTORAL DISTRICT OF
ST. JOHN'S CENTRE

February 13, 2021 Provincial General Election



## **ELECTORAL DISTRICT OF ST. JOHN'S CENTRE: SUMMARY OF POLLING DIVISIONS** Total number of Polling Divisions in District: 32 Total Number of Registered Electors in District: 9,864 **Boundary Descriptions** Registered Electors ST. JOHN'S: Barter's Hill; Barter's Hill Place; Brazil Street (Even and odd numbers 38 to 98, including Cabot Apartments, 91 Brazil Street); Cabot Street (Even numbers 100 to 112, odd numbers 103 to 135, from Barter's Hill to Barter's Hill Place); Cameron Court; Central Street (Even numbers 2 to 32, 286 the north side of Central Street from Barter's Hill to Barter's Hill Place); Clifford Street; Flower Hill; McFarlane Street; Stephen Place. ST. JOHN'S: Cabot Street (Even numbers 40 to 96, odd numbers 41 to 99 from Lime Street to Barter's Hill); Carter's Hill Place (Including Choices for Youth Home, 16 Carter's Hill Place); Goodview Street; LeMarchant Road (Odd numbers 1 to 147, including McKinlay Apartments, 49 LeMarchant 303 Road); Lime Street; Livingstone Street (Odd numbers 67 to 131, even numbers 74 to 132 from Carter's Hill to Barter's Hill Place); New Gower Street (Even numbers 8 to 100, from the intersections of Queens Road to Barter's Hill); and Queen's Road (Number 160, Sebastian Court). ST. JOHN'S: Allan Square; Balsam Street; Cabot Street (Even and odd numbers 2 to 39, from Carter's Hill to Lime Street); Carter's Hill; Cookstown Road (Even numbers 4 to 8, odd numbers 9, 11, 17 and 19, from Carter's Hill to LeMarchant Road); Fahey's Row; Livingstone Street (Odd numbers 1 to 65, 391 even numbers 2 to 72); Long's Hill (Odd numbers 5 to 111); Long Street; Murray Street; Queen's Road (Even numbers 82 to 158, from the intersections of Carters Hill to Long's Hill); Saunders Place; Tessier Place; and Young Street. ST. JOHN'S: Adams Avenue; Boncloddy Street; Cookstown Road (Odd numbers 27 to 55, even numbers 22 to 48, the portion of Cookstown Road from LeMarchant Road to Penneywell Road); Freshwater Road (Odd numbers 1 to 203, the south side of Freshwater Road from the intersections Carter's 348 Hill to Empire Avenue); Keane Place (Including Keane Place Apartments, 50 Keane Place; and Keane Manor, 22 Keane Place); LeMarchant Road (Even numbers 2 to 10, the north side of LeMarchant Road from Cookstown Road to Parade Street); and Linscott Street (Even numbers 4 to 20). ST. JOHN'S: Army Street; Brigade Street; Buckmaster's Circle; Navy Street; Raleigh Street; and Ricketts Road (Odd numbers 15 to 119, even numbers 336 112 to 134). ST. JOHN'S: Fitzpatrick Avenue; Franklyn Avenue; Gear Street; LeMarchant Road (Even numbers 20 to 154, including Katherine House, 90 LeMarchant 347 Road; Collegian Condos, 130 LeMarchant Road; and St. Clare's Mercy Hospital, 154 LeMarchant Road); Prince of Wales Street; and Rockcrest Court. ST. JOHN'S: Casey Street; Charlton Street; Dunford Street; Gilbert Street (Odd numbers 1 to 35, even numbers 2 to 24); LeMarchant Road (Odd numbers 1 to 35, even numbers 2 to 24); LeMarchant Road (Odd numbers 1 to 35, even numbers 2 to 24); LeMarchant Road (Odd numbers 1 to 35, even numbers 2 to 24); LeMarchant Road (Odd numbers 1 to 35, even numbers 2 to 24); LeMarchant Road (Odd numbers 1 to 35, even numbers 2 to 24); LeMarchant Road (Odd nu 239 bers 151 to 157, the south side of LeMarchant Road from Springdale Street to Casey Street); and Monroe Street. ST. JOHN'S: Albro Lane; Bradbury Place; Buchanan Street; Coronation Street; George Street West; Gilbert Street (Even numbers 30 to 52, odd numbers 41 to 57); Hollett Place; Hutchings Lane; John Street; New Gower Street (Odd numbers 159 to 217, from the intersections of Barter's Hill to Springdale Street); Patrick Street (Even and odd numbers 144 to 188, including Hillshire Manor, 153 Patrick Street); Prince Street; Springdale Place; 294 Springdale Street (Even and odd numbers 12 to 27); Springdale Street (Odd and even numbers 43 to 121); Steers Cove (West side of Steers Cove); Waldegrave Street (West side of Waldergrave Street); and Water Street (Odd number 385, even numbers 386 to 430, from the intersections of Waldegrave Street and Harbour Drive to Springdale Street).

ST. JOHN'S: Atlantic Avenue; Monk Lane; Patrick Street (Even and odd numbers 92 to 142); Pleasant Street; and Power Street.

## **ELECTORAL DISTRICT OF ST. JOHN'S CENTRE: SUMMARY OF POLLING DIVISIONS** Total number of Polling Divisions in District: 32 Total Number of Registered Electors in District: 9,864 **Boundary Descriptions** Registered Electors ST. JOHN'S: Alexander Street (Even numbers 2 to 92); Brennan Street; Brine Street; Carnell Street; Convent Square (Including St. Patrick's Convent, 15 Convent Square and Riverhead Towers, 30 Hamilton Avenue); Deanery Avenue; Hamilton Avenue (From Job Street to Water Street); Hutchings Street; Job Street; Larkin's Square; Murphy's Square; New Gower Street (Even numbers 222 to 234, odd numbers 219 to 241, both sides of New Gower 332 Street from Springdale Street to Pitts Memorial Drive); Patrick Street (Odd and even numbers 5 to 83); Plank Road; and Water Street (Even numbers 436 to 610, from the intersections of Springdale Street to Sudbury Street). ST. JOHN'S: Alexander Street (Odd numbers 1 to 79, including Victoria Manor, 61 Alexander Street); Angel Place; Bennett Avenue (Odd and even numbers 3 to 13, from LeMarchant Road to Hamilton Avenue intersection); Hamilton Avenue (Even numbers 4 to 270, the north side of Hamilton Avenue to the intersection of Hamilton Avenue and LeMarchant Road, excluding Riverhead Apartments, 30 Hamilton Avenue, odd numbers from 35 337 to 181, south side of Hamilton Avenue from Job Street intersection to Sudbury Street intersection); LeMarchant Road (Odd numbers 161 to 335); and Sudbury Street (Even numbers 22 to 38, east side of Sudbury Street). ST. JOHN'S: Bennett Avenue (Odd numbers 35 to 61, even numbers 40 to 44, from LeMarchant Road to Blackmarsh Road); Blackmarsh Road (Bristol Apartments, 12 Blackmarsh Road); Campbell Avenue (Including Ricketts Manor, 58 Campbell Avenue); Hamilton Avenue (Even numbers 304 to 368, 293 the north side of Hamilton Avenue from LeMarchant Road to Hamilton Avenue Extension); LeMarchant Road (Even numbers 180 to 344, the north side of LeMarchant Road from St. Clare Avenue to Hamilton Avenue); and Roberts Place. ST. JOHN'S: Beaumont Street (Odd and even numbers 1 to 57, east and west side of Campbell Avenue); Blackmarsh Road (Odd and even numbers 1 to 38, from Campbell Avenue to Cashin Avenue, excluding 12 Blackmarsh Road, Bristol Apartments); Carson Avenue; Cashin Avenue Extension (Odd 333 numbers 111 to 181, even numbers 120 to 174, from Blackmarsh Road to Campbell Avenue); St. Michael's Avenue; and Symonds Avenue. ST. JOHN'S: Albany Place; Albany Street; Blackmarsh Road (Even numbers 40 to 242, odd numbers 45 to 137, from Cashin Avenue to Hamilton Avenue Extension); Hamilton Avenue Extension (Even numbers 374 to 420, the east side of Hamilton Avenue Extension from Hamilton Avenue to Blackmarsh 334 Road); and Symonds Place. ST. JOHN'S: Connors Avenue; Froude Avenue; Melville Place; Pearce Avenue; Vickers Avenue; and Vimy Avenue. 338 ST. JOHN'S: Golf Avenue; Ricketts Road (Even numbers 4 to 12); and St. Clare Avenue (Including St. Clare Manor, 66 St. Clare Avenue). 374 ST. JOHN'S: Morris Avenue; Mount Royal Avenue; and Smith Avenue. 248 17 ST. JOHN'S: Pennywell Road (Odd numbers 1 to 313, even numbers 4 to 350, from the intersections of Freshwater Road and Cookstown Road to 18 349 Ropewalk Lane). ST. JOHN'S: Empire Avenue (Odd numbers 251 to 337, the south side of Empire Avenue from Stamp's Lane to Freshwater Road); Grenfell Avenue;

O'Dea Place; Prowse Avenue (Even and odd numbers 90 to 140); Prowse Avenue Extension (Even and odd numbers 140A to 155); and Stamp's Lane

ST. JOHN'S: Cashin Avenue (Odd and even numbers from 1 to 70); Kitchener Avenue; Mount Pleasant Avenue (Including Mount Pleasant Manor, 40

Mount Pleasant Avenue); and O'Neil Avenue.

(Even and odd numbers 2 to 7, from Pennywell Road to Empire Avenue).

330

## **ELECTORAL DISTRICT OF ST. JOHN'S CENTRE: SUMMARY OF POLLING DIVISIONS** Total number of Polling Divisions in District: 32 Total Number of Registered Electors in District: 9,864 **Boundary Descriptions** Registered Electors ST. JOHN'S: Cordage Place; Dunn's Place; Durdle's Lane; Empire Avenue (Odd numbers 365 to 471, the south side of Empire Avenue from the intersection of Empire Avenue and Stamp's Lane, to the intersection of Empire Avenue and Murphy's Lane); Erley Street; Glavine Street; Madigan Place; Mundy Pond Road (Odd numbers 21 to 23, even numbers 40 to 134, from the intersection of Mundy Pond Road and Cashin Avenue, to the intersec-253 tion of Mundy Pond Road and Dunn's Place); Pond View Court; Ropewalk Lane (including Daffodil Place, 70 Ropewalk Lane); Ropewalk Place; St. Teresa's Court and Vail Place. ST. JOHN'S: Empire Avenue (Even numbers 420 to 508, the west side of Empire Avenue, from the intersection of Empire Avenue and Old Penneywell Road, to the end of Empire Avenue, odd numbers 479 to 513, the east side of Empire Avenue, from Murphy's Lane to the end of Empire Avenue); 288 22 Murphy's Lane; and Notre Dame Drive. ST. JOHN'S: Anthony Avenue; Blackler Avenue; Mundy Pond Road (Even numbers 140 to 214, odd numbers 183 to 209, from Columbus Drive to 243 Dunn's Place); and Pond Place. ST. JOHN'S: Blackmarsh Road (Even numbers 244 to 266, the north side of Blackmarsh Road from Blackler Avenue to Columbus Drive, odd numbers 159 to 185 Blackshire Court Apartments); Cornwall Heights; Hamilton Avenue Extension (Odd numbers 377 to 405, the west side of Hamilton Avenue | 208 Extension, from Cornwall Avenue to Blackmarsh Road); and Neville Place. ST. JOHN'S: Amherst Heights (Even numbers 2 to 40); Anspach Street (Even numbers 330 to 356); Boyle Street (Even numbers 58 to 78); Channing 251 Place; Glenview Terrace (Odd numbers 1 to 105); and Harris Road (All even numbers). ST. JOHN'S: Amherst Heights (Odd numbers 1 to 67, even numbers 48 to 64); Amherst Place; Boyle Street (Odd numbers 3 to 37, even numbers 4 to 50); Colville Place; Colville Street; Cornwall Avenue (Even numbers 104 to 114, north side of Cornwall Avenue, from Amherst Heights to Topsail Road); 26 343 Harris Road (Odd numbers 5 to 37); and Topsail Road (Even numbers 292 to 390, north side of Topsail Road, from Cornwall Avenue to Columbus Drive). ST. JOHN'S: Boggy Hall Place; Collins Place; Forbes Street (Including Forbes St. Manor, 9 Forbes Street); Keats Place; Kennedy Road (Including South-342 view Manor, 23 Kennedy Road); Martin Crescent; and Nightingale Road. ST. JOHN'S: Bartlett Place; Berry Street; Boyle Street (Odd numbers 39 to 59); Eastaff Street; Lloyd Crescent; Noad Place; and Pynn Place; . 350 28 ST. JOHN'S: Anspach Street (Even numbers 202 to 308, odd numbers 211 to 387, including Highland Park Plaza, 251 Anspach Street); Blackmarsh Road (Odd numbers 245 to 269A, south side of Blackmarsh Road, from Mercer's Lane to Columbus Drive); Columbus Drive (From Topsail Road to Black-210 marsh Road); and Mercer's Lane (Even numbers 2 to 8, north side of Mercer's Land).

ST. JOHN'S: Blackmarsh Road (Odd numbers 205 to 209, the south side of Blackmarsh Road, including Morgan Hollow, Building 211 and Rockcliff Apartments, Building Nos. 225 and 235); Cornwall Avenue (Even numbers 84 to 100, from the intersections of James Lane Amherst Heights); Glen-

view Terrace (Even numbers 2 to 108); James Place; and James Lane (Odd numbers 1 to 77, south side of James Lane).

ST. JOHN'S: Browne Crescent; Hogan Street; MacLeod Place; Salter Place; and Spratt Place.

254

	ELECTORAL DISTRICT OF ST. JOHN'S CENTRE: SUMMARY OF POLLING DIVISIONS					
	Total number of Polling Divisions in District: 32					
Total Number of Registered Electors in District: 9,864						
Poll	Boundary Descriptions	Registered Electors				
32	ST. JOHN'S: Cornwall Avenue (Even numbers 2 to 82, from the intersection of Cornwall Avenue from Hamilton Avenue, to the intersection of Cornwall Avenue and James Lane); Fitzgibbon Street; James Lane (Even numbers 2 to 32, north side of James Lane from the intersection of James Lane and Cornwall Avenue, to the intersection of James Lane and James Place); and O'Reilly Street.	266				

	ELECTORAL DISTRICT OF ST. JOHN'S CENTRE: OFFICIAL RESULTS							
No.	Poll	Eligible Vot	Ballots Counted					
		Revised 2021 List	Number of Swear Ins at the Polls	DINN, Jim NDP	HICKEY, Gemma LIB	LEGROW, Robyn PC	Rejected Ballots	Total Ballots
1	Advance Poll	9,859	98	518	313	126	4	961
2	Special Ballots	9,864	-	1,473	964	407	34	2,878
				1,991	1,277	533	38	3,839

### **ELECTORAL DISTRICT OF ST. JOHN'S CENTRE VOTER TURNOUT RESULTS** No. of Advance Special Ballot Special Ballot Turnout (%) **Polling Division** No. **Total Voted** Polls Electors Round One Round Two St. John's Centre 30.41% St. John's Centre 28.00% St. John's Centre 38.83% St. John's Centre 36.49% 25.00% St. John's Centre 39.48% St. John's Centre St. John's Centre 35.60% St. John's Centre 34.92% St. John's Centre 39.36% St. John's Centre 40.64% St. John's Centre 40.34% 40.73% St. John's Centre 39.66% St. John's Centre 44.07% St. John's Centre 34.80% St. John's Centre St. John's Centre 45.09% St. John's Centre 43.27% 44.19% St. John's Centre 45.64% St. John's Centre St. John's Centre 40.16% St. John's Centre 40.86% St. John's Centre 47.55% 37.65% St. John's Centre St. John's Centre 55.50% St. John's Centre 50.60%

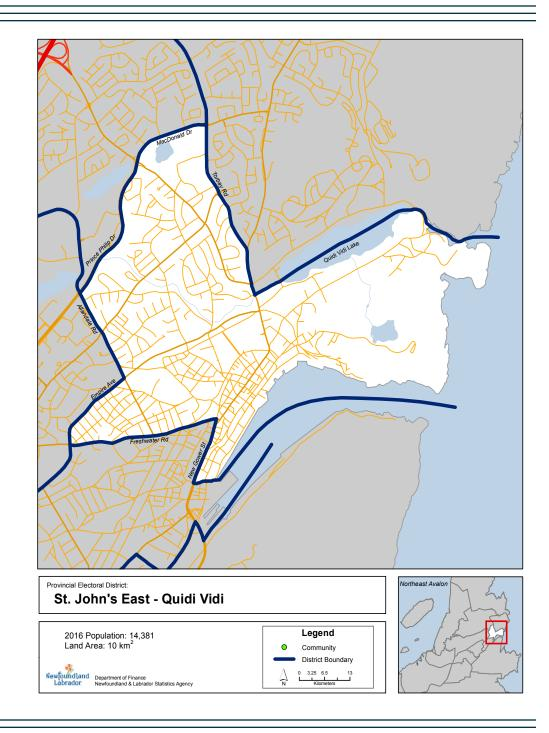
St. John's Centre

47.86%

ELECTORAL DISTRICT OF ST. JOHN'S CENTRE VOTER TURNOUT RESULTS								
No.	Polling Division	No. of Electors	Advance Polls	Special Ballot Round One	Special Ballot Round Two	Total Voted	Turnout (%)	
27	St. John's Centre	354	30	38	79	147	41.53%	
28	St. John's Centre	355	41	31	72	144	40.56%	
29	St. John's Centre	212	10	30	29	69	32.55%	
30	St. John's Centre	257	28	36	54	118	45.91%	
31	St. John's Centre	347	52	36	74	162	46.69%	
32	St. John's Centre	269	36	35	65	136	50.56%	

POLLING DIVISION
RECAPITULATION OF VOTES
FOR THE ELECTORAL DISTRICT OF
ST. JOHN'S EAST - QUIDI VIDI

February 13, 2021 Provincial General Election



## ELECTORAL DISTRICT OF ST. JOHN'S EAST - QUIDI VIDI: SUMMARY OF POLLING DIVISIONS Total number of Polling Divisions in District: 40 Total Number of Registered Electors in District: 11,299 **Boundary Descriptions** Registered Electors ST. JOHN'S: Ballast Road; Barrington's Road; Barrows Road; Cuckhold's Cove Road; Maple View Place; Maxwell Place; Pittman's Lane; Quidi Vidi Vil-1 261 lage Road; Regiment Road; and Stone's Road. ST. JOHN'S: Forest Road (Lake House Condominiums, 115 Forest Road; Forest Manor, 143 Forest Road; and Hampton Terrace, 153 to 157 Forest 2 154 Road); and Regatta Terrace. ST. JOHN'S: Cavell Avenue; Collier's Lane; Forest Road (Odd numbers 117 to 303, including Pleasantville Manor Apartments, 177 Forest Road, exclud-3 284 ing 143, 153, 155, and 157); Howe Place; Lakeview Avenue; Power's Court; Quidi Vidi Road; and St. Joseph's Lane. ST. JOHN'S: Carnell Drive (That portion of Carnell Drive from the bridge to the intersection of Carnell Drive and Lake Avenue); Clancey Drive; Empire Avenue (Odd and even numbers 1 to 35); Factory Lane; Forest Road (Odd and even numbers 1 to 113, even numbers 114 to 202, including the Miller 366 Centre, 100 Forest Road, and the Caribou Memorial Veterans Pavilion, 90 Forest Road); King Edward Place; Lake Avenue; Plymouth Road; and Taaffe's Lane. ST. JOHN'S: Battery Road; Cabot Avenue; Duckworth Street (House numbers 1, 1A and 1C); East Middle Battery Road; Fort Waldegrave; Hipditch Hill; Lower Battery Road; Middle Battery Road; Outer Battery Road; Power House Hill; Signal Hill Road (Odd and even numbers 1 to 184, including the 273 Memorial University Battery Facility, 100 Signal Road); Temperance Street; Top Battery Road; U.S. Army Dock Road; and Walsh's Square. ST. JOHN'S: Bannerman Road (House number 12); Bannerman Street; Circular Road (Odd numbers 1 to 39); Cochrane Street; Forest Avenue; King's Bridge Road (Odd numbers 1 to 33, even numbers 2 to 36); King's Bridge Court; Military Road (Government House Grounds, 50 and 60 Military Road); | 314 Stewart Avenue; Wood Street; and York Street. . 252 ST. JOHN'S: British Square; Colonial Street; Cummings Street; Flavin Street; King's Road; and Prescott Street. ST. JOHN'S: Bond Street (Odd and even numbers 1 to 105, from the intersection of Cochrane Street to the intersection of Victoria Street); and Gower 320 Street (Odd numbers numbers 1 to 159, and even numbers 2 to 162, from the intersection of Ordnance Street to the intersection of Victoria Street). ST. JOHN'S: Bolger's Lane; Chapel Street; Clift's - Baird's Cove; Cook's Hill; Devon Row; Duckworth Street (Even numbers 2 to 254, odd numbers 47 to 259, from the intersection of Quidi Vidi Road to the intersection of Victoria Street, including Cavendish Place Apartments, 61 Duckworth Street); Fort William Place; Gill Place; Hanley Place; Harbour Drive (The east portion of Harbour Drive from the intersection of Harbour Drive and Ayre's Cove, to the intersection of Harbour Drive and Job Cove); Hill O'Chips; Holloway Street; Kickham Place; Market House Hill; McMurdo's Lane; Nunnery Hill; 366 Ordnance Street; Pilot's Hill; Prospect Street; Queen's Cove (At the intersection of 87 and 93 Water Street); Queen's Road (Odd and even numbers 1 to 46; the north side of Queen's Road to Victoria Street); Soloman's Lane; St. John's Lane; Victoria Street (All even numbers, the east side of Victoria

Street); and Water Street (Even numbers 2 to 238, odd numbers 1 to 215, including Gills Cove #73,75 and 77 Water Street).

# ELECTORAL DISTRICT OF ST. JOHN'S EAST - QUIDI VIDI: SUMMARY OF POLLING DIVISIONS

	Total Number of Registered Electors in District: 11,299					
Poll	Boundary Descriptions	Registered Electors				
10	ST. JOHN'S: Adelaide Street; Ayre's Cove; Bates Hill; Beck's Cove; Bell Street; Bishops Cove; Boggan Street; Bond Street (Odd and even numbers even numbers 107 to 135, from the intersection of Victoria Street to the intersection of Cathedral Street); Bulley Street; Cathedral Street; Church Hill; City Terrace; Dick's Square; Duckworth Street (Odd and even numbers 261 and higher); Feaver's Lane; George Street; Gower Street (Odd numbers 161 and higher, and even numbers 164 and higher, from the intersection of Victoria Street to the intersection of Queen's Road); Harbour Drive (The west portion of Harbour Drive from the intersection of Harbour Drive and Water Street to the intersection of Harbour Drive and Ayre's Cove); Henry Street; Holdsworth Street; Kimberly Row; Mahon's Lane; Masonic Terrace; McBride's Hill; New Gower Street (Odd numbers 1 to 155); Queen Street; Queen's Road (Even numbers 48 to 80, north side from the intersection of Victoria Street to the intersection of Longs Hill, odd numbers 47 to 165, south side from from the intersection of Victoria Street to New Gower Street); Steers Cove (Odd numbers 305 to 307, east side of Steers Cove); Veteran's Square; Victoria Street (All odd numbers, the south side of Victoria Street); Waldegrave Street (Even numbers 16 to 30, east side of Waldegrave Street); Water Street (Odd numbers 235 to 367, even numbers 240 to 376, from the Water Street and McBride's Hill / Ayre's Cove intersection to the Water Street and Waldergrave Street / Harbour Drive intersection.); Williams Lane and Willicott's Lane.	319				
11	ST. JOHN'S: Bonaventure Avenue (Even numbers 2 to 50, the east side of Bonaventure Avenue from Circular Road to Military Road); Bulger's Lane; Hayward Avenue; Howley Avenue; McDougall Street; Military Road (odd numbers 3 to 189, even numbers 108 to 200 the north side of Military Road from Bannerman Road to Bonaventure Avenue, including the Mercy and Presentation Convents on Military Road and Basilica Church Grounds); The Dardanelles.	352				
12	ST. JOHN'S: Carew Street; Catherine Street; College Square; Knight Street; Maxse Street; Mullock Street; and William Street.	286				
13	ST. JOHN'S: Barnes Road; Barnes Place (Even and odd numbers 2 to 11); Belvedere Street; Carpasian Road (Odd and even numbers 3 to 7, from Circular Road to Empire Avenue); Circular Road (Even numbers 76 to 140, odd numbers 81 to 147, from Fleming Street to Monkstown Road); Coleman Place; Donnelly's Lane; and Fleming Street.	361				
14	ST. JOHN'S: Circular Road (Even numbers 2 to 74, odd numbers 63 to 79, from King's Bridge Road to Monkstown Road); Empire Avenue (Odd numbers 37 to 115, the south side of Empire Avenue from the path off Circular Road to King's Bridge Road); Fraser's Lane; Monkstown Road; Park Place (Even and odd numbers 2 to 5, located off Rennie's Mill Road between numbers 23 to 49); Rennie's Mill Road (Even numbers 12 to 74, odd numbers 21 to 79, from Military Road to Empire Avenue); and Riverview Avenue.	330				
15	ST. JOHN'S: Empire Avenue (Even numbers 22 to 58, the north side of Empire Avenue from King's Bridge Road to Rennie's Mill Road); Glenridge Crescent; Judge Place; King's Bridge Road (Odd numbers 35 to 67); Portugal Cove Road (Odd and even numbers 1 to 70, from Rennie's Mill Road to Elizabeth Avenue, including Cambridge Estates Personal Care Home, 64 Portugal Cove Road); Pringle Place; Winter Avenue; and Winter Place.	377				
16	ST. JOHN'S: Abraham Street; Alderdice Place; Dover Place; First Avenue; and Roche Street.	246				
17	ST. JOHN'S: Argyle Street; Bristol Street; Elizabeth Avenue (Elizabeth Towers, 100 Elizabeth Avenue); Kerry Street; New Cove Road (Even numbers 8 to 114, odd numbers 9 to 117); and New Cove Terrace (Odd and even numbers 1 to 10).	361				

## ELECTORAL DISTRICT OF ST. JOHN'S EAST - QUIDI VIDI: SUMMARY OF POLLING DIVISIONS Total number of Polling Divisions in District: 40 Total Number of Registered Electors in District: 11,299 **Boundary Descriptions** Registered Poll Electors 271 ST. JOHN'S: Chalker Place; Kenna's Hill (Odd numbers 1 to 21); McNaughton Drive; Montgomery Street; and Tunis Court; . ST. JOHN'S: Berteau Avenue; Dunfield Street; MacDonald Drive (Odd numbers 101 to 135, from Torbay Road to Portugal Cove Road, including Kenny's Pond Retirement Residence, 135 MacDonald Drive); and Torbay Road (Odd numbers 1 to 139, from Kenna's Hill to Macdonald Drive, including The 318 Salvation Army Glenbrook Lodge, 105 Torbay Road; Glenbrook Villas, 107 Torbay Road). ST. JOHN'S: Elizabeth Avenue (The north side of Elizabeth Avenue from Torbay Road to New Cove Road); New Cove Road (Even numbers 142 to 154, the east side of New Cove Road from Elizabeth Avenue to Baird's Lane, including Stone Leigh Condominiums, 146 New Cove Road); and Tiffany Lane 243 (Even numbers 2 to 22; The Cedars; Tiffany Condomunium, 7 Tiffany Lane; Apartment Buildings, 25 Tiffany Lane and Kenny's Park Apartments, 35 Tiffany Lane). ST. JOHN'S: Tiffany Court (Including Tiffany Retirement Village, 50 Tiffany Court). 131 ST. JOHN'S: Baird's Lane; Horwood Street; Mount Cashel Road; and Portugal Cove Road (Even numbers 130 to 180, east side from Baird's Lane to 22 243 MacDonald Drive, including Highgate, 134 Portugal Cove Road; Brentwood, 156 Portugal Cove Road; and Windermere, 170 Portugal Cove Road). ST. JOHN'S: Berrigan Place; Gooseberry Lane; Gooseberry Place; McNeilly Street; Portugal Cove Road (Odd numbers 127 to 169, the west side of Portugal Cove Road from the intersections of New Cove Road to Prince Philip Parkway); Prince Philip Parkway (The south side of Prince Philip Parkway) 281 from the intersection to Portugal Cove Road to Confederation Building); Renouf Place; Simms Street (Including Hillcrest Apartments, 9 Simms Street); Smallwood's Lane (Including numbers 119, 123 and 125); and Whiteford Place. ST. JOHN'S: Cherry Hill Road; Emerson Street; Kent Place; Laughlin Crescent; Osbourne Street; Portugal Cove Road (Odd and even numbers 77 to 122. both sides of Portugal Cove Road from Elizabeth Avenue to its intersection with New Cove Road); Prince Philip Parkway (South side of Prince Philip 322 Parkway from the entrance to confederation Building parking lot to the west exit of Confederation Building parking lot); and Shea Street. ST. JOHN'S: Darling Street; Downing Street; Elizabeth Avenue (Even and odd numbers 90 to 153, from Long Pond Road to New Cove Road, excluding Elizabeth Towers, 100 Elizabeth Avenue and St. Patrick's Mercy Home, 146 Elizabeth Avenue); Falkland Street; New Cove Road (Odd numbers 129 to 344 157, the west side of New Cove Road from Elizabeth Avenue to its intersection with Portugal Cove Road); Rostellan Place; and Rostellan Street. 74 26 ST. JOHN'S: St. Patrick's Mercy Home, 146 Elizabeth Avenue (Units 1 North, 1 South, 2 West, 3 North, 3 South, and 4 West) ST. JOHN'S: Allandale Place (Apartment Buildings 90 to 94); Allandale Road (Even numbers 60 to 92, the east side of Allandale Road from Elizabeth Avenue to Prince Philip Parkway); Appledore Place; Bideford Place; Cork Place; Dartmouth Place; Long Pond Road (Odd and even numbers 51 to 56, 289 from Elizabeth Avenue to its intersection with Smithville Crescent and Strawberry Marsh Road); Smithville Crescent; and Strawberry Marsh Road. ST. JOHN'S: Carpasian Road (Even and odd numbers 24 to 80, from Empire Avenue to Elizabeth Avenue); Hawthorn Place; Larch Place; Primrose Place;

Reeves Place; Rendell Place; Rennie's Mill Road (Odd numbers 83 to 139, even numbers 134 to 140, from Empire Avenue to Carpasian Road); and

Vaughan Place.

#### ELECTORAL DISTRICT OF ST. JOHN'S EAST - QUIDI VIDI: SUMMARY OF POLLING DIVISIONS Total number of Polling Divisions in District: 40 Total Number of Registered Electors in District: 11,299 **Boundary Descriptions** Registered Electors ST. JOHN'S: Churchill Square (Including Churchill Square Appartments); Elizabeth Avenue (Even and odd numbers 154 to 199, from Bonaventure Avenue to Long Pond Road); Exeter Avenue; Linden Place (Including Churchill Square Condominiums, 20 Linden Place and Linden Court Condomini-286 ums, Building 110 Suites 1 to 26 and Building 111 Suites 27 to 52); Long Pond Road (Odd and even numbers 1 to 45, from Carpasian Road to Elizabeth Avenue); and Rowan Street. ST. JOHN'S: Allandale Road (Odd and even numbers 1 to 44, from Bonaventure Avenue to Elizabeth Avenue); Beech Place; Bonaventure Avenue (Even numbers 90 to 146, from Empire Avenue to Elizabeth Avenue); Elm Place; Milbanke Street; Milbanke Street Extension; Pine Bud Avenue; Rowan 316 Place; and Sycamore Place. ST. JOHN'S: Chestnut Place; Empire Avenue (Even numbers 94 to 114); Maple Street; Poplar Avenue; Prince William Place; Stoneyhouse Street; and 258 Whiteway Place. ST. JOHN'S: Aldershot Street (Odd numbers 41 to 77, even numbers 48 to 114, from Calver Avenue to Empire Avenue); Cairo Street; Edinburgh Street; 32 Empire Avenue (Odd numbers 155 to 187, the south side of Empire Avenue from Mayor Avenue to Newtown Road); Malta Street; and Salisbury 231 Street. ST. JOHN'S: Avalon Street; Calver Avenue; and Goodridge Street. 237 ST. JOHN'S: Calver Street; Howley Avenue Extension (Odd numbers 1 to 49, even numbers 2 to 48, from Aldershot Street to Newtown Road); Mayor Avenue (Odd numbers 9 to 31, even numbers 2 to 36); Merrymeeting Road (Even numbers 10 to 84, odd numbers 21 to 87, from Parade Street to 320 Mayor Avenue); and Newtown Road (Odd numbers 3 to 91, from Merrymeeting Road to Empire Avenue). ST. JOHN'S: Belvedere Lodge; Bonaventure Avenue (Odd numbers 1 to 75, the west side of Bonaventure Avenue from Harvey Road to Empire Avenue, including Bonaventure Place, 25 and 35 Bonaventure Avenue and Bonaventure Retirement Home, 57 Bonaventure Avenue, even numbers 52 to 84, the east side of Bonaventure Avenue from Fleming Street to Empire Avenue); Empire Avenue (Odd numbers 119 to 151, south side of Empire Avenue from Newtown Road to the path off Circular Road); Fort Townshend; Garrison Hill (Odd numbers 7 to 21); Harvey Road (Odd numbers 1 to 81, even 393 numbers 30 to 82, the north side of Harvey Road); Long's Hill (Even numbers 44 to 52); Margaret's Place (Including King's Gate Condominiums, 60 Margaret's Place and Mckee's Grove Condominiums, 47 Margaret's Place); Mayor Avenue (Odd numbers 111 to 115, from Newtown Road to Empire Avenue); Merrymeeting Road (Odd and even numbers 1 to 4, from Bonaventure Avenue to Newtown Road, including Mount St. Francis, 4 Merrymeeting Road); and Newtown Road (Even numbers 16 to 78, east side of Newtown Road from Merrymeeting Road to Empire Avenue). ST. JOHN'S: Cook Street; Feild Street; Freshwater Road (Even numbers 2 to 60, the north side of Freshwater Road from Parade Street to Mayor Avenue); Mayor Avenue (Odd and even numbers 49 to 97, from Merrymeeting Road to Newtown Road); Parade Street; and St. George's Court (Includ-351 ing St. George's Court Apartments, 2 St. George's Court).

#### ELECTORAL DISTRICT OF ST. JOHN'S EAST - QUIDI VIDI: SUMMARY OF POLLING DIVISIONS Total number of Polling Divisions in District: 40 Total Number of Registered Electors in District: 11,299 **Boundary Descriptions** Registered Electors ST. JOHN'S: Aldershot Street (Odd numbers 1 to 35, even numbers 34 to 36, from Merrymeeting Road to Calver Avenue); Blatch Avenue; Freshwater Road (Even numbers 62 to 104, the north side of Freshwater Road from Mayor Avenue to Linscott Street); McNeil Street; Merrymeeting Road (Even numbers 90 to 168, from Mayor Avenue to Rankin Street, odd numbers 99 to 129, from Mayor Avenue to Linscott Street); Prince Philip Parkway 318 (South side of the Prince Philip Parkway from the exit to Confederation Building parking lot to to Allandale Road); Rankin Street (Even numbers 2 to 30, the east side of Rankin Street); Scott Street; Spencer Street; and Summer Street. ST. JOHN'S: Freshwater Road (Even numbers 106 to 198, the north side of Freshwater Road from Linscott Street to Empire Avenue); Hennebury Place; Linscott Street (The portion of Linscott Street from Freshwater Road to Merrymeeting Road); Merrymeeting Road (Even numbers 174 to 204, odd 142 numbers 177 to 203, from Rankin Street to Freshwater Road); and Rankin Street (Odd numbers 1 to 35, the west side of Rankin Street). ST. JOHN'S: Empire Avenue (Odd numbers 193 to 243, the south side of Empire Avenue from Freshwater Road to Malta Street); Hamel Street; Liver-331 pool Avenue; Monchy Street; Suez Street; Suvla Street; and Winchester Street. 5 ST. JOHN'S: St. Patrick's Mercy Home, 146 Elizabeth Avenue (Units 2 North, 2 South, 2 East, 3 West, 3 East, and 4 East)

	ELECTORAL DISTRICT OF ST. JOHN'S EAST - QUIDI VIDI: OFFICIAL RESULTS													
No.	Poll	Eligible Vot	Ballots Counted											
		Revised 2021 List	Number of Swear Ins at the Polls											
1	Advance Poll	11,101	0	549	447	159	3	1,158						
2	Special Ballots	11,299	-	1,898	1,947	697	35	4,577						
				2,447	2,394	856	38	5,735						

#### **ELECTORAL DISTRICT OF ST. JOHN'S EAST - QUIDI VIDI VOTER TURNOUT RESULTS**

No.	Polling Division	No. of Electors	Advance Polls	Special Ballot Round One	Special Ballot Round Two	Total Voted	Turnout (%)
01	St. John's East - Quidi Vidi	262	22	27	69	118	45.04%
02	St. John's East - Quidi Vidi	153	12	19	39	70	45.75%
03	St. John's East - Quidi Vidi	310	19	37	77	133	42.90%
04	St. John's East - Quidi Vidi	374	41	74	96	211	56.42%
05	St. John's East - Quidi Vidi	290	19	31	86	136	46.90%
06	St. John's East - Quidi Vidi	334	20	47	98	165	49.40%
07	St. John's East - Quidi Vidi	268	20	32	70	122	45.52%
08	St. John's East - Quidi Vidi	326	12	25	85	122	37.42%
09	St. John's East - Quidi Vidi	361	36	56	88	180	49.86%
10	St. John's East - Quidi Vidi	356	18	57	118	193	54.21%
11	St. John's East - Quidi Vidi	374	32	78	82	192	51.34%
12	St. John's East - Quidi Vidi	301	27	35	74	136	45.18%
13	St. John's East - Quidi Vidi	384	26	47	95	168	43.75%
14	St. John's East - Quidi Vidi	337	43	66	81	190	56.38%
15	St. John's East - Quidi Vidi	384	56	93	77	226	58.85%
16	St. John's East - Quidi Vidi	258	35	68	71	174	67.44%
17	St. John's East - Quidi Vidi	380	51	44	129	224	58.95%
18	St. John's East - Quidi Vidi	271	26	24	54	104	38.38%
19	St. John's East - Quidi Vidi	322	17	104	59	180	55.90%
20	St. John's East - Quidi Vidi	254	49	39	57	145	57.09%
21	St. John's East - Quidi Vidi	210	1	1	162	164	78.10%
22	St. John's East - Quidi Vidi	234	38	56	40	134	57.26%
23	St. John's East - Quidi Vidi	273	48	46	79	173	63.37%
24	St. John's East - Quidi Vidi	356	52	65	127	244	68.54%
25	St. John's East - Quidi Vidi	331	55	60	85	200	60.42%

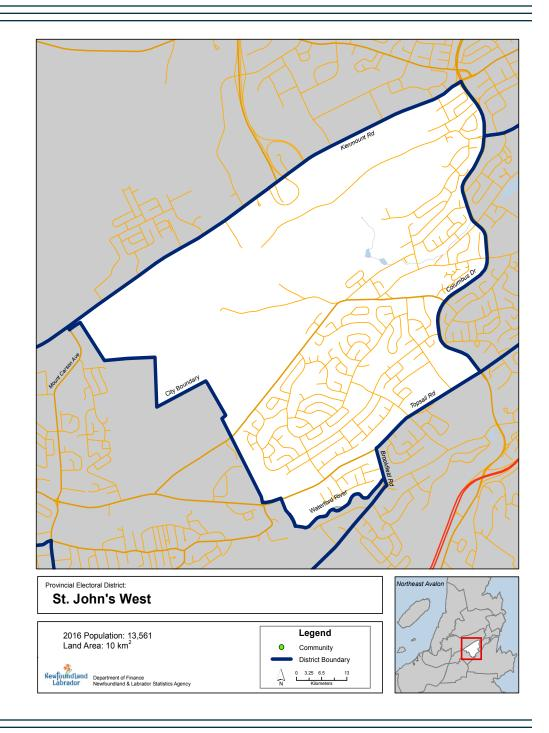
#### **ELECTORAL DISTRICT OF ST. JOHN'S EAST - QUIDI VIDI VOTER TURNOUT RESULTS** No. of Advance Special Ballot Special Ballot Turnout (%) **Polling Division** No. Total Voted Electors Polls Round One Round Two St. John's East - Quidi Vidi 28.57% St. John's East - Quidi Vidi 62.42% St. John's East - Quidi Vidi 64.86% St. John's East - Quidi Vidi 58.03% 64.63% St. John's East - Quidi Vidi St. John's East - Quidi Vidi 60.73% St. John's East - Quidi Vidi 38.78% 33.48% St. John's East - Quidi Vidi St. John's East - Quidi Vidi 46.20% St. John's East - Quidi Vidi 56.93% St. John's East - Quidi Vidi 33.53% St. John's East - Quidi Vidi 43.67% 43.23% St. John's East - Quidi Vidi St. John's East - Quidi Vidi 39.21%

57.71%

St. John's East - Quidi Vidi

POLLING DIVISION
RECAPITULATION OF VOTES
FOR THE ELECTORAL DISTRICT OF
ST. JOHN'S WEST

February 13, 2021 Provincial General Election



## **ELECTORAL DISTRICT OF ST. JOHN'S WEST: SUMMARY OF POLLING DIVISIONS**

	Total Number of Registered Electors in District: 9,516							
Poll	Boundary Descriptions	Registered Electors						
1	ST. JOHN'S: Beothuck Street (including New Pennywell Manor, 5 Beothuck Street and Beothuck Manor, 15 Beothuck Street); Nascopie Crescent; and Prospero Place.	282						
2	ST. JOHN'S: Coventry Way; Durham Place; Empire Avenue (even numbers 620 to 800, odd numbers 651 to 779 from the intersections of Blackmarsh Road to Jensen Camp Road); Fitzgerald Place; Radford Street; Welland Street; and Willenhall Place.	396						
3	ST. JOHN'S: Blackmarsh Road (even numbers 328 to 784); Burdell Place; Caldwell Place; Diana Road; George's Pond Road; George's Pond Place; Kenmount Road (odd numbers 11 to 621, south side of Kenmount Road); Kite Street; Polina Road; Redmond's Road; Ryan's Lane and Viking Road.	369						
4	ST. JOHN'S: Harrington Drive; Salmonier Place; and Wabush Place.	415						
5	ST. JOHN'S: Creston Place; Duntara Crescent; and Roddickton Place.	278						
6	ST. JOHN'S: Cape Broyle Place; Point Leamington Street; and Torngat Crescent.	217						
7	ST. JOHN'S: Frecker Drive (odd and even numbers 17 to 108, both sides of Frecker Drive from Hamlyn Road to Gladney Street); Greenspond Drive; and Point Verde Place.	396						
8	ST. JOHN'S: Gladney Street; Lewisporte Place; Lodge Place; Newman Street; and Organ Place.	231						
9	ST. JOHN'S: Bancroft Place; Cherrington Street; Gillingham Place; and Grant Place.	228						
10	ST. JOHN'S: Burling Crescent; Frecker Drive (odd and even numbers 109 to 210 both sides of Frecker Drive from Gladney Street to Burgeo Street); and Mansfield Crescent.	274						
11	ST. JOHN'S: Burton Street; and Tanner Street.	200						
12	ST. JOHN'S: Birmingham Street; Conran Street; and Creedon Place.	284						
13	ST. JOHN'S: Bellevue Crescent; Frecker Drive (even and odd numbers 252 to 324, both sides from Hopeall Street to Blackmarsh Road).	272						
14	ST. JOHN'S: Blackmarsh Road (from Canada Drive to Empire Avenue intersection); Frecker Drive (even and odd numbers 212 to 245 both sides of Frecker Drive from Burgeo Street to Hopeall Street); Gander Crescent; Hopeall Street; and Melrose Place.	338						
15	ST. JOHN'S: Blackmarsh Road (odd numbers 707 to 717); Canada Drive (odd numbers 205 to 333 south side only); Fair Haven Place; Merasheen Place; Portland Place; Rose Blanche Street; Topsail Road (even numbers 644 to 690); and Whitbourne Street.	248						
16	ST. JOHN'S: Brownsdale Street; Carmanville Street; Lamanche Place; Markland Street; and Rushoon Place.	236						

#### **ELECTORAL DISTRICT OF ST. JOHN'S WEST: SUMMARY OF POLLING DIVISIONS** Total number of Polling Divisions in District: 33 Total Number of Registered Electors in District: 9,516 **Boundary Descriptions** Registered Electors ST. JOHN'S: Canada Drive (odd and even numbers 157 to 199 both sides from Burin Street to Burgeo Street, and even numbers only 208 to 346 north 249 17 side only from Burgeo Street to Blackmarsh Road); and Trepassey Place. ST. JOHN'S: Brookfield Road (even numbers 8 to 32, including Thomas Estates, 32 Brookfield Road); Devine Place; Doyle Street; Knowling Street and 355 Steer Street. ST. JOHN'S: Bishop Place; Hickman Place; Lester Street; Outerbridge Street; Tooton Place and Topsail Road (odd numbers 571 to 695 from Brookfield 326 Road to the St. John's municipal boundary line). ST. JOHN'S: Bonavista Street; Burgeo Street; and Burin Street. 244 20 ST. JOHN'S: Avondale Place; Brigus Place; Fermeuse Street; Ferryland Street West (odd and even numbers 53 to 107); Holyrood Place; and Topsail 21 298 Road (even numbers 516 to 632 north side from Cowan Avenue to Burgeo Street including Westdale Grove Condominiums, 566 Topsail Road). ST. JOHN'S: Canada Drive (even and odd numbers 136 to 156, from the intersections of Renews Street to Burin Street); Carbonear Place; Ferryland 261 22 Street East (odd and even numbers 1 to 53); Fogo Place; Renews Street; Trinity Street; and Twillingate Place. ST. JOHN'S: Pasadena Crescent (numbers 10, 28, 38, 48, 58 and 68 which includes Barachois Grove Apartments, 10 Pasadena Crescent; Village Manor Apartments, 28 Pasadena Crescent; Le Barachois Apartments, 38 Pasadena Crescent; Apartment Building numbers 48 and 58; and Westchester Con-230 dominiums, 68 Pasadena Crescent). 251 ST. JOHN'S: Barachois Street; Pasadena Crescent (even numbers 70 to 96 and number 27, Pasadena Place Apartments Sections A and B) ST. JOHN'S: Canada Drive (even and odd numbers 10 to 135, from the intersections of Baie Verte Street to Renews Street); and Cowan Avenue (even 284 and odd numbers 66 to 120). ST. JOHN'S: Channel Street; Codroy Place; Curling Place; Hamlyn Road (odd numbers 77 to 181, even numbers 92 to 138); Stephenville Street; and 26 259 Tompkins Street. ST. JOHN'S: Baie Verte Street; Captain Whelan Drive (south side); Gros Morne Place; Hamlyn Road (odd numbers 15 to 75, even numbers 16 to 90); 234 Heatherton Place: and Robinson's Place. ST. JOHN'S: Apple Blossom Court; Captain Whelan Drive (north side); Clearwater Court; Florencia Court; Greystone Court; Key West Court; L'Anse aux Meadows Crescent (including Winslowe Ridge Retirement Home, 11 L'anse aux Meadows Crescent and Village Park Apartments, 21 and 31 L'Anse 290 aux Meadows Crescent); Madeira Court; Pinellas Court; Sarasota Court; Spring Meadow Court; and Sunchase Court. ST. JOHN'S: Alderberry Lane; Blackmarsh Road (even numbers 280 to 320, odd numbers 271 to 405); Guernsey Place; Gulliver Place; Murphy's Av-345 enue; and Westview Avenue. 285

ST. JOHN'S: Carlow Place; Coefield Street; Mundy Pond Road (odd and even numbers 215 to 282A); and Winslow Street.

	ELECTORAL DISTRICT OF ST. JOHN'S WEST: SUMMARY OF POLLING DIVISIONS								
	Total number of Polling Divisions in District: 33								
	Total Number of Registered Electors in District: 9,516								
Poll	Boundary Descriptions	Registered Electors							
31	ST. JOHN'S: Caprea Place; Dammerills Lane; Empire Avenue (even numbers 516 to 612, odd numbers 529 to 649); Empire Place; Jensen Camp Place; Jensen Camp Road; Kelland Crescent; Radford Street; and Sherbourne Street .	334							
32	ST. JOHN'S: Barkham Street; Eagle Court; Jaycee Place; Kennedy Lane; Lions Road; New Pennywell Road (including Penny Hill Apartments, 3 New Pennywell Road); Rotary Drive; and Shriners Road.	347							
33	ST. JOHN'S: Baccalieu Street; Lynch Place (including Rotary Manor, 11 Lynch Place); Neptune Road; Old Pennywell Road; and Taylor's Lane.	260							

	ELECTORAL DISTRICT OF ST. JOHN'S WEST: OFFICIAL RESULTS													
No.	Poll	Eligible Vot	Ballots Counted											
		Revised 2021 List	Number of Swear Ins at the Polls	COADY, Siobhan LIB	ENNIS, Kristina H. PC	WALSH, Brenda C. NDP	Rejected Ballots	Total Ballots						
1	Advance Poll	9,440	84	656	334	101	3	1,094						
2	Special Ballots	9,516	-	2,023	1,150	369	40	3,582						
				2,679	1,484	470	43	4,676						

#### **ELECTORAL DISTRICT OF ST. JOHN'S WEST VOTER TURNOUT RESULTS**

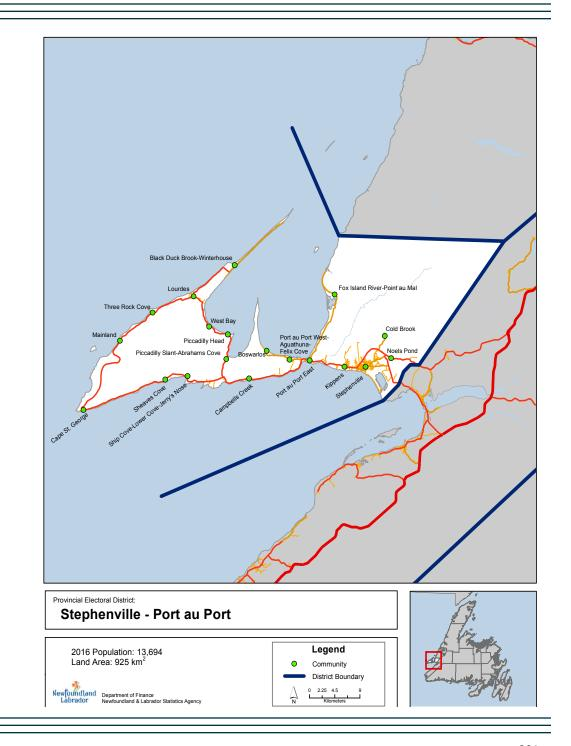
No.	Polling Division	No. of Electors	Advance Polls	Special Ballot Round One	Special Ballot Round Two	Total Voted	Turnout (%)
01	St. John's West	285	15	23	55	93	32.63%
02	St. John's West	446	48	68	144	260	58.30%
03	St. John's West	376	23	37	99	159	42.29%
04	St. John's West	409	60	71	100	231	56.48%
05	St. John's West	283	47	43	81	171	60.42%
06	St. John's West	226	39	35	64	138	61.06%
07	St. John's West	411	43	47	101	191	46.47%
08	St. John's West	227	25	51	62	138	60.79%
09	St. John's West	236	32	36	77	145	61.44%
10	St. John's West	283	24	46	99	169	59.72%
11	St. John's West	204	21	38	61	120	58.82%
12	St. John's West	287	27	52	77	156	54.36%
13	St. John's West	268	36	45	78	159	59.33%
14	St. John's West	344	52	61	96	209	60.76%
15	St. John's West	255	27	41	65	133	52.16%
16	St. John's West	244	39	52	61	152	62.30%
17	St. John's West	257	45	42	65	152	59.14%
18	St. John's West	354	30	55	77	162	45.76%
19	St. John's West	343	27	45	93	165	48.10%
20	St. John's West	241	40	32	64	136	56.43%
21	St. John's West	303	58	59	64	181	59.74%
22	St. John's West	264	42	53	67	162	61.36%
23	St. John's West	238	30	60	31	121	50.84%
24	St. John's West	245	23	25	41	89	36.33%
25	St. John's West	296	27	37	72	136	45.95%

#### **ELECTORAL DISTRICT OF ST. JOHN'S WEST VOTER TURNOUT RESULTS**

No.	Polling Division	No. of Electors	Advance Polls	Special Ballot Round One	Special Ballot Round Two	Total Voted	Turnout (%)
26	St. John's West	259	29	26	43	98	37.84%
27	St. John's West	230	18	24	24	66	28.70%
28	St. John's West	298	33	113	56	202	67.79%
29	St. John's West	372	37	37	109	183	49.19%
30	St. John's West	287	19	33	72	124	43.21%
31	St. John's West	342	24	15	81	120	35.09%
32	St. John's West	357	39	31	64	134	37.54%
33	St. John's West	271	13	41	53	107	39.48%

POLLING DIVISION
RECAPITULATION OF VOTES
FOR THE ELECTORAL DISTRICT OF
STEPHENVILLE - PORT AU PORT

February 13, 2021 Provincial General Election



## **ELECTORAL DISTRICT OF STEPHENVILLE - PORT AU PORT: SUMMARY OF POLLING DIVISIONS**

	lotal number of Polling Divisions in District: 40							
	Total Number of Registered Electors in District: 9,618							
Poll	Boundary Descriptions	Registered Electors						
1	NOELS POND and COLD BROOK: The community of Noels Pond including Blanchard's Road; Gull Pond Road; Hansen Memorial Highway (That portion within the community of Noel's Pond, also known as Highway 460); Long Gull Pond; Regatta Drive; and Wheelers Road. The community of Cold Brook including Cold Brook Street; Main Street; and White's Lane.	297						
2	STEPHENVILLE: Alabama Drive; Arizona Drive; California Drive; Carolina Avenue; Connecticut Drive; Dakota Drive; Delaware Drive; Hydro Drive; Indiana Drive; Kin Court; Little Port Harmon (Cottage area); Maine Drive; Massachusetts Drive (Including Stephenville Manor, 430 Massachusetts Drive); Michigan Drive; Minnesota Drive (Including Acadian Village, 167 Minnesota Drive and Sir Thomas Roddick Hospital, 142 Minnesota Drive); Missouri Drive; New Jersey Drive; Oregon Drive; Pelley Drive; Pieroway Drive; Pioneer Drive; Tennessee Drive; Texas Drive; Utah Drive; Vermount Drive; Virginia Drive; Wisconsin Drive; and Wyoming Drive.	332						
3	STEPHENVILLE: Florida loop; Georgia Drive; Georgia Loop; Montana Drive (Including Maryland Estates, 170 Montana Drive); New York Drive; and Washington Drive.	265						
4	STEPHENVILLE: Kentucky Loop; Maryland Drive; Ohio Circle; Ohio Drive; and Pennsylvania Drive.	256						
5	STEPHENVILLE: Logan Crescent; New Mexico Drive; and Ridgeview Avenue.	236						
6	STEPHENVILLE: Alexander Avenue; Brook Street; Campbell Avenue; Crestwood Place; Crown Avenue; Elizabeth Avenue; Fern Lane; Hansen Memorial Highway (Odd numbers 177 and higher, even numbers 186 and higher, that portion from the intersections of Queen Street north-east to Igloo Road); Holiday Drive; Kelly Place; Kennedy Drive; Main Street (Even numbers 16 and higher, odd numbers 145 and higher); Maxwell Avenue; Mill Place; Neptune Drive; Princess Avenue; Riverside Drive; Sherwood Place; St. George's Avenue Extension (Even numbers 50 to 70, odd numbers 55 to 79, that portion east of Queen Street); Stanley Place; Valley Road; White's Avenue Extension (Even and odd numbers 33 to 35, that portion east of Queen Street); Willowdale Drive; and Zion Drive.	267						
7	STEPHENVILLE: Ford Crescent; Green Drive; Newtown Road; Queen Street; Queen Street Extension; Simon Drive; Whalen Crescent; and Woodside Lane.	274						
8	STEPHENVILLE: Atlantic Avenue; Benoit Avenue; Cornwall Heights; Hillview Avenue (Even and odd numbers 22 to 78); Mountain Road; Patrick Place; Remuri Place; Sheldon Place; Townview Road; Woodhaven Lane.	278						
9	STEPHENVILLE: Churchill Street; Forest Avenue; Garden Drive; Glendale Street; Main Street (Odd numbers 1 to 143, even numbers 2 to 14); Meadow Lane; New Haven Lane; O'Quinn Place; Provincial Street; St. George's Avenue (Odd numbers 1 to 51, even numbers 2 to 48); White's Avenue (Odd and even numbers 1 to 29); Windsor Crescent; Woodland Street; and Wren Place.	277						
10	STEPHENVILLE: Crescent Street; Maple Street; Pleasant Avenue; Poplar Drive; Rainbow Crescent; St. Clare Avenue (Odd and even numbers 1 to 79); United Place; and Victoria Place;	239						
11	STEPHENVILLE: Boland's Drive; Chomedy Drive; Gordon Crescent; Harbourview Crescent; Harbourview Trailer Court; Holland Crescent; Park Avenue; Ronald Lane; Silver Crescent; West Street (Even numbers 90 to 132 and odd numbers 109 to 155).	228						

## **ELECTORAL DISTRICT OF STEPHENVILLE - PORT AU PORT: SUMMARY OF POLLING DIVISIONS**

	Total Number of Registered Electors in District: 9,618								
Poll	Boundary Descriptions	Registered Electors							
12	STEPHENVILLE: Dutchess Drive; Grove Street; Marshall Court; Nina Crescent; Preswick Street; Russell Heights; St. Stephen's Street; and Sunset Crescent.	293							
13	STEPHENVILLE: Bayview Street; Carmen Place; Centre Place; Gallant Street (Odd and even numbers 17 to 92); Hillview Avenue (Even and odd numbers 2 to 21); Hillcrest Drive; Johnson Avenue; King Street; Norma Street; and Viking Terrace.	298							
14	STEPHENVILLE: Billard Avenue; Fowlow Drive; Gillis Drive; Ross Avenue; Tompkins Avenue; and Walsh Avenue.	271							
15	STEPHENVILLE: Bruce Boulevard; Capri Court; Evergreen Drive; Hansen Memorial Highway (Odd numbers 1 to 175, even numbers 2 to 184, from the intersections of West Street to Queen Street); Hillier Avenue; Keating Place; Shave Place; Stacey Crescent; and Wells Place.	238							
16	STEPHENVILLE: Bayside Drive; Burton Place; Colonial Avenue (Odd and even numbers 29 to 44); Crane Place; Fairview Road; Gallant Street (Odd and even numbers 3 to 13); Laurena Drive; Leo Drive; O'Brien's Drive; Summer Place; West Street (Odd numbers 3 to 105, even numbers 46 to 88); and York Avenue.	301							
17	STEPHENVILLE: Balm Place; Beach Street; Colonial Avenue (Odd and even numbers 1 to 28); James Street; Laurel Drive; MacNeil Crescent; Ocean Drive; Spring Mountain Road; and West Street (Even numbers 2 to 44).	242							
18	STEPHENVILLE: Colonial Avenue (Odd and even numbers 45 to 100); Crestfield Avenue; Empire Avenue; Ridgewood Place; Rose Avenue; and Stapleton Place.	239							
19	KIPPENS: Brakes Lane; Cherry Street; Island Pond Drive; Kippens Road (Even numbers 2 to 68, including Silverwood Manor, 42 Kippens Road); Millbrook Lane; Oake Drive; Orchard Lane; Orchard Loop; Simons Drive; and Willow Drive.	346							
20	KIPPENS: Alder Avenue; Cedar Drive; Country Drive; Felix Drive; Hawthorne Avenue; Maple Avenue; Millennium Drive; Ocean View Drive; Pine Avenue; Sunset Avenue; and Woods Drive.	264							
21	KIPPENS: Aspen Avenue; Crimson Avenue; Doucettes Lane; Fir Avenue; Gaudons Lane; Hickory Street; Juniper Avenue; Kippens Road (Even numbers 70 to 144); Lakeview Drive; and Poplar Avenue.	288							
22	KIPPENS: Bayview Heights; Edwards Lane; Kippens Road (Even numbers 146 to 454); Leah Heights; Marine Drive; McCarthy's Lane; Millbrook Lane Extension; O'Quinn Drive; Seaside Drive; Williams Lane; and Youngsville Drive.	261							
23	KIPPENS: Birch Drive; Driftwood Drive; Elm Drive; Kippens Road (Odd numbers 1 to 399); Patrick Lane; and Spruce Drive.	293							
24	PORT AU PORT EAST: Garden Drive; Hackett's Lane; Leonard Drive; Main Road (Odd and even numbers 1 to 219); Oceanview Drive; Pine Avenue; Robert Drive; and Romaines Road.	220							
25	POINT AU MAL and FOX ISLAND RIVER: The community of Point au Mal including Beach Road; and Main Road. The community of Fox Island River including Main Road; and Riverside Drive.	155							
26	PORT AU PORT EAST: Cashin's Lane; Church Lane; Country Lane; Damon Drive; Forest Lane; Gabriel Drive; Hynes Road (Odd and even numbers 1 to 188); Main Road (Even and odd numbers 220 to 400); Mountain View Road; Philpott's Lane; Spruce Lane; and Valley Lane.	204							

## **ELECTORAL DISTRICT OF STEPHENVILLE - PORT AU PORT: SUMMARY OF POLLING DIVISIONS**

	Total Number of Registered Electors in District: 9,618						
Poll	Boundary Descriptions	Registered Electors					
27	BOSWARLOS, AGUATHUNA and PORT AU PORT WEST: The community of Boswarlos. The community of Aguathuna including Main Street; and Quarry Loop. Port au Port West: Aguathuna Road; Beachside Drive; Father Joy's Road; and Main Street.	212					
28	CAMPBELLS CREEK, FELIX COVE, and PORT AU PORT WEST: The community of Campbells Creek. The community of Felix Cove including Felix Cove Drive; Goose Pond Road; and Oceanview Drive. Port au Port West: Bayview Drive; and Front Road.	264					
29	SHIP COVE (Port au Port Peninsula), JERRY'S NOSE, ABRAHAMS COVE and LOWER COVE (Port au Port Peninsula): The community of Ship Cove (Port au Port Peninsula). The community of Jerry's Nose. The community of Abrahams Cove including Main Street. The community of Lower Cove (Port au Port Peninsula).	211					
30	PICCADILLY: The community of Piccadilly including Piccidally Bottom; and Piccadilly Head.	305					
31	WEST BAY: The community of West Bay.	188					
32	WINTERHOUSE and BLACK DUCK BROOK: The community of Winterhouse. The community of Black Duck Brook.	94					
33	LOURDES: Clam Bank Cove Road; Father Peneault's Road; Main Street (Odd and even numbers 1 to 76); Patrick's Lane; Sam's Road; Smith's Lane; and West Bay Hill.	197					
34	LOURDES: Beach Road; Bungay's Lane; Drakes Lane; Ivan's Lane; Main Street (Odd and even numbers 77 to 220); Rioux Lane; Snooks Lane; and Young's Lane.	198					
35	THREE ROCK COVE: The community of Three Rock Cove.	127					
36	MAINLAND: The community of Mainland.	255					
37	CAPE ST. GEORGE and DE GRAU: The community of Cape St. George including Lagatdu Road; Mountain View Lane; Oceanview Drive (Odd and even numbers 969 to 1691); and Seashore Lane. De Grau: Cornect's Road; Felix Lane; and Roderick's Road.	196					
38	DE GRAU: Benoit's Lane; Chaisson's Lane; Lemoine's Lane; Memory Lane; Oceanview Drive (Odd and even numbers 684 to 968); Rouzes Lane; Simon's Lane; and Spruce Lane.	200					
39	MARCHES POINT and RED BROOK: The community of Marches Point including Oceanview Drive (Odd and even numbers 197 to 524). The community of Red Brook including Loretto Road; and Oceanview Drive (odd and even numbers 525 to 683).	199					
40	SHEAVES COVE: The community of Sheaves Cove.	90					

	ELECTORAL DISTRICT OF STEPHENVILLE - PORT AU PORT: OFFICIAL RESULTS													
No.	Poll	Eligible Vot	Ballots Counted											
		Revised 2021 List	Number of Swear Ins at the Polls	AYLWARD, Kevin LIB	RUBY, Jamie NDP	WAKEHAM, Tony PC	Rejected Ballots	Total Ballots						
1	Advance Poll	9,521	101	368	27	561	3	959						
2	Special Ballots	9,618	-	1,206	76	1,920	14	3,216						
				1,574	103	2,481	17	4,175						

#### **ELECTORAL DISTRICT OF STEPHENVILLE - PORT AU PORT VOTER TURNOUT RESULTS**

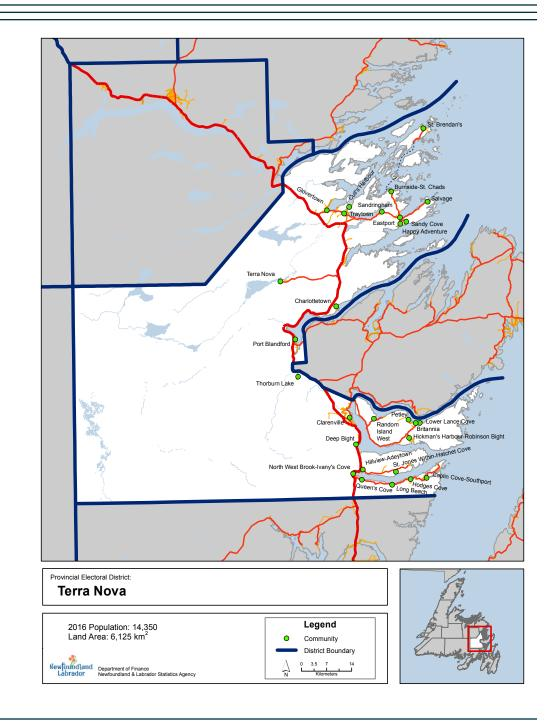
No.	Polling Division	No. of Electors	Advance Polls	Special Ballot Round One	Special Ballot Round Two	Total Voted	Turnout (%)
01	Stephenville - Port au Port	309	28	23	90	141	45.63%
02	Stephenville - Port au Port	348	33	59	63	155	44.54%
03	Stephenville - Port au Port	272	28	11	65	104	38.24%
04	Stephenville - Port au Port	268	49	27	70	146	54.48%
05	Stephenville - Port au Port	238	38	28	78	144	60.50%
06	Stephenville - Port au Port	282	24	11	77	112	39.72%
07	Stephenville - Port au Port	286	44	25	59	128	44.76%
08	Stephenville - Port au Port	290	38	22	67	127	43.79%
09	Stephenville - Port au Port	279	38	26	47	111	39.78%
10	Stephenville - Port au Port	247	39	19	50	108	43.72%
11	Stephenville - Port au Port	240	20	16	54	90	37.50%
12	Stephenville - Port au Port	304	37	15	67	119	39.14%
13	Stephenville - Port au Port	308	29	21	60	110	35.71%
14	Stephenville - Port au Port	294	46	30	93	169	57.48%
15	Stephenville - Port au Port	253	38	41	75	154	60.87%
16	Stephenville - Port au Port	310	32	30	71	133	42.90%
17	Stephenville - Port au Port	242	56	17	65	138	57.02%
18	Stephenville - Port au Port	241	22	19	67	108	44.81%
19	Stephenville - Port au Port	374	38	58	117	213	56.95%
20	Stephenville - Port au Port	293	23	26	104	153	52.22%
21	Stephenville - Port au Port	298	19	23	108	150	50.34%
22	Stephenville - Port au Port	270	35	25	87	147	54.44%
23	Stephenville - Port au Port	297	22	25	100	147	49.49%
24	Stephenville - Port au Port	228	17	10	87	114	50.00%
25	Stephenville - Port au Port	164	3	6	55	64	39.02%

#### **ELECTORAL DISTRICT OF STEPHENVILLE - PORT AU PORT VOTER TURNOUT RESULTS**

No.	Polling Division	No. of Electors	Advance Polls	Special Ballot Round One	Special Ballot Round Two	Total Voted	Turnout (%)
26	Stephenville - Port au Port	206	15	11	72	98	47.57%
27	Stephenville - Port au Port	229	9	12	86	107	46.72%
28	Stephenville - Port au Port	269	19	15	80	114	42.38%
29	Stephenville - Port au Port	213	34	8	36	78	36.62%
30	Stephenville - Port au Port	303	34	3	40	77	25.41%
31	Stephenville - Port au Port	186	14	3	49	66	35.48%
32	Stephenville - Port au Port	94	1	0	20	21	22.34%
33	Stephenville - Port au Port	202	1	6	44	51	25.25%
34	Stephenville - Port au Port	207	3	2	68	73	35.27%
35	Stephenville - Port au Port	126	2	1	41	44	34.92%
36	Stephenville - Port au Port	267	6	5	95	106	39.70%
37	Stephenville - Port au Port	230	6	5	115	126	54.78%
38	Stephenville - Port au Port	201	9	3	56	68	33.83%
39	Stephenville - Port au Port	196	3	0	36	39	19.90%
40	Stephenville - Port au Port	95	5	5	26	36	37.89%

# POLLING DIVISION RECAPITULATION OF VOTES FOR THE ELECTORAL DISTRICT OF TERRA NOVA

February 13, 2021 Provincial General Election



#### **ELECTORAL DISTRICT OF TERRA NOVA: SUMMARY OF POLLING DIVISIONS**

Total Number of Registered Electors in District: 10,057						
Poll	Boundary Descriptions	Registered Electors				
1	SOUTHPORT, BUTTER COVE and GOOSEBERRY COVE (Trinity Bay): The communities of Southport, Butter Cove and Gooseberry Cove.	179				
2	LITTLE HEARTS EASE: The community of Little Hearts Ease.	208				
3	HODGE'S COVE and CAPLIN COVE (Trinity Bay): The community of Hodge's Cove including Beach Road; Brookside Road; Cemetery Road; Country Road; Drover's Road; Front Road; Garden Road; Main Road; Mill Road; Peddle's Lane; Perlican Point; Riverside Road; Samuel's Road; and Smith's Lane. The community of Caplin Cove.	261				
4	QUEEN'S COVE and LONG BEACH: The communities of Queen's Cove and of Long Beach.	139				
5	GOOBIES, NORTH WEST BROOK and IVANY'S COVE: Goobies North Road (The northern portion of Goobies North Road approximately .5 kilometres from the intersection of Goobies North Road and the Trans-Canada Highway). The community of North West Brook including Blackbrook Drive; Cabot Road; Cabot Road North; Cabot Road South; Harbour Drive; Main Road (Also known as Route 204); and Station Road. The community of Ivany's Cove including Main Road.	164				
6	HATCHET COVE and ST. JONES WITHIN: The communities of Hatchet Cove and St. Jones Within.	104				
7	HILLVIEW: The community of Hillview including Benson's Lane; Brook Place; Cable Road; Church Road; Dark Hole Road; Farm Road; Harbour Drive; James Lane; Lydia's Trail; Main Road; Old Mill Road; Sailors Hill; Short Road; and Watton's Lane.	213				
8	DEEP BIGHT and ADEYTOWN: The community of Deep Bight including Beach Path; Church Road; Farm Road; Main Road; and Old Mill Road. The community of Adeytown including Harbour Drive (Also known as Main Road); Old Cabot Road; and Old Mill Road.	144				
9	CLARENVILLE: Gilbert Avenue; High Birchy Crescent; Jubilee Court; Memorial Drive (Even and odd numbers 314 to 439); Prince Street; Random Crescent; and Viking Place.	357				
10	CLARENVILLE: Alexander Street; Cholock Place; Cormack Drive; Drover Place; Emerald Avenue; Mercer Avenue; Municipal Square; Park Avenue; Ross Place; and Smith Place.	343				
11	CLARENVILLE: Baggs Place; Bayview Road; Bayview Road Extension; Best Avenue; Brookside Drive; Cowin Place; Crewe Place; Danielle Place; Elizabeth Place; Gulliford's Lane; Jacqueline Avenue; Maple Avenue; Marine Drive (Even and odd numbers 210 to 271); Patey Place; Rodway Place; Tilley's Road; and Valley Road.	360				
12	CLARENVILLE: Anthony Place; Balsom Street; Balsom Street Extension; Bourne Place; Bursey Place; Country Road; Dalton Place; Gillett Place; Ivanhoe Place; Lethbridge Place; Marine Drive (Even and odd numbers 102 to 200); Memorial Drive (Odd and Even Numbers 241 to 279); Old Church Road; Richard Road; Samuel Place; Thorburn Place; Trinity Crescent; Valleyview Heights; Vardy's Avenue; Wilson Avenue; and Windy Mountain Road.	299				

#### **ELECTORAL DISTRICT OF TERRA NOVA: SUMMARY OF POLLING DIVISIONS** Total number of Polling Divisions in District: 42 Total Number of Registered Electors in District: 10,057 **Boundary Descriptions** Registered Electors CLARENVILLE: Adeyville Road; Elliott Place; Gardner Place; Harbourview Avenue; Marine Drive (Odd and even numbers 1 to 52); Memorial Drive (Even and odd numbers 24 to 128); Mountainview Heights; Oceanview Drive; Poplar Road; Seawards Lane; Stanley's Crescent; Strongs Road; Sum-275 merville Heights; Torraville Place; and Warrick's Road. CLARENVILLE: Ben Nevis Place; Cabot Place; Hebron Place; Jean d'Arc Place; Legion Road (Including Clarenville Retirement Centre, 13 Legion Road); Marine Drive (Even and odd numbers 54 to 100); Memorial Drive (Even and odd numbers 130 to 204); Old Mill Road; Swan Avenue (Including Inter-486 Faith Seniors Apartments, 15 Swan Avenue); Terra Nova Drive; Thompson Street; and Whiteway Place (Including Cozy Quarters, 13 Whiteway Place). CLARENVILLE: Hibernia Drive; Leslie Street; Manitoba Drive (including Dr. G. B. Cross Memorial Hospital and Dr. Albert O'Mahony Memorial Manor, 67 Manitoba Drive); Memorial Drive (odd and even numbers 289 to 312); Moores Road (including Kingwood Manor, 9 Moores Road and Hawthorne 298 Manor, 28 Moores Road); Pearce Place; Pleasant Street; Wells Place; and White Rose Place. SHOAL HARBOUR: Adams Place; Aspen Lane; Balbo Drive (Even and odd numbers 126 to 291); Barbour Place; Barside Road; Blundon Drive; James Lane; King's Crescent; King's Extension; Lori Ann Place; Mills Siding; Percy Drive; Richwood Hills; Ridgewood Crescent; Shaleview Crescent; Simmons 363 Place: and Wiseman's Road. SHOAL HARBOUR: Balbo Drive (Odd and even numbers 1 to 125); Beach Road; Clearview Drive; Drake's Head Road; Fairview Court; Forest Road; For-298 est Road Extension; Island View Drive; Island View Point; Meade View Road; Pardy Place; Pitcher Place; and Seaview Court. SHOAL HARBOUR: Alderberry Court; Clyde Avenue; Glenview Estates; Greenview Drive; Huntley Drive; Mattco Crescent; Myra Place; Raymond Drive; 18 425 Ridgeview Place; Sandy Street; Sheppard Place; Taverner Place; Thomas Place; and Tuck Place. SHOAL HARBOUR: Barnes Road; Birchcrest Road; Butler Crescent; Church Road; Church Road Extension; Gregory Drive; Harbour Drive (Odd numbers 1 to 73, even numbers 2 to 76, the portion of Harbour Drive north of the Shoal Harbour Bridge); Highland Drive; Ivany Place; Palmer's Lane; and 242 Spruceland Drive. SHOAL HARBOUR: Bare Mountain Road; Bridgemount Crescent; Brogan Place; Cedar Crescent; Clearwater Drive; Harbour Drive (odd numbers 75 to 127, even numbers 78 to 170, the portion of Harbour Drive south of the Shoal Harbour Bridge); Hunt's Hill; Parkside Crescent; Riverview Drive; River-377 view Extension; Shoal Harbour Drive; Sunset Drive; Syenite Road; and Thistle Place. SNOOK'S HARBOUR, ASPEN BROOK, ELLIOTT'S COVE and RANDOM HEIGHTS: The community of Snook's Harbour. The community of Aspen Brook. 21 210 The community of Elliot's Cove. The community of Random Heights including Highway 231; and Random Brook Road. 165 22 LADY COVE and WEYBRIDGE: The communities of Lady Cove and Weybridge. HICKMAN'S HARBOUR and ROBINSON BIGHT: The community of Hickman's Harbour (including Miraquinn Hilltop Manor). The community of Robin-23 293 son Bight. BRITANNIA and LOWER LANCE COVE: The communities of Britannia and Lower Lance Cove. 24 138 PETLEY: The community of Petley. 99

#### **ELECTORAL DISTRICT OF TERRA NOVA: SUMMARY OF POLLING DIVISIONS** Total number of Polling Divisions in District: 42 Total Number of Registered Electors in District: 10,057 **Boundary Descriptions** Registered Electors PORT BLANDFORD: Camp Pond (Cabin area); Clouters Road; Greenings Avenue; Hann's Lane; Heaney's Flat; Heaney's Flat East; Howe's Point; Legion Road; Main Street (Even and odd numbers 178 to 500); Rock Cut Road; Spruce Hill Court; Spruce Ridge Court; Thorburn Lake (Cabin area); Water 226 Street North; Water Street South; Water Street North Extension; and Webbers Cul De-Sac. PORT BLANDFORD: Ballfield Road; Blackmores Road; Blackmores Road Extension; Bunyan's Cove Road; Chatman's Avenue; Clode Sound Drive; Church Road; Eagles Landing; Eagles Landing North; Eagles Landing South; Garretts Road; Harris' Road; Hobb's Road; Holloway's Avenue; Holloway's 200 27 Subdivision; Main Street (Even and odd numbers 2 to 162); Muddy Brook Road; Prices Road; Radar Road; Rock Cut Road; Rodger's Road; School Road; Southern Shore Drive; Stead's Road; and Trans-Canada Highway (From Blackmore's Road heading west, civic numbers 500 to 600). CHARLOTTETOWN (Bonavista Bay): The community of Charlottetown including Abbotts Bank; Byran's Hole Road; Cove Place; Grandview Road; Main 197 28 Street; New Line Hill; and Wharf Road. TERRA NOVA: The Town of Terra Nova including Church Place; Cool Breeze Lane (Also known as Boulevard St. Jean / Private Road); Farm Road; Farm Road Extension; Forge Lane; Lilly Brook Road; Old Cove Loop; Pine Tree Road; Pond View; River Road; Shady Lane; Swimming Pond Place; Terra Nova 81 Road: The Loop Road: and Three Pond Place. GLOVERTOWN: Alexander Crescent (Formerly known as Alexander Drive, Hillside Drive, and Birchview Drive); Blueberry Place; Clearview Crescent; Gordons Road; Main Street (Including ABUCHI independent seniors complex); Station Road (Including Oram's Birchview Manor, 200 Station Road); 341 Steadyview Drive; and Trans-Canada Highway. GLOVERTOWN: Bayview Heights; Brookside Road; Butts Lane; Crewes Road; Genges Road; Hawkins Road; and Main Street North (Odd and even num-311 31 bers 169 to 479). GLOVERTOWN: Alderwood Drive; Campbell Place; Future Street; Jolie Vue Drive; Juniper Drive; MacDonald Place; Main Street North (Odd and even 301 32 numbers 1 to 168); Salt Water Lane; Skiffingtons Road; Sparkes Avenue; Spruce Avenue; Terra View Drive; Townview Drive; and Willow Ridge Road. GLOVERTOWN: Angle Brook Road; Centennial Street; Eagles Landing Place; Hillview Heights; Hillview Heights Extension; James Lane; Janes Avenue; Main Street South (Odd and even numbers 1 to 20); Memorial Street; Penney Bridge Road; Penneys Brook Road; Pinetree Road; Priscilla Drive; Ralphs | 271 Road; Randells Avenue; Riggs Road; Riverside Road West; Riverview Road; Strouds Road; Sweetapple Cove Road; and Wells Road. GLOVERTOWN: Aspen Valley Lane; Harris Road; Main Street South (Even and odd numbers 22 to 344 including Stroud's Apartment, 202 Main Street South Bay Watch Manor, 132 to 140 Main Street South and Eagle Landing Cottages 97 Main Street South); Pikes Road; Riverside Road East; and 315 Sweetapple Terrace. TRAYTOWN and CULLS HARBOUR: The Town of Traytown including Alderwood Lane; Aspen Drive; Balsam Lane; Bayview Lane; Birch Lane; Cedar Lane; Cherry Hill; Fir Lane; Juniper Crescent; Main Street; Maple Lane; Pinetree Road; Poplar Lane; Spruce Road; and Traytown Access Road. The com-263 munity of Culls Harbour including Main Street. SANDRINGHAM: The Town of Sandringham including Branch Road; Chaytor's Lane; Church Lane; Hapgood's Place; Main Street; Mill Path; Samson's 173 Avenue; and White's Boulevard.

#### **ELECTORAL DISTRICT OF TERRA NOVA: SUMMARY OF POLLING DIVISIONS** Total number of Polling Divisions in District: 42 Total Number of Registered Electors in District: 10,057 **Boundary Descriptions** Registered Electors EASTPORT: The Town of Eastport including Alkeith Drive; Babstocks Lane; Bank Road; Baxter Drive; Beach Road; Burdens Road; Burry's Lane; Church Street; Clay Cove Road; Crisbys Lane; Dykes Road; Erics Road; Hobbs Road; Lanes Road; Legetter's Lane; Legion Road; Main Street (Including Eastport 342 Peninsula Interfaith Citizen's building, 37 Main Street); Mosses Road East; Mosses Road West; Northside Road; Penneys Drive; Ralph Drive; Samsons Road; Sandy Cove Road; Second Street Main; Squire's Road; Tulk's Road; and Yetman's Road. HAPPY ADVENTURE: The Town of Happy Adventure including Babstock's Lane; Church Road; Easton's Lane; G.W. Brown's Island; Hall Road; Harbour View Road; Loop Road; Main Street; Meadow Road; Moss' Road; Old Farm Road; Old School Road; Plant Road; Pond Road; Powell's Cove Road; Sandy 157 Cove Road; Squires Lane; and Turner's Crescent. SANDY COVE (Bonavista Bay): The Town of Sandy Cove including Barbour Avenue; Billy Straits Place; Down Below Road; Mill Road; Sandy Cove Road; 106 and Tom King Boulevard. SALVAGE: The Town of Salvage including Backside Road; Beach Road; Browns Road; Burden's Point; Heffern's Road; Island View Road; Mountain View 119 Road; Penney's Road; Route 320; and Sunday Avenue. BURNSIDE and ST. CHADS: The communities of Burnside and St. Chads. 76 41 ST. BRENDAN'S: The Town of St. Brendan's including Dock Cove; Hayward's Cove; Shalloway Cove; Shalloway Cove Road; and Shoal Cove. 138

	ELECTORAL DISTRICT OF TERRA NOVA: OFFICIAL RESULTS										
No.	Poll	Eligible Vot	Ballots Counted								
		Revised 2021 List	Number of Swear Ins at the Polls	ANONSEN, Anne Marie NDP	DENTY, Steve LIB	PARROTT, Lloyd K.	Rejected Ballots	Total Ballots			
1	Advance Poll	9,946	62	17	352	303	0	672			
2	Special Ballots	10,057	-	156	1,971	2,534	22	4,683			
				173	2,323	2,837	22	5,355			

#### **ELECTORAL DISTRICT OF TERRA NOVA VOTER TURNOUT RESULTS** No. of Advance Special Ballot Special Ballot Turnout (%) **Polling Division** No. **Total Voted** Polls Round One Round Two Electors Terra Nova 64.10% Terra Nova 55.25% Terra Nova 63.24% Terra Nova 54.55% 55.68% Terra Nova 66.07% Terra Nova Terra Nova 71.84% Terra Nova 60.26% Terra Nova 60.75% Terra Nova 65.57% Terra Nova 59.95% 45.23% Terra Nova 50.00% Terra Nova 57.81% Terra Nova 43.65% Terra Nova Terra Nova 55.44% Terra Nova 52.60% 64.71% Terra Nova 53.23% Terra Nova 64.66% Terra Nova Terra Nova 46.15% Terra Nova 44.64% 49.49% Terra Nova

Terra Nova

Terra Nova

38.57%

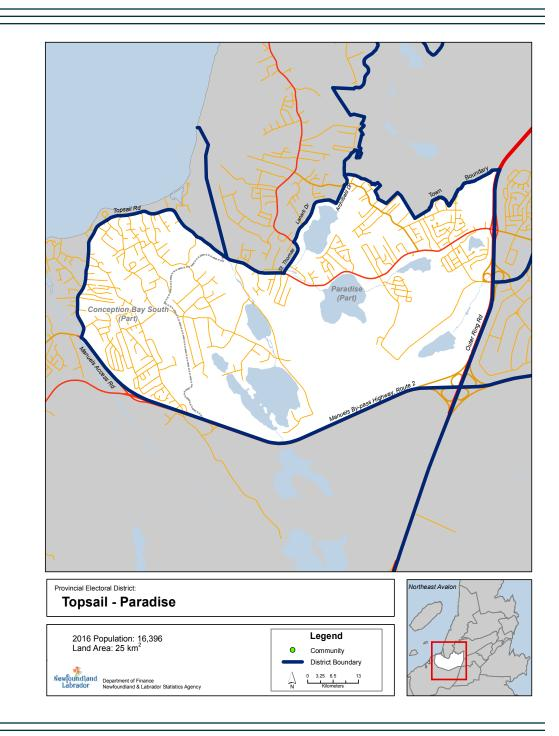
32.71%

## ELECTORAL DISTRICT OF TERRA NOVA VOTER TURNOUT RESULTS

No.	Polling Division	No. of Electors	Advance Polls	Special Ballot Round One	Special Ballot Round Two	Total Voted	Turnout (%)
26	Terra Nova	237	1	16	124	141	59.49%
27	Terra Nova	213	0	9	103	112	52.58%
28	Terra Nova	197	2	7	75	84	42.64%
29	Terra Nova	90	0	13	50	63	70.00%
30	Terra Nova	339	27	49	91	167	49.26%
31	Terra Nova	314	24	28	63	115	36.62%
32	Terra Nova	308	34	54	81	169	54.87%
33	Terra Nova	273	31	39	74	144	52.75%
34	Terra Nova	322	21	55	73	149	46.27%
35	Terra Nova	275	11	18	124	153	55.64%
36	Terra Nova	175	2	10	36	48	27.43%
37	Terra Nova	359	9	13	131	153	42.62%
38	Terra Nova	158	0	13	49	62	39.24%
39	Terra Nova	105	0	8	33	41	39.05%
40	Terra Nova	121	1	5	34	40	33.06%
41	Terra Nova	74	2	4	24	30	40.54%
42	Terra Nova	147	0	1	80	81	55.10%

POLLING DIVISION
RECAPITULATION OF VOTES
FOR THE ELECTORAL DISTRICT OF
TOPSAIL - PARADISE

February 13, 2021 Provincial General Election



## **ELECTORAL DISTRICT OF TOPSAIL - PARADISE: SUMMARY OF POLLING DIVISIONS**

	Total Number of Registered Electors in District: 10,977						
Poll	Boundary Descriptions	Registered Electors					
1	PARADISE: Cloudberry Drive (Odd and even numbers 13 and greater); Daniberry Place; Hollyberry Drive; Hudsonberry Drive; Jonesberry Crescent; and Shelby Street (Including Karwood Cabins, 23 Shelby Street).	342					
2	PARADISE: Cloudberry Drive (Even and odd numbers 2 to 12); Cormorant Place; Crane Street; Foxglove Street; Hummingbird Road; Karwood Drive (Including Karwood Retirement Retreat, 39 Karwood Drive); Kestrel Drive; Market Place Way; Saffron Street; Sanderling Place; and Silver Birch Crescent.	312					
3	PARADISE: Eider Place; Flamingo Drive; Goldfinch Drive; Mary Ann Place; Merganser Avenue; Mockingbird Drive; and Yellow Wood Drive.	295					
4	PARADISE: Eagle Street; Hector Place; Imogene Crescent; Mastiff Place; Merlyn Drive; Merlyn Place; and Ungava Street.	309					
5	PARADISE: Aurora Place; Carrisbrooke Place; Harp Place; Porteus Place; and Ranger Avenue.	231					
6	PARADISE: Discovery Crescent; Kemerton Place; Osprey Place; and Trails End Drive.	310					
7	PARADISE: Husseys Road; Islington Place; Kipawa Drive; Milton Road; Robert's Heights; and Woodville Road.	260					
8	PARADISE: Donna Road; Elmer Place; Gail Place; Grandview Avenue; Gregg Avenue; Heightview Drive; Mallow Drive (Even and odd numbers 1 to 7, including the Tuckamore Centre); Sunvalley Drive; and Toslo Street.	353					
9	PARADISE: Barchester Street; Beresford Place; Fred W. Brown Drive; Lancefield Street; Paradise Road (Even numbers 50 to 106, from the intersections of Mallow Drive to Archibald Drive and odd numbers 63 to 123, from the intersections of Milton Road to Camrose Drive); Pleasantview Avenue; and Stormont Street.	301					
10	PARADISE: Paradise Road (Even numbers 8 to 56, from the intersections of Topsail Road to Milton Road and odd numbers 1 to 61, from the intersections of Topsail Road to Mallow Drive); and Topsail Road (Even numbers 1354 to 1556 from the Outer Ring Road overpass to Irving Drive, odd numbers 1365 to 1621 from the Outer Ring Road overpass to McNamara Drive).	220					
11	PARADISE: Adams Pond Road; Bernard Drive; Camrose Drive (Even numbers 2 to 10); Dina Place; Inwood Crescent; Janal's Road; Paradise Road (Even numbers 108 to 238, from the intersections of Woodville Road to Camrose Drive, odd numbers 123 to 255 from the intersections of Pleasantview Avenue to Archibald Drive); Venton Place; and Virden Place.	236					
12	PARADISE: Drover's Road; Gosse's Road; Harcourt Road; Irving Drive; Sheppard Place; and Topsail Road (Even numbers 1560 to 1604, from Irving Drive to Clearview Heights).	248					
13	PARADISE: Bremigen's Boulevard (Commercial area); Burnaby Street; Devaughn Street; Kenmount Road (Even numbers 1180 and higher, odd numbers 1187 and higher, to the intersection of Kenmount Road and McNamara Road); Kinkora Street; Maverick Place (Commercial area); McNamara Drive (Commercial area); Panoramic Place; Pollard Avenue (Commercial area); Ravenwood Crescent; Tipperary Street; and Tiverton Street.	291					

#### **ELECTORAL DISTRICT OF TOPSAIL - PARADISE: SUMMARY OF POLLING DIVISIONS** Total number of Polling Divisions in District: 37 Total Number of Registered Electors in District: 10,977 **Boundary Descriptions** Registered Electors PARADISE: Castle Heights; Clearview Heights; Hartland Avenue; Mary Joe's Lane; Mount Gregory Place; Octagon Heights; Paddy Kay Drive; Tilting 297 14 Place; and Topsail Road (Even numbers 1620 to 1708, from Clearview Heights to Stanhope Drive). PARADISE: Anguille Avenue; Blomidon Street; Kilburn Avenue; Lanark Drive (Even and odd numbers 292 and higher, including Vista Gardens Condominiums, 292 Lanark Drive); Mallow Drive (Even numbers 112 to 174, odd numbers 115 to 177); Marble Avenue; Mount Sawyer Place; Mount 330 Sylvester Place; and Thatcher Place. PARADISE: Blue Jay Place; Glendarek Drive; Harmony Street; Logan Street; Ossington Street; Quinton Place; and Stanhope Drive. 275 PARADISE: Alma Avenue; Corcoran's Road; Croydon Street; Damien Street; Greenfield's Place; Kate Marie Place; Leah Way; Skeffington Place; Spracklin Boulevard (Odd and even numbers 1 to 36); and Topsail Road (Odd numbers 1641 to 1939, from McNamara Drive to Topsail Pond Road, including 373 Meadow Creek Retirement Centre, 1895 Topsail Road). PARADISE: Angela Place; Archibald Drive (Odd numbers 1 to 35); Callaghan Place; Carlingford Street; Christopher Street; Lakewynds Drive; Lanark Drive (Even numbers 2 to 170); Nicholas Place; Rockcliffe Place; St. Thomas Line (Even numbers 2 to 52); Tanya Place; and Topsail Road (Even numbers 2 to 52 332 bers 1714 to 1832, from Stanhope Drive to St. Thomas Line). CONCEPTION BAY SOUTH / PARADISE: Conception Bay South: Belle Isle Place; Boggans Lane; Boggans Meadow; Boggans Place; Frog Pond Road; Geehan Drive; and Topsail Road (Odd numbers 2141 to 2377, the southern side of Topsail Road from the intersections Topsail Pond Road to Millers Road). 210 PARADISE: Topsail Road (Odd numberss 1961 and 1973). CONCEPTION BAY SOUTH: Allans Line; Birchwood Place; Brighton Place; Driftwood Place; Mainsail Drive; Millers Road; Muncarter Place; Rosalie 331 20 Place; Serenity Lane; and Somerville Meadows. CONCEPTION BAY SOUTH: Abigail Place; Annies Place; Arbor Place; Bailey Place; Barnes Lane; Barnes Place; Hickman Place; Lupin Place; Monument Road; Topsail Heights; Topsail Manor Estates; Topsail Road (Odd numbers 2381 to 2409, from Millers Road to Monument Road); and Topsail View 338 Park. CONCEPTION BAY SOUTH: Church Terrace; Coniferous Road; Haleys Place; Jason Place; Metcalfes Lane; Montego Place; Rectory Road; Spruce Hill 252 22 Estates; Spruce Hill Place; Staffords Road; Topsail Road (Odd numbers 2469 to 2553, from Spruce Hill Road to Fowlers Road); and Webster Place. CONCEPTION BAY SOUTH: Kingswood Drive; Maple Street; Michelin Place; Parmiters Lane; Spruce Hill Road; and Topsail Road (Odd numbers 2413 to 322 23 2459, from Monument Road to Spruce Hill Road). CONCEPTION BAY SOUTH / PARADISE: Paradise: Angel's Road; Balsamwood Road; Dawe's Road; Ellington Close; Gentler Place; Halliburton Street (Odd and even numbers 1 to 55); Hansen Place; Kinder Drive; Round Pond Road; Vanellen Place; and Vineyard Drive. Conception Bay South: Blue 315 Spruce Drive; Halliburton Street (even and odd numbers 38 to 55); Lucston Avenue; Sandstone Street; and Thomston Avenue. CONCEPTION BAY SOUTH: Petawa Park; Southshore Drive; Sparrow Drive (Odd numbers 3 to 49, even numbers 8 to 48); Starrigan Place; and Windfall 25 253 Crescent.

#### **ELECTORAL DISTRICT OF TOPSAIL - PARADISE: SUMMARY OF POLLING DIVISIONS** Total number of Polling Divisions in District: 37 Total Number of Registered Electors in District: 10,977 **Boundary Descriptions** Registered Electors CONCEPTION BAY SOUTH: Cardero Place; Carrigan Place; Chanterelle Drive (All even numbers); Cozumel Place; Sparrow Drive (Even numbers 52 to 241 26 92, odd numbers 63 to 81); Swansea Street (Even numbers 128 to 190); and Windemere Place (All odd numbers). CONCEPTION BAY SOUTH: Caledonia Place; Chanterelle Drive (Odd numbers 15 to 65); Chelsea Place; Swansea Street (Odd numbers 1 to 187, even 260 numbers 6 to 126); and Windemere Place (All even numbers). CONCEPTION BAY SOUTH: Cliffside Avenue; Riverside Avenue (Even numbers 6 to 12); Rockland Heights; Squires Avenue (All even numbers, odd num-275 28 bers 37 to 55); Sweetenwater Avenue (All even numbers, odd numbers 41 to 85); and Sweetenwater Crescent. CONCEPTION BAY SOUTH: Cambridge Crescent; Echostone Place; Hillview Avenue; Neils Line (Even numbers 28 and greater); Neils Line Extension; Riverside Avenue (Odd numbers 1 to 17, even numbers 26 and greater); Squires Avenue (Odd numbers 1 to 35); Sweetbridge Avenue; and Sweeten-232 water Avenue (Odd numbers 1 to 39). CONCEPTION BAY SOUTH: Access Place; Denford Estates; Ewings Road; Garland Place; Javelin Place; Manuels Access Road (The north-east side of Manuels Access Road); Neils Line (All odd numbers, even numbers 2 to 14); Neils Line Extension (Even number 10 to 38); Partridge Place; Quartz 328 Place; Topsail Road (Odd numbers 2623 to 2733); Treeland Place; Wheeler Place; and Wylies Place. CONCEPTION BAY SOUTH: Andlorlyn Place; Cabot Road; Hierlihys Place; Richs Place; Sailview Place; and Swansborough Heights. 284 CONCEPTION BAY SOUTH: Dogwood Place; Fowler's Road (Odd Numbers 1 to 159, even numbers 2 to 148, both sides of Fowlers Road from Topsail Road to Neils Line Extension); Hershey Place; Hidden Meadows; Maple Ridge Place; Pecan Lane; Silverwood Drive; Somerset Place; Topsail Road (Odd 348 numbers 2569 to 2621, from Fowlers Road to Richs Place); Uplands Road; View Lane; and Woodpath Road. CONCEPTION BAY SOUTH: Earlston Avenue; Fowler's Road (Odd numbers 161 to 369, even numbers 166 to 376, both sides of Fowlers Road from 352 Neils Line Extension to the CBS Bypass); Kirkston Avenue; and Valleyview Crescent. CONCEPTION BAY SOUTH: Blackstrap Path; Blackstrap Place; Breeze Place; Caines Place; Horizon Place; Little Bell Place; Mariliz Place; Stratton Place; 34 278 and Tampa Drive. PARADISE / CONCEPTION BAY SOUTH: Paradise: Ballyshannon Street; Buckingham Drive (Even numbers 112 to 354 and odd numbers 121 to 315); Cardinal Crescent; Everest Street; Greenvalley Lane; Joshua Street; Ortega Drive; Shelburne Street; Sherbrooke Street; and Tranquil Place. Conception | 318 Bay South: Buckingham Drive (Odd numbers 1 to 85, even numbers 2 to 100). 339 36 PARADISE: Shalloway Place; Stoke's Road; Three Island Pond Road; and Topsail Pond Road. PARADISE: Alberton Drive; Canary Place; Carberry Place; Duff's Crescent; Hampton Place; Hermitage Place; Pattison Street; Ryder Place; Sgt. Donald 37 386 Lucas Drive (Also known as Sandringham Drive); Spracklin Boulevard (Odd and even numbers 37 and higher); and Trenton Drive.

	ELECTORAL DISTRICT OF TOPSAIL - PARADISE: OFFICIAL RESULTS										
No.	Poll	Eligible Vot	Ballots Counted								
		Revised 2021 List	Number of Swear Ins at the Polls	BURT, Kathleen Ellen NDP	CARTER. Ken LIB	DINN, Paul C. PC	Rejected Ballots	Total Ballots			
1	Advance Poll	10,768	164	99	755	729	4	1,587			
2	Special Ballots	10,977	-	341	1,770	2,307	98	4,516			
				440	2,525	3,036	102	6,103			

#### **ELECTORAL DISTRICT OF TOPSAIL - PARADISE VOTER TURNOUT RESULTS**

No.	Polling Division	No. of Electors	Advance Polls	Special Ballot Round One	Special Ballot Round Two	Total Voted	Turnout (%)
01	Topsail - Paradise	356	34	45	140	219	61.52%
02	Topsail - Paradise	341	41	89	91	221	64.81%
03	Topsail - Paradise	326	42	43	114	199	61.04%
04	Topsail - Paradise	323	35	22	86	143	44.27%
05	Topsail - Paradise	233	23	21	53	97	41.63%
06	Topsail - Paradise	334	32	42	111	185	55.39%
07	Topsail - Paradise	281	30	27	82	139	49.47%
08	Topsail - Paradise	359	48	31	90	169	47.08%
09	Topsail - Paradise	331	42	29	86	157	47.43%
10	Topsail - Paradise	227	32	13	55	100	44.05%
11	Topsail - Paradise	235	23	16	52	91	38.72%
12	Topsail - Paradise	258	37	26	66	129	50.00%
13	Topsail - Paradise	308	40	12	104	156	50.65%
14	Topsail - Paradise	316	36	42	87	165	52.22%
15	Topsail - Paradise	363	43	47	133	223	61.43%
16	Topsail - Paradise	306	47	20	101	168	54.90%
17	Topsail - Paradise	289	44	37	91	172	59.52%
18	Topsail - Paradise	357	49	44	100	193	54.06%
19	Topsail - Paradise	219	28	24	68	120	54.79%
20	Topsail - Paradise	338	59	52	89	200	59.17%
21	Topsail - Paradise	355	59	19	101	179	50.42%
22	Topsail - Paradise	262	42	25	83	150	57.25%
23	Topsail - Paradise	330	56	50	103	209	63.33%
24	Topsail - Paradise	340	40	56	125	221	65.00%
25	Topsail - Paradise	268	27	49	76	152	56.72%

### **ELECTORAL DISTRICT OF TOPSAIL - PARADISE VOTER TURNOUT RESULTS** Special Ballot Special Ballot No. of Advance Total Voted Turnout (%) Polling Division No. Polls Round One Round Two Electors Topsail - Paradise 53.78% Topsail - Paradise 50.55% Topsail - Paradise 58.16% Topsail - Paradise 64.34% Topsail - Paradise 50.91% Topsail - Paradise 44.72% 52.49% Topsail - Paradise Topsail - Paradise 61.74% Topsail - Paradise 65.10% Topsail - Paradise 56.50%

Topsail - Paradise

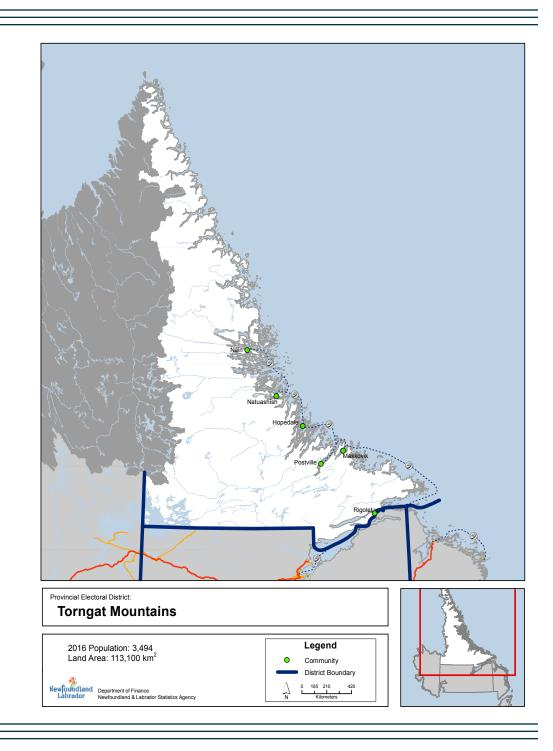
Topsail - Paradise

60.16%

64.85%

# POLLING DIVISION RECAPITULATION OF VOTES FOR THE ELECTORAL DISTRICT OF TORNGAT MOUNTAINS

February 13, 2021 Provincial General Election



### **ELECTORAL DISTRICT OF TORNGAT MOUNTAINS: SUMMARY OF POLLING DIVISIONS** Total number of Polling Divisions in District: 7 Total Number of Registered Electors in District: 2,133 **Boundary Descriptions** Registered Poll Electors RIGOLET: The Town Of Rigolet Including Allen's Midtown Road; Blakes Waterfront Street; Campbells Cul-De-Sac; Coopers Path; Flowers Kitchenhill 1 226 Road; Palliser's Loop; Pierre Marcoux Road; Pottle's Oceanview Crescent; Riches Seashore Drive; Shiwak's Lane; and Wolfrey's Lakeview Drive. POSTVILLE: The Town Of Postville Including Flowers Portage Road; Highview Road; Husky Drive; Island Road; Jacques Road; Kipokkok Drive; Middle 2 144 Park Avenue; Park Road; Roses Lane; Sand Pit Road; Sawmill Road; Sunshine Road; and Waterview Road. NATUASHISH: The Community Of Natuashish Including Benuen Street; Katshinak Street; Mistenapeo Street; Noah Street; Nui Street; Piwas Street; 3 354 Rich Street; and Tshakapesh Street. HOPEDALE: The Town Of Hopedale Including Amaguk Road; American Road; Berry Road; Carpenter Drive; Carpenter's Loop; Center Avenue; Gears 394 4 Hill; Government Road; Grenfell Lane; Harbour Drive; Sitsik Place; Tuttuk Place; Water Street; and Winters Lane. MAKKOVIK: The Town Of Makkovik Including Andersen Street; Ellen's View Lane; Evergreen Lane; Harmony Road; Hettasch Road; Hillview Crescent; Jupp Lane; Laura's Lane; Laura's Lane Extension; Middle Drive; Mink Trap Road; Moravian Street; Ranger Bight Road; Seaview Crescent; Spruce Av-280 enue; Torsten Loop; and Willow Creek Lane. NAIN: Anaktalak Road; Blueberry Hill; Brook Road; Ikajuktauvik Road; Ikpialuk Street; Middle Path Road (Odd and even numbers 1 To 102); Pinguavik 359 Road; Sandbanks Road (Odd and even numbers 1 To 51); School Street; Tuktuk Street; and Ukalik Road. NAIN: Akpik Road; AlakKatik Road; Amaguk Street; Angel Street; Bridge Road; Harmony Place; Middle Path Road (From number 103 to the end of street); Morhardt Road; Nanuk Road; Northern Point; Okpik Road; Paungasi Place; Sandbanks Road (From number 52 to end of Street); Service Road; 376 and Sitsik Road.

	ELECTORAL DISTRICT OF TORNGAT MOUNTAINS: OFFICIAL RESULTS									
No.	Poll	Eligible Vot	Ballots Counted							
		Revised 2021 List	Number of Swear Ins at the Polls	EVANS, Lela M. PC	JOHNSON- CASTLE, Patricia NDP	RYAN, Devon LIB	Rejected Ballots	Total Ballots		
1	Advance Poll	2,134	3	65	0	0	0	65		
2	Special Ballots	2,133	-	355	37	16	6	414		
				420	37	16	6	479		

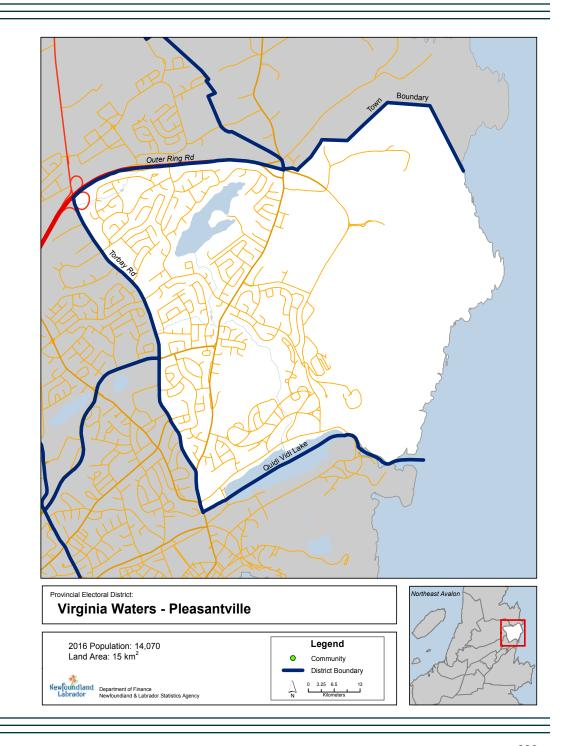
### **ELECTORAL DISTRICT OF TORNGAT MOUNTAINS VOTER TURNOUT RESULTS** Advance Special Ballot No. of Special Ballot Turnout (%) Polling Division Total Voted Polls Round One Round Two Electors **Torngat Mountains** 41.60% **Torngat Mountains** 31.51% **Torngat Mountains** 4.76% **Torngat Mountains** 29.93% **Torngat Mountains** 35.51% **Torngat Mountains** 20.60%

**Torngat Mountains** 

20.97%

POLLING DIVISION
RECAPITULATION OF VOTES
FOR THE ELECTORAL DISTRICT OF
VIRGINIA WATERS - PLEASANTVILLE

February 13, 2021 Provincial General Election



## **ELECTORAL DISTRICT OF VIRGINIA WATERS - PLEASANTVILLE: SUMMARY OF POLLING DIVISIONS**

Total number of Polling Divisions in District: 35

Total Number of Registered Electors in District: 10,393						
Poll	Boundary Descriptions	Registered Electors				
1	ST. JOHN'S: Cook's Lane; Gerard Place; Gregory Street; Julieann Place; Katie Place; Lucyrose Lane; and Marconi Place.	343				
2	ST. JOHN'S: East White Hills Road(The northern portion from the intersections of Harding Road to the Outer Ring Road); Eastland Drive; Eustace Lane; Harding Road; Logy Bay Road (Odd numbers 309 to 465, even numbers 402 to 510, from the intersections of Cambridge Avenue to the Outer Ring Road including number 459, East Point Landing Condominiums); Montague Street; Newfoundland Drive (Even numbers 2 to 20); Pepperrell Road; Robin Hood Bay Road; Sugarloaf Place; and Sugarloaf Road.	347				
3	ST. JOHN'S: Blake Place; McCallum Street; McGregor Street; and Virginia Place.	240				
4	ST. JOHN'S: Middleton Street; Newfoundland Drive (Even numbers 264 to 296); Pickmore Place; Pole Crescent; and Rutledge Crescent.	309				
5	ST. JOHN'S: Watson Crescent; and Watson Street.	355				
6	ST. JOHN'S: Drake Crescent; Glover Place; Newfoundland Court; and Newfoundland Drive (Even numbers 22 to 262, odd numbers 243 to 311, excluding St. John's Long Term Care Facility, 65 Newfoundland Drive).	385				
7	ST. JOHN'S: Alexander Place; Arnold's Loop; East White Hills (The southern portion from the intersections of The Boulevard to Harding Road); Janeway Place (Including Janeway Condominiums, 9 Janeway Place); Newfoundland Terrace; and Veteran's Road.	237				
8	ST. JOHN'S: Andrews Street; Augusta Court; Charter Avenue; Charter Court; Churchill Avenue (including Bennett House Apartments 66 Churchill Avenue); East Drive; George's Loop; Langley Road; Legion Road; Mitchell Place; Placentia Place; Roosevelt Avenue (Including Royal Canadian Caribou Legion Manor, 570 Roosevelt Avenue, Five-Nine Condominiums, 59 Roosevelt Avenue and Pleasantview Condominiums, 1 Roosevelt Avenue); Selfridge Road (Including Pepperrell Place, 10 Selfridge Road); and St. John's Place (Including Chelsea Place Apartments 11 and 15 St. John's Place).	462				
9	ST. JOHN'S: Ayre Place; Carnell Drive (That portion of Carnell Drive from the bridge to the intersection of Carnell Drive and The Boulevard); Florizel Place; Herder Place; Pleasantville Avenue; and The Boulevard (Including Rutledge Manor, 2 The Boulevard, and Regency Tower Apartments, 80 The Boulevard).	288				
10	ST. JOHN'S: Bally Haly Place; Burns Place; Carty Place; Kenna's Hill (Even numbers 12 to 24); Logy Bay Road (Even numbers 2 to 172, eastern portion from the intersections of Kenna's Hill to Macdonald Drive); March Street; O'Driscoll Place; Ross Road; St. Andrew's Place; and Taylor Place.	316				
	ST. JOHN'S: Dawe's Avenue; Derby Place; Elizabeth Avenue (The east section of Elizabeth Avenue from the intersection of Torbay Road to the intersection of Rumbolt Place); Logy Bay Road (Odd numbers 3 to 55, the west side of Logy Bay Road from the intersections of Kenna's Hill to Selfridge Road);					

O'Grady Street; Rumboldt Place; Tobin Crescent (Including Hillview Terrace Apartments, Building Number 2, 2 Tobin Crescent); and Torbay Road (Even numbers 8 to 154, from Kenna's Hill to MacDonald Drive, including Hillview Terrace Apartments: building number 1, 144 Torbay Road; building num-

ber 3, 148 Torbay Road; and building number 7, 154 Torbay Road).

## ELECTORAL DISTRICT OF VIRGINIA WATERS - PLEASANTVILLE: SUMMARY OF POLLING DIVISIONS

Total Number of Registered Electors in District: 10,393							
Poll	Boundary Descriptions	Registered Electors					
12	ST. JOHN'S: Cole Place; Ennis Avenue (Including Hillview Terrace Apartment, building number 11, 137 Ennis Avenue); Parsons Place; Parsons Road; Warren Place; and Warren Street.	350					
13	ST. JOHN'S: Conway Crescent; Hutton Road; Logy Bay Road (Odd numbers 73 to 161, the west side of Logy Bay Road from the intersections of Self-ridge Road to MacDonald Drive); O'Regan Place; O'Regan Road; and Winthrop Place.	319					
14	ST. JOHN'S: Dufferin Place; MacDonald Drive (Odd numbers 21 to 89, from Logy Bay Road to Torbay Road, including Hillview Terrace Appartments: building Number 10, 85 MacDonald Drive; building number 8, 89 MacDonald Drive; even numbers 34 to 76, from Logy Bay Road to Torbay Road); Slattery Road; St. Laurent Street; Wadland Crescent (Including Hillview Terrace Apartments: building number 4, 5 Wadland Crescent; building number 5, 9 Wadland Crescent; building number 6, 13 Wadland Crescent; and building number 9, 25 Wadland Crescent); and Wadland Terrace.	268					
15	ST. JOHN'S: Cassino Place; Fairwood Street; Inverness Place; Jervis Place; Lambert Place; Mabledon Place; Mountbatten Drive; and Tonbridge Place.	314					
16	ST. JOHN'S: Athlone Place; Chimo Place; Connaught Place ; Guzzwell Drive; and Maunder's Lane.	260					
17	ST. JOHN'S: Borden Street; Diefenbaker Street; Laurier Street; Powell Place; Vanier Street; and Walwyn Street.	314					
18	ST. JOHN'S: Bugler Place; Logy Bay Road (Odd numbers 197 to 209, from the intersections of MacDonald Drive to Newfoundland Drive, including Logy Bay Manor, 205 Logy Bay Road); Newfoundland Drive (Odd numbers 313 to 427, from Logy Bay Road to Torbay Road); Oderin Place; Torbay Road (Even numbers 170 to 232, from MacDonald Drive to Newfoundland Drive including, Torbay Road Apartments, 170 Torbay Road).	300					
19	ST. JOHN'S: Crabapple Place; Lansdowne Place; Lorne Place; Mackenzie Street; Meighen Street; Pearson Street; and Tupper Street.	391					
20	ST. JOHN'S: Birchwynd Street; Carrick Drive (Odd numbers 1 to 43, west side of Carrick Drive from the intersection of Newfoundland Drive to the intersection of Hampshire Place); Coaker Place; Gleneyre Street; Kilkenny Street; Newfoundland Drive (Even numbers 342 to 364, north side of Newfoundland Drive from the intersection of Carrick Drive to the intersection of Torbay Road ); and Torbay Road (Even numbers 280 to 360, east side of Torbay Road from the intersection of Newfoundland Drive to the intersection of Highland Drive).	303					
21	ST. JOHN'S: Braemere Street; Dunlea Street; Rosscommon Place; Virginia Road; and Woodwynd Street.	253					
22	ST. JOHN'S: Highland Drive.	267					
23	ST. JOHN'S: Aspen Place; Connemara Place; Heather Place; O'Mara Place; Oakridge Drive; Tamarack Street; and Torbay Road (Even numbers 390 to 464, from the intersection of Torbay Road and Highland Drive, to the intersection of Torbay Road and the Outer Ring Road).	329					
24	ST. JOHN'S: Brighton Place; and Paddy Dobbin Drive.	218					
25	ST. JOHN'S: Bavidge Street; Bindon Place; Darcy Street; Elton Place; Kilmory Place; and Tyrone Place.	253					
26	ST. JOHN'S: Eastbourne Crescent; Errol Place; and Ronayne Place.	331					

## **ELECTORAL DISTRICT OF VIRGINIA WATERS - PLEASANTVILLE: SUMMARY OF POLLING DIVISIONS**

	Total Number of Registered Electors in District: 10,393							
Poll	Boundary Descriptions	Registered Electors						
27	ST. JOHN'S: Carrick Drive (Odd and even numbers 75 to 164); Harlow Place; Norfolk Place; and Sheffield Place.	293						
28	ST. JOHN'S: Baker Street; Chester Place; Gardiner Place; Harrogate Place; Leeds Place; Regent Street (Odd numbers 53 to 89, even numbers 60 to 120, from the intersections of Baker Street to Carrick Drive); Surrey Place.	331						
29	ST. JOHN'S: Canterbury Place; Cheyne Drive; Hebbard Place; and Stonebridge Place.	256						
30	ST. JOHN'S: Balmoral Place; Dumfries Place; Kensington Drive; Paddington Place; Regent Street (Even numbers 2 to 58, odd numbers 3 to 53, from the north and south intersections of Baker Street); and Runneymede Place.	227						
31	ST. JOHN'S: Carrick Drive (Even numbers 2 to 72, from the intersections of Newfoundland Drive to Kensington Drive, odd numbers 47 to 73, from the intersections of the Paul Reynolds Community Centre to Kensington Drive); Cartwright Place; Hampshire Place; Labrador Place; Newfoundland Drive (Even numbers 298 to 340, from the intersections of Logy Bay Road to Carrick Drive); Rigolet Crescent; and Riverside Drive East.	342						
32	ST. JOHN'S: Eastmeadows Avenue; Eastmeadows Crescent; Eastmeadows Place; Eastview Crescent; and Logy Bay Road (Odd numbers to 205, even numbers 326 to 336, from the intersections of Newfoundland Drive to Cambridge Avenue).	298						
33	ST. JOHN'S: Cambridge Avenue; Crosbie Drive; Fagan Drive; Lomac Road; Marigold Place; Parsonage Drive; Rocksley Place; Stoneley Place; and Waterview Place.	368						
34	ST. JOHN'S: Newfoundland Drive (St. John's Long Term Care Facility, 65 Newfoundland Drive, Residents of the West Wing).	93						
35	ST. JOHN'S: Newfoundland Drive (St. John's Long Term Care Facility, 65 Newfoundland Drive, Residents of the East Wing).	78						

	ELECTORAL DISTRICT OF VIRGINIA WATERS - PLEASANTVILLE: OFFICIAL RESULTS									
No.	Poll	Eligible Vot	ers	Ballots Counted						
		Revised 2021 List	Number of Swear Ins at the Polls	DAVIS, Bernard LIB	DEON, Jenn NDP	LAWLOR, Vic PC	Rejected Ballots	Total Ballots		
1	Advance Poll	10,200	110	831	246	254	5	1,336		
2	Special Ballots	10,393	-	2,650	889	970	61	4,570		
				3,481	1,135	1,224	66	5,906		

## **ELECTORAL DISTRICT OF VIRGINIA WATERS - PLEASANTVILLE VOTER TURNOUT RESULTS**

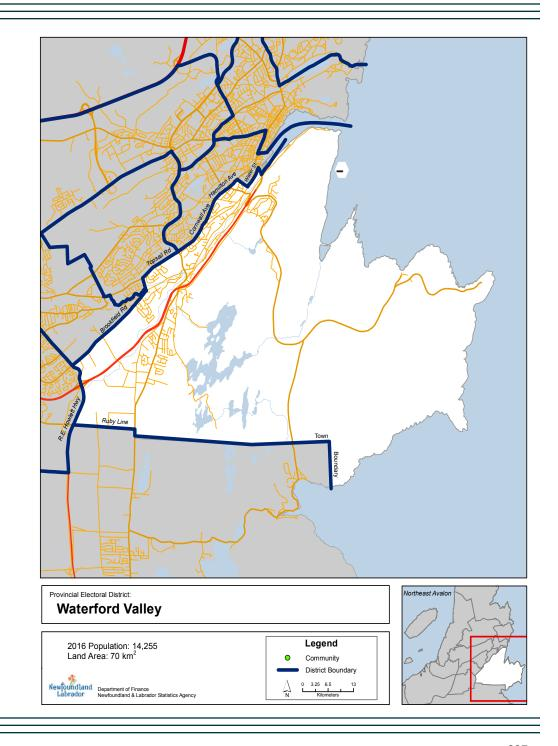
No.	Polling Division	No. of Electors	Advance Polls	Special Ballot Round One	Special Ballot Round Two	Total Voted	Turnout (%)
01	Virginia Waters - Pleasantville	351	46	82	95	223	63.53%
02	Virginia Waters - Pleasantville	349	26	53	74	153	43.84%
03	Virginia Waters - Pleasantville	238	38	33	48	119	50.00%
04	Virginia Waters - Pleasantville	318	35	51	83	169	53.14%
05	Virginia Waters - Pleasantville	362	23	39	49	111	30.66%
06	Virginia Waters - Pleasantville	416	36	63	96	195	46.88%
07	Virginia Waters - Pleasantville	252	29	47	70	146	57.94%
08	Virginia Waters - Pleasantville	486	51	155	127	333	68.52%
09	Virginia Waters - Pleasantville	301	23	50	90	163	54.15%
10	Virginia Waters - Pleasantville	333	38	67	88	193	57.96%
11	Virginia Waters - Pleasantville	359	48	70	84	202	56.27%
12	Virginia Waters - Pleasantville	357	42	82	103	227	63.59%
13	Virginia Waters - Pleasantville	319	32	70	95	197	61.76%
14	Virginia Waters - Pleasantville	290	37	62	57	156	53.79%
15	Virginia Waters - Pleasantville	325	44	53	120	217	66.77%
16	Virginia Waters - Pleasantville	262	40	36	70	146	55.73%
17	Virginia Waters - Pleasantville	316	57	56	86	199	62.97%
18	Virginia Waters - Pleasantville	300	27	43	65	135	45.00%
19	Virginia Waters - Pleasantville	394	61	79	102	242	61.42%
20	Virginia Waters - Pleasantville	300	32	73	67	172	57.33%
21	Virginia Waters - Pleasantville	253	33	56	79	168	66.40%
22	Virginia Waters - Pleasantville	271	48	66	52	166	61.25%
23	Virginia Waters - Pleasantville	331	33	77	110	220	66.47%
24	Virginia Waters - Pleasantville	228	32	35	60	127	55.70%
25	Virginia Waters - Pleasantville	256	33	73	70	176	68.75%

## **ELECTORAL DISTRICT OF VIRGINIA WATERS - PLEASANTVILLE VOTER TURNOUT RESULTS**

No.	Polling Division	No. of Electors	Advance Polls	Special Ballot Round One	Special Ballot Round Two	Total Voted	Turnout (%)
26	Virginia Waters - Pleasantville	337	40	63	88	191	56.68%
27	Virginia Waters - Pleasantville	304	44	60	87	191	62.83%
28	Virginia Waters - Pleasantville	364	47	57	132	236	64.84%
29	Virginia Waters - Pleasantville	268	61	34	70	165	61.57%
30	Virginia Waters - Pleasantville	231	44	39	69	152	65.80%
31	Virginia Waters - Pleasantville	331	60	68	65	193	58.31%
32	Virginia Waters - Pleasantville	288	49	62	61	172	59.72%
33	Virginia Waters - Pleasantville	393	54	87	122	263	66.92%
34	Virginia Waters - Pleasantville	93	0	67	0	67	72.04%
35	Virginia Waters - Pleasantville	78	0	50	0	50	64.10%
38	Virginia Waters - Pleasantville	2	0	0	2	2	100.00%

POLLING DIVISION
RECAPITULATION OF VOTES
FOR THE ELECTORAL DISTRICT OF
WATERFORD VALLEY

February 13, 2021 Provincial General Election



## **ELECTORAL DISTRICT OF WATERFORD VALLEY: SUMMARY OF POLLING DIVISIONS**

	lotal number of Polling Divisions in District: 36						
Total Number of Registered Electors in District: 10,274							
Poll	Boundary Descriptions	Registered Electors					
1	ST. JOHN'S (SHEA HEIGHTS): Barry Place; Blackhead Crescent; Blackhead Road (including Golden Vista Manor, 161 Blackhead Road); Blackhead Village Road; Cape Spear Road; Druggett Place; and Maddox Cove Road (the portion of Maddox Cove Road from Blackhead Road to the St. John's Municipal boundary).	305					
2	ST. JOHN'S (SHEA HEIGHTS): Beaver Pond Road; Hartery Crescent; Horlick Avenue; Reddy Street; Taylor's Path; Warford Road; and Whitty Place.	259					
3	ST. JOHN'S (SHEA HEIGHTS): Hennessey Place; Learning Road; Linegar Avenue; Mootrey Place; Rodgers Street; and Shea Heights Access Road.	252					
4	ST. JOHN'S (SHEA HEIGHTS): Chafe Avenue; and Dillon Crescent.	321					
5	ST. JOHN'S (SHEA HEIGHTS): Druken Crescent; and Jordan Place.	258					
6	ST. JOHN'S: Brownrigg Place; Craigmillar Avenue (odd numbers 1 to 69 south side of Craigmillar Avenue); Job Street Extension; Macklin Place; Sudbury Street (odd numbers 13 to 53, west side of Sudbury Street); Thompson Place; Topsail Road (formerly known as Old Topsail Road, even numbers 2 to 100, north side of Topsail Road) and Water Street (Odd Numbers 495 to 801 from Pitts Memorial Drive by-pass to the Crossroads of Topsail Road and Waterford Bridge Road).	268					
7	ST. JOHN'S: Davidson Place; McKay Street; McLea Place; Shaw Street (excluding Maplewood Apts, 75 Shaw Street) and Warbury Street.	319					
8	ST. JOHN'S: Eric Street including Cornwall Manor, 46 Eric Street); Hamilton Avenue (odd numbers from 199 to 373, South side of Hamilton Avenue from Sudbury Street intersection the Cornwall Avenue and Hamilton Avenue Extension crossroads); Leslie Street; and Richmond Street (odd and even numbers from 32 to 50, from the Eric Street intersection to Hamilton Avenue Intersection).	343					
9	ST. JOHN'S: Maplewood Apts (75 Shaw Street).	141					
10	ST. JOHN'S: Cornwall Crescent; Craigmillar Avenue (even numbers 4 to 160 north side of Craigmillar Avenue); Eighteenth Street; Fraser Place; and Ryan Street.	254					
11	ST. JOHN'S: Cornwall Avenue (all odd numbers); Craigmillar Avenue (odd numbers 71 to 239 south side of Craigmillar Avenue); Topsail Road (formerly known as Old Topsail Road, even numbers 102 to 258, including Avalon Terrace); and Western Avenue.	378					
12	ST. JOHN'S: Bishop Meaden Manor, 25 to 61 McLoughlan Street; and St. Luke's Nursing Home, 24 Road de Luxe; St. Luke's Cottages, 24 Road de Luxe.	184					
13	ST. JOHN'S: Blue River Place; Carriage Lane; Hazelwood Crescent (including O'Dwyer Apartments, 46 Hazelwood Crescent); Molloy's Lane; ParkHill Street; and Topsail Road (odd numbers 235 to 247 and 293 to 397 from McLoughlan Street to Columbus Drive which includes Agnes Pratt Nursing Home, 239 Topsail Road).	386					

## **ELECTORAL DISTRICT OF WATERFORD VALLEY: SUMMARY OF POLLING DIVISIONS**

	Total Number of Registered Electors in District: 10,274							
Poll	Boundary Descriptions	Registered Electors						
14	ST. JOHN'S: Banting Place; Best Place; Bowring Place; Cowan Avenue (odd numbers 15 to 49, even numbers 8 to 48); Dunscombe Place; Holbrook Avenue; Holbrook Place; Topsail Road (odd numbers 425 to 525 from Columbus Drive to Cowan Avenue) and Waterford Bridge Road (odd numbers 307 to 315, even numbers 292 to 322 including Waterford Hospital, 306 Waterford Bridge Road).	321						
15	ST. JOHN'S: Brookfield Road (odd numbers 5 to 31); Currie Place; Munn Place; Reid Street; Thomas Street and Topsail Road (odd numbers 527 to 569 from Cowan Avenue to Brookfield Road).	294						
16	ST. JOHN'S: Goodyear Place; MacNab's Lane; Midstream Place; Park Road; Perlin Street; Squires Avenue; Waterford Heights North and Waterford Heights South.	306						
17	ST. JOHN'S: Beacon Hill Crescent; Hawker Crescent; and Templeman Street.	266						
18	ST. JOHN'S: Cormack Street; Davies Place; Dickinson Place; Earhart Street; Earle Street; Grieve Street; and Southcott Place.	300						
19	ST. JOHN'S (KILBRIDE): Brookfield Road (odd numbers 61 to 307, from the intersections of Midstream Place to Commonwealth Avenue including Parkview Manor, 61 Brookfield Road); Chafe's Lane; Doyles Lane; Heavy Tree Road (even numbers 270 to 280 and odd number 291, that portion of Heavy Tree Road from the intersection of Heavy Tree Road and Brookfield Road to the intersection of Heavy Tree Road and Commonwealth Avenue); McDonald's Lane; Old Bay Bulls Road; Pearltown Road; Stanley's Lane; Tobin's Road; and Walsh's Lane.	354						
20	ST. JOHN'S (KILBRIDE): Ashbourne Drive; Brennan Field; Carondale Drive; Cedarhurst Place; Dorsey's Lane; Huntingdale Drive; and Stratford Place.	315						
21	ST. JOHN'S (KILBRIDE): Crestview Place; Densmore's Lane; Meadowgreen Place; Meadowvale Place; Old Petty Harbour Road (odd numbers 1 to 117); and Parkridge Drive.	228						
22	ST. JOHN'S (KILBRIDE): Chapman Crescent; and Old Petty Harbour Road (even numbers 88 to 198).	256						
23	ST. JOHN'S (KILBRIDE): Mooney Crescent (including Kilbride Housing Co-op, 50 to 54 Mooney Crescent); and Old Petty Harbour Road (even numbers 14 to 86, odd numbers 119 to 201).	228						
24	ST. JOHN'S (KILBRIDE): Fahey Street Extension; Kilbride Avenue; Mogridge Street; Munich Place; Rawlins Place; Shannon Place; Silverton Place; and Silverton Street.	278						
25	ST. JOHN'S (KILBRIDE): Fahey Street; Purcell Street; and Stead Place.	252						
26	ST. JOHN'S (KILBRIDE): Gorman Avenue; Gregg Place; Ireland Street; and Skanes Avenue.	233						
27	ST. JOHN'S (KILBRIDE): Coady Street ; Courtney Street; Lannon Street; and Sinnott Place.	261						
28	ST. JOHN'S (KILBRIDE): Biscay Place; Cape Pine Street; Cappahayden Street; Connolly's Lane; Gibbons Place; Griffin's Lane; St. Shotts Place; and Valleyview Road.	370						

### **ELECTORAL DISTRICT OF WATERFORD VALLEY: SUMMARY OF POLLING DIVISIONS** Total number of Polling Divisions in District: 36 Total Number of Registered Electors in District: 10,274 **Boundary Descriptions** Registered Electors ST. JOHN'S: (GOULDS): Main Road (odd numbers 1 to 15); Ruby Line (Even numbers from 24 To 230, north side of Ruby Line from Bay Bulls Road to Robert E. Howlett Memorial Drive Overpass); and Silas Road. (KILBRIDE): Bay Bulls Road (odd numbers 217 to 433, even numbers 148 to 480); Farm 236 Road and Lundrigan's Road. ST. JOHN'S (KILBRIDE): Balnafad Place; Bawnmoor Street; Cape Ballard Street; Cape Race Street; Cromdale Street; Galashiels Place; Glenlonan Street; Knapdale Place; Laggan Place; Long Beach Street; Myrick Place; Rosemarkie Street; Southern Shore Highway (also known as Irish Loop) and Tara 377 Street. ST. JOHN'S (KILBRIDE): Aylward Place; Bay Bulls Road (odd numbers 103 to 215 including Meadowland Manor, 107 Bay Bulls Road and The Kingston 31 221 Condominiums, 141 Bay Bulls Road); and Cemetery Lane. ST. JOHN'S (KILBRIDE): Bay Bulls Road (odd numbers 41 to 101, even numbers 16 to 146 including Sherwood Grove Garden Town Houses, 101 Bay 32 246 Bulls Road); Elliot's Road; and Royal Oak Drive. ST. JOHN'S: Bay Bulls Road (odd numbers 1 to 39); Hillview Drive East; Hillview Drive West; Mackey Place; Meehan's Lane; Southside Road (odd numbers 633 to 721, even numbers 634 to 826); Waterford Lane; Waterford Bridge Road (even numbers 164 to 290, odd numbers 171 to 305 which 408 includes St. Bride's Convent, 220 Waterford Bridge Road; O'Connor Residence, 230 Waterford Bridge Road and McAuley Convent, 250 Waterford Bridge Road); Westmount Place; Whelan's Lane; Williams Heights; and Williams Heights Extension. ST. JOHN'S: Chuckley Pear Place; Eaton Place; Foran Street; McLoughlan Street (excluding 25 to 61 and Bishop Meaden Manor, 30 McLoughlan Street); Pratt Place; Road de Luxe (excluding 24 Road de Luxe, St. Luke's Home); Waterford Avenue; and Waterford Bridge Road (even numbers 110 to 329 162, odd numbers 87 to 169). ST. JOHN'S: Buckley's Lane; Cousens Place; Germondale Place; Nottingham Drive; Sherwood Drive; Syme's Bridge Road; Tessier's Lane; Topsail Road (formerly known as Old Topsail Road, odd numbers 5 to 231 from Water Street to McLoughlan Street); and Waterford Bridge Road (odd numbers 1 to 276 83, even numbers 2 to 100).

ST. JOHN'S: Fort Amherst Road and Southside Road (odd and even numbers 221 to 632).

251

	ELECTORAL DISTRICT OF WATERFORD VALLEY: OFFICIAL RESULTS									
No.	Poll	Eligible Vot	Eligible Voters Ballots Counted							
		Revised 2021 List	Number of Swear Ins at the Polls	HOLDEN, Michael PC	OSBORNE, Tom LIB	YOUNG, Peter J. NDP	Rejected Ballots	Total Ballots		
1	Advance Poll	10,151	74	204	485	68	1	758		
2	Special Ballots	10,274	-	1,144	3,107	370	46	4,667		
				1,348	3,592	438	47	5,425		

### **ELECTORAL DISTRICT OF WATERFORD VALLEY VOTER TURNOUT RESULTS**

No.	Polling Division	No. of Electors	Advance Polls	Special Ballot Round One	Special Ballot Round Two	Total Voted	Turnout (%)
01	Waterford Valley	324	22	41	125	188	58.02%
02	Waterford Valley	277	7	32	118	157	56.68%
03	Waterford Valley	272	3	21	129	153	56.25%
04	Waterford Valley	336	6	35	132	173	51.49%
05	Waterford Valley	272	4	23	111	138	50.74%
06	Waterford Valley	282	24	48	91	163	57.80%
07	Waterford Valley	348	19	40	112	171	49.14%
08	Waterford Valley	357	21	64	79	164	45.94%
09	Waterford Valley	157	3	12	87	102	64.97%
10	Waterford Valley	270	28	52	105	185	68.52%
11	Waterford Valley	382	20	42	114	176	46.07%
12	Waterford Valley	201	7	59	60	126	62.69%
13	Waterford Valley	411	46	94	121	261	63.50%
14	Waterford Valley	315	18	75	79	172	54.60%
15	Waterford Valley	294	50	67	62	179	60.88%
16	Waterford Valley	330	23	82	70	175	53.03%
17	Waterford Valley	269	41	46	68	155	57.62%
18	Waterford Valley	315	39	61	89	189	60.00%
19	Waterford Valley	376	36	78	104	218	57.98%
20	Waterford Valley	319	41	55	110	206	64.58%
21	Waterford Valley	241	23	40	64	127	52.70%
22	Waterford Valley	259	25	22	76	123	47.49%
23	Waterford Valley	226	14	34	55	103	45.58%
24	Waterford Valley	285	13	52	87	152	53.33%
25	Waterford Valley	265	9	26	62	97	36.60%

### **ELECTORAL DISTRICT OF WATERFORD VALLEY VOTER TURNOUT RESULTS** No. of Advance Special Ballot Special Ballot Turnout (%) No. Polling Division Total Voted Round One Round Two Electors Polls Waterford Valley 36.33% Waterford Valley 43.73% Waterford Valley 52.97% Waterford Valley 51.71% Waterford Valley 60.37%

51.98%

48.11%

57.86%

59.65%

58.95%

48.83%

Waterford Valley

Waterford Valley

Waterford Valley

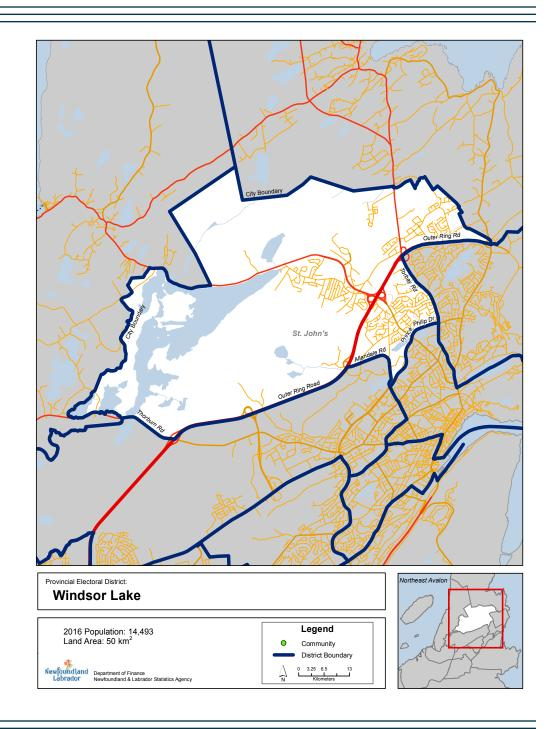
Waterford Valley

Waterford Valley

Waterford Valley

# POLLING DIVISION RECAPITULATION OF VOTES FOR THE ELECTORAL DISTRICT OF WINDSOR LAKE

February 13, 2021 Provincial General Election



# ELECTORAL DISTRICT OF WINDSOR LAKE: SUMMARY OF POLLING DIVISIONS

Total Number of Registered Electors in District: 9,444							
Poll	Boundary Descriptions	Registered Electors					
1	ST. JOHN'S: Blue Puttee Drive; Golf Course Road; McCrae Street; Sgt. Craig Gillam Avenue; Shortall Street; and Soldier Crescent.[Description]	404					
2	ST. JOHN'S: Dyer Place; Frampton Avenue; Gallipoli Street; Larner Street; O'Flynn Place; Stavanger Drive (even numbers 302 to 326, odd numbers 295 to 313); Stenlake Crescent; Trainor Place; Trebble Place; and Veitch Crescent.	399					
3	ST. JOHN'S: Aberdeen Avenue; Brooklyn Avenue; Catalina Place; Compton Place; Hyde Park Drive; Kaitlyn Place; Manchester Street; Preston Place; Snow's Lane (odd numbers 65 to 99, from the intersections of Stavanger Drive to Askay Drive) and Stavanger Drive (even numbers 328 to 374, odd numbers 315 to 415).	351					
4	ST. JOHN'S: Banikhin Place; Corporal Jamie Murphy Street; Coultas Street; Kerr Street; Oakley Place; Rowsell Place; Stanford Place; Stavanger Drive (even numbers 2 to 300, odd numbers 1 to 293); Tansley Street; and White Rose Drive.	359					
5	ST. JOHN'S: Airport Access Road; Airport North Side Road; Ann-Jeannette Place; Carolyn Drive; Fogwill Place; Green Street; Hebron Way; Hussey Drive; Leonard Place; R.C.A.F. Road; Rhaye Place; Sea Rose Avenue; and Torbay Road (odd numbers 553 to 639, even numbers 620 to 810).	340					
6	ST. JOHN'S: Harbour View Avenue; Ledrew's Road; Penney Lane (including Torbay Estates Apartments A, B, C, D, and E, 1 Penney Lane); Prim Place; and Torbay Road (odd numbers 315 to 467, from the intersections of Newfoundland Drive to the Outer Ring Road).	238					
7	ST. JOHN'S: Honeygold Place; Jackson Place; Penney Crescent; Rayson Place; Rusted Place; and Slade Place.	360					
8	ST. JOHN'S: Botwood Place; Dexter Place; Russell Street; and Stirling Crescent.	336					
9	ST. JOHN'S: Kershaw Place; Ledingham Place; Newfoundland Drive (even and odd numbers 446 to 575 from Portugal Cove Road to Torbay Road); Musgrave Street; Portugal Cove Road (even numbers 260 to 270 - The east side of Portugal Cove Road, from Mercer's Drive to Newfoundland Drive including Chancellor Park, 270 Portugal Cove Road); and Strathie Street.	451					
10	ST. JOHN'S: Coughlan Place; Kingfisher Place; Lawton Crescent; Lunenburg Street; Sackville Street; Tracey Place; and Wedgeport Road.	304					
11	ST. JOHN'S: Banff Place; Cheshire Street; Halley Drive; Inglis Place; and Jasper Street (odd and even numbers 1 to 34 from the intersections of Halifax Street to Chesire Street).	322					
12	ST. JOHN'S: Charlottetown Place; Edmonton Place; Jasper Street (Odd and even numbers 35 and higher from Chesire Street to the end of Jasper Street); Prince Charles Place; Princess Anne Place; and Toronto Street.	371					
13	ST. JOHN'S: Calgary Street; Fredericton Place; Halifax Street; Lawlor Place; MacDonald Drive (Number 158 only, north side of MacDonald Drive from Portugal Cove Road to Torbay Road); Mercer's Drive; Quebec Street; Sydney Place; and Winnipeg Street.	380					
14	ST. JOHN'S: Escasoni Place; Ottawa Street; Parliament Place; Parliament Street; Regina Place; Vancouver Street; Whitehorse Place; and Yellowknife Street.	343					

## **ELECTORAL DISTRICT OF WINDSOR LAKE: SUMMARY OF POLLING DIVISIONS**

	Total Number of Registered Electors in District: 9,444	
Poll	Boundary Descriptions	Registered Electors
15	ST. JOHN'S: Branscombe Street; Lancaster Street; and Ventura Place.	286
16	ST. JOHN'S: Ben Avon Place; Cahill Drive; Dumbarton Place; Durness Street; Hall's Road; Jesseau Place; and McNiven Place.	332
17	ST. JOHN'S: Barnwell Street; Crambrae Street; Gairlock Street; Kincaid Street; MacBeth Drive; and Turnberry Street.	372
18	ST. JOHN'S: Cedar Drive; Cherokee Drive; and Otter Drive.	239
19	ST. JOHN'S: Airport Heights Drive; Argus Place; Avenger Place; Canso Place; Elderberry Place; Electra Drive; Hornet Drive; and Spitfire Drive.	335
20	ST. JOHN'S: Amelia Street; Burry Port Street; Firdale Drive; Oakmount Street; Penetanguishene Road; and Sabre Street.	361
21	ST. JOHN'S: Alder Place; Autumn Drive; Forde Drive; Galaxy Crescent; Hercules Place; Malka Drive; Newhook Place; Parker's Pond Road; and Savannah Park Drive.	388
22	ST. JOHN'S: Caravelle Place; Cessna Street; Falcon Place; Legacy Place; Navajo Place; Piper Street; Seminole Drive; and Viscount Street.	353
23	ST. JOHN'S: Airport Place; Airport Road; Aviation Court; Beauford Place; Chinook Lane; Craig Dobbin Way; International Place; Lockheed Street; Major's Path; Portugal Cove Road (even numbers 494 to 816); Radio Range Road; Rhodora Street (including Windsor Condominiums, 25 Rhodora Street and Wellington Condominiums, 27 Rhodora Street); and Vanguard Court.	323
24	ST. JOHN'S: Bell's Turn (even and odd numbers 2 to 24 south side of Higgins Line); Bradshaw Place; Conroy Place; Fox Avenue; Furlong Street; Higgins Line (odd numbers 135 to 169 and even numbers 142 to 176, from the intersections of Ridge Road to Portugal Cove Road); Hunt Place; Johnson Crescent; Limerick Place; Morison Place; Portugal Cove Road (odd numbers 243 to 283 from London Road to Higgins Line); and Ridge Road.	359
25	ST. JOHN'S: Belfast Street; Bonnycastle Crescent; Dublin Road; Higgins Line (odd and even numbers 83 to 120 from Allandale Road to London Road); London Road; Maypark Place; Portugal Cove Road (odd numbers from 203 to 237, the west side of Portugal Cove Road from Prince Philip Parkway to London Road and even numbers 232 to 256, the east side of Portugal Cove Road from the intersections of MacDonald Drive to Mercer's Drive); Prince Philip Drive (the north side of Prince Philip Drive from the intersections of Allandale Road to Portugal Cove Road); Somerset Place; and Sussex Place.	307
26	ST. JOHN'S: Aylward's Lane; Bell's Turn (odd and even numbers 29 to 57 north side of Higgins Line); Blackwood Place; Gilmore Street; McGrath Place East; Pinsent Place; Portugal Cove Place (including Greycliffe, 304 Portugal Cove Place); and Withers Place.	302
27	ST. JOHN'S: Brophy Place; Doheney Place; Geoffrey Place; Hunt's Lane; Kelly Street; and Kildare Place.	236
28	ST. JOHN'S: Alice Drive; Allandale Road (odd and even numbers 259 to 486, The north-west portion of Allandale Road from the intersection of the Outer Ring Road to the end of Allandale Road); Edgecombe Drive; Fergus Place; Gloucester Street; Groves Road (odd and even numbers from 277 to 443, the north-west portion of Groves Road from the intersection of the Outer Ring Road to the end of Groves Road); Pitcher's Path and Thorburn Road (even numbers 640 to 760).	293

	ELECTORAL DISTRICT OF WINDSOR LAKE OFFICIAL RESULTS									
No.	Poll	Eligible Vot	ers	Ballots Counted						
		Revised 2021 List	Number of Swear Ins at the Polls	CROSBIE, HOGAN, SHEA, Rejected Total Ches John Tomas Ballots Ballots PC LIB NDP						
1	Advance Poll	9,304	121	523	725	120	3	1,371		
2	Special Ballots	9,444	-	1,631	1,963	352	36	3,982		
				2,154	2,688	472	39	5,353		

## **ELECTORAL DISTRICT OF WINDSOR LAKE VOTER TURNOUT RESULTS**

No.	Polling Division	No. of Electors	Advance Polls	Special Ballot Round One	Special Ballot Round Two	Total Voted	Turnout (%)
01	Windsor Lake	439	68	127	124	319	72.67%
02	Windsor Lake	416	56	86	154	296	71.15%
03	Windsor Lake	358	69	92	78	239	66.76%
04	Windsor Lake	393	43	97	149	289	73.54%
05	Windsor Lake	335	46	22	72	140	41.79%
06	Windsor Lake	254	22	21	70	113	44.49%
07	Windsor Lake	371	59	58	112	229	61.73%
08	Windsor Lake	333	54	57	98	209	62.76%
09	Windsor Lake	460	35	104	100	239	51.96%
10	Windsor Lake	309	30	48	93	171	55.34%
11	Windsor Lake	314	64	59	75	198	63.06%
12	Windsor Lake	379	88	45	92	225	59.37%
13	Windsor Lake	383	63	70	99	232	60.57%
14	Windsor Lake	355	64	39	100	203	57.18%
15	Windsor Lake	295	54	40	79	173	58.64%
16	Windsor Lake	352	67	37	124	228	64.77%
17	Windsor Lake	394	56	67	110	233	59.14%
18	Windsor Lake	251	31	36	85	152	60.56%
19	Windsor Lake	449	31	125	99	255	56.79%
20	Windsor Lake	386	53	43	114	210	54.40%
21	Windsor Lake	403	53	55	117	225	55.83%
22	Windsor Lake	384	51	75	114	240	62.50%
23	Windsor Lake	331	50	67	93	210	63.44%
24	Windsor Lake	371	37	72	102	211	56.87%

ELECTORAL DISTRICT OF WINDSOR LAKE VOTER TURNOUT RESULTS								
No.	Polling Division	No. of Electors	Advance Polls	Special Ballot Round One	Special Ballot Round Two	Total Voted	Turnout (%)	
25	Windsor Lake	309	51	63	78	192	62.14%	
26	Windsor Lake	298	28	32	55	115	38.59%	
27	Windsor Lake	238	8	11	39	58	24.37%	
28	Windsor Lake	304	23	25	63	111	36.51%	

	May 27 1949	Nov 26 1951	Oct 2 1956	Aug 20 1959	Nov 19 1962	Sep 8 1966	Oct 28 1971	Mar 24 1972	Sep 16 1975	Jun 18 1979
Number of Electoral Districts	25	25	35	35	41	41	41	41	51	52
Number of Seats	28	28	36	36	42	42	42	42	51	52
LIB Candidates Nominated	28	28	35	32	42	42	42	41	51	52
NL Alliance Candidates Nominated	-	-	-	-	-	-	-	-	-	-
NL Party Candidates Nominated	-	-	-	-	-	-	-	-	-	-
NDP Candidates Nominated	0	0	0	18	6	3	19	3	17	51
PC Candidates Nominated	28	23	31	32	35	38	42	41	51	52
The Labrador Party Candidates Nominated	-	-	-	-	-	-	-	-	-	-
Independent/Non-Affiliated Candidates Nominated	2	3	11	12	3	7	5	10	32	7
Candidates Nominated (Total)	58	54	77	94	86	90	108	95	151	162
Candidates Elected by Acclamation	-	5	4	1	3	3	-	1	-	-
LIB Candidates Elected	22	24	32	31	34	39	20	9	16	19
NL Alliance Candidates Elected	-	-	-	-	-	-	-	-	-	-
NL Party Candidates Elected	-	-	-	-	-	-	-	-	-	-
NDP Candidates Elected	-	-	-	0	0	0	0	0	0	0
PC Candidates Elected	5	4	4	3	7	3	21	33	30	33
The Labrador Party Candidates Elected	-	-	-	-	-	-	-	-	-	-
Independent/Non-Affiliated Candidates Elected	1	0	0	2	1	0	1	0	5	0
Candidates Elected (Total)	28	28	36	36	42	42	42	42	51	52

	May 27 1949	Nov 26 1951	Oct 2 1956	Aug 20 1959	Nov 19 1962	Sep 8 1966	Oct 28 1971	Mar 24 1972	Sept 16 1975	Jun 18 1979
Liberal Votes Received	108,802	83,628	75,883	75,560	72,319	91,613	102,775	77,849	82,270	95,943
NL Alliance Votes Received	-	-	-	-	-	-	-	-	-	-
NL Party Votes Received	-	-	-	-	-	-	-	-	-	-
NDP Votes Received	-	-	-	9,352	4,479	2,725	4,075	410	9,653	18,507
PC Votes Received	55,111	46,782	36,591	33,002	45,055	50,316	118,899	126,508	101,106	119,151
The Labrador Party Votes Received	-	-	-	-	-	-	-	-	-	-
Independent/Non-Affiliated Votes Received	2,642	1,156	1,964	12,411	1,348	3,548	5,804	4,307	28,879	2,786
Rejected Ballots	880	837	1,027	823	759	1,169	2,020	1,004	971	748
Votes Cast (Total)	168,435	132,403	115,465	131,148	123,990	149,371	233,573	210,078	222,789	237,135
Registered Voters (Total)	176,281	176,281	189,240	189,240	211,921	239,616	265,653	265,653	306,427	322,239
District in which Election Voided	0	0	0	0	0	0	0	1	0	0

	Apr 6 1982	Apr 2 1985	Apr 20 1989	May 3 1993	Feb 22 1996	Feb 9 1999	Oct 21 2003	Oct 9 2007	Oct 11 2011	Nov 30 2015
Number of Electoral Districts	52	52	52	52	48	48	48	48	48	40
Number of Seats	52	52	52	52	48	48	48	48	48	40
LIB Candidates Nominated	52	52	52	52	48	48	48	47	48	40
NL Alliance Candidates Nominated	-	-	-	-	-	-	-	-	-	-
NL Party Candidates Nominated	-	-	-	-	-	7	-	-	-	-
NDP Candidates Nominated	23	49	36	52	20	35	34	36	48	40
PC Candidates Nominated	52	52	52	52	48	48	48	48	48	40
The Labrador Party Candidates Nominated	-	-	-	-	-	-	4	1	-	-
Independent/Non-Affiliated Candidates Nominated	2	5	6	10	8	8	9	3	3	4
Candidates Nominated (Total)	129	158	146	166	124	146	143	135	147	124
Candidates Elected by Acclamation	-	-	-	-	-	-	-	1	-	-
LIB Candidates Elected	8	15	31	35	37	32	12	3	6	31
NL Alliance Candidates Elected	-	-	-	-	-	-	-	-	-	-
NL Party Candidates Elected	-	-	-	-	-	0	-	-	-	-
NDP Candidates Elected	0	1	0	1	1	2	2	1	5	2
PC Candidates Elected	44	36	21	16	9	14	34	44	37	7
The Labrador Party Candidates Elected	-	-	-	-	-	-	-	-	-	-
Independent/Non-Affiliated Candidates Elected	0	0	0	0	1	0	0	0	0	0
Candidates Elected (Total)	52	52	52	52	48	48	48	48	48	40

	Apr 6 1982	Apr 2 1985	Apr 20 1989	May 3 1993	Feb 22 1996	Feb 9 1999	Oct 21 2003	Oct 9 2007	Oct 11 2011	Nov 11 2015
Liberal Votes Received	87,228	102,016	137,271	148,274	157,229	132,399	92,152	48,598	42,417	114, 272
NL Alliance Votes Received	-	-	-	-	-	-	-	-	-	-
NL Party Votes Received	-	-	-	-	-	2,562	-	-	-	-
NDP Votes Received	9,371	39,954	12,929	22,399	12,706	21,962	19,048	19,028	54,713	24, 176
PC Votes Received	152,966	134,893	138,609	127,150	110,312	108,772	162,949	155,972	124,523	60143
The Labrador Party Votes Received	-	-	-	-	-	-	-	68	-	-
Independent/ Votes Received	425	778	2,138	3,967	5,111	1,112	998	446	430	1,344
Rejected Ballots	1,034	861	838	841	847	822	790	1,040	759	899
Votes Cast (Total)	251,024	278,502	291,785	302,631	286,205	267,629	278,328	225,152	222,842	200,834
Registered Voters (Total)	359,087	361,087	367,912	361,912	384,709	384,709	383,783	367,561	384,821	363,207
District in which Election Voided	0	0	0	1	0	0	0	1	0	0

	May 16 2019	Feb 13 2021
Number of Electoral Districts	40	40
Number of Seats	40	40
LIB Candidates Nominated	40	40
NL Alliance Candidates Nominated	9	6
NL Party Candidates Nominated	-	-
NDP Candidates Nominated	14	33
PC Candidates Nominated	39	40
The Labrador Party Candidates Nominated	-	-
Independent/Non-Affiliated Candidates Nominated	9	8
Candidates Nominated (Total)	111	127
Candidates Elected by Acclamation	0	0
LIB Candidates Elected	20	22
NL Alliance Candidates Elected	0	0
NL Party Candidates Elected	-	-
NDP Candidates Elected	3	2
PC Candidates Elected	15	13
The Labrador Party Candidates Elected	-	-
Independent/Non-Affiliated Candidates Elected	2	3
Candidates Elected (Total)	40	40

	May 16 2019	Feb 13 2021
Liberal Votes Received	93,745	86,180
NL Alliance Votes Received	5,086	557
NL Party Votes Received	-	-
NDP Votes Received	13,434	14,324
PC Votes Received	90,689	69,314
The Labrador Party Votes Received	-	-
Independent/Non-Affiliated Votes Received	10,096	8,257
Rejected Ballots	1,757	1,375
Votes Cast (Total)	214,807	180,007
Registered Voters (Total)	354,136	371,988
District in which Election Voided	0	0

# Appendix A:

# Report of the Chief Electoral Officer on Part I Adaptions for the 51st General Election

Appendix 357

# Report of the Chief Electoral Officer on Part I Adaptations for the 51st General Election



Honourable Derek Bennett Speaker House of Assembly Main Floor, East Block Confederation Building St. John's, NL

#### Dear Speaker:

In accordance with section 10(3) of the **Elections Act, 1991** please find enclosed my report detailing the adaptations made by the Chief Electoral Officer to Part I of the **Elections Act, 1991**.

Best regards,

Bruce Chaulk, MBA, CPA, CMA

**Chief Electoral Officer** 

#### Introduction

This report is provided in accordance with section 10(1) of the **Elections Act, 1991** ("Act") and provides details about which sections of Part I of the Act were adapted based on the exigencies that arose during General Election 51.

At the outset, let me advise that prior to the election, Elections NL had secured additional resources for the provision of special ballot voting, hired additional staff, and obtained personal protective equipment to conduct the general election. Elections NL was reasonably prepared to safely conduct in person polling on February 13, 2021.

Despite our efforts, Elections NL had no control over the largescale refusal of staff to work at the polls on polling day because of the highly contagious Covid-19 UK variant. Furthermore, Elections NL had no control over the owners of properties rented for polling stations refusing to allow Elections NL to conduct a poll in their facilities on polling day because of the UK variant. Finally, at the time Alert Level 5 was announced on the evening of February 12, 2021, it was unknown how long the lockdown would continue, and if following the lock down election workers would be willing to resume their duties at a traditional polling station.

Although section 87 of the Act contemplates that a poll may not be able to open on a given day due to an obstruction or delay due to weather, it was not reasonable or practical to use this section to suspend polling one day at a time for an indefinite time for every poll. Despite the obvious problem of securing election workers and polling stations, suspending polling one day at a time would not permit Elections NL to provide adequate notice to the electors of the location of their polling station. Utilizing the special ballot provisions was the safest and most expedient option for the electorate.

The options available to Elections NL to conduct the vote were limited by the legislation. Interestingly, New Brunswick, has recently passed Bill 45, "An Act Respecting Municipal Elections in 2021". It appears that although New Brunswick had a successful General Election in 2020 they learned from our experience and have included explicit language in Bill 45 that addresses "lockdown" and the powers of suspending and resuming the election process based upon Alert Levels. This explicit authorization is not present in our Act and adaptations were necessary.

### **Adaptations**

The authority for the Chief Electoral Officer to adapt provisions of Part I of the Act is provided by section 10(1) of the Act which states:

Where during the course of an election it appears to the Chief Electoral Officer that, by reason of a mistake, miscalculation, emergency or unusual or unforeseen circumstance, a provision of this Part does not accord with the exigencies of the situation, the Chief Electoral Officer may, by particular or general instructions, extend the time for doing an act, increase the number of election officers or polling stations or otherwise adapt a provision of this Part to the execution of its intent, to the extent that he or she considers necessary.

The first adaptation of the Act was to permit, where requested by the Candidate or the political party, for a Candidate to file their nomination papers at Elections NL headquarters instead of with the returning officer in the District as required by section 68(1)(b). Elections NL then forwarded the nomination package to the returning officer for their review.

On February 12, 2021, the decision was made to suspend in person voting and pivot to a special ballot process for the balance of the election. At the time this decision was made, it was not possible to determine how long it would be until it would be possible to have in person voting. In 2020, the move from Alert Level 5 to Alert Level 2 took 100 days. In February 2021, the province, and particularly the Avalon region, was dealing with a highly contagious UK variant and the length of the shutdown and the impact it may have on the future ability to retain election workers and facilities was impossible to predict due to the anxiety around the variant and Covid spread. The only reasonable alternative at the time was to conduct the election using the special ballot provisions. While not ideal, this method of voting ensured the protection and safety of the electorate and Election NL workers.

The decision to move to special ballots for the balance of the election was accomplished by extending the time to apply for a special ballot. This was set initially at February 15, 2021 but was changed to February 19, 2021 to give electors additional time to apply. These changes were made in accordance with section 86(4) and extending the time in section 86(4) from 6pm to 8pm on that day.

To ensure that availability of technology would not be an issue for electors, it was decided to include the ability of an elector to call Elections NL to apply for a mail out ballot. This was done in accordance with section 86(3) of the Act and was considered to be an acceptable method to apply.

Section 86.4(4) requires the Chief Electoral Officer to set the time for the return of the completed ballot. The initial date was set with reference to a post mark date of March 5, 2021. However, the Act requires a deadline for the return of the completed kit. As such, the return date was set to be March 25, 2021 at 4pm.

Section 86.5(1) of the Act indicates that only the registered political parties that have membership in the House of Assembly at the time the writ is issued are permitted to have a scrutineer present for the counting of special ballots. Given the decision to complete the election exclusively by special ballot, non-affiliated candidates and the NL Alliance were permitted to appoint a scrutineer to witness the counting process. In an effort to balance transparency and safety of staff,

Elections NL also established a virtual portal whereby a scrutineer could view the entire facility as well as review any ballots or declaration envelopes that were being rejected.

In accordance with section 134, advance polls are normally counted at the polling station after the polls close on polling day. As there was no in-person voting on polling day, the decision was made to have the ballot boxes returned to the Elections NL district returning office for safekeeping until returned to Elections NL headquarters. Instead of the advance polls being counted in the district by the deputy returning officer and poll clerk assigned to that particular poll, it was decided to have the ballots counted at Elections NL Headquarters utilizing senior staff that included returning officers, election clerks and special ballot officers. These counts were conducted over a period of 5 evenings from March 16th – 20th in the presence of Elections NL staff, scrutineers from three of the political parties, and the scrutineers for two of the non-affiliated candidates.

Section 153 requires the returning officer and election clerk for a particular district to perform the official addition of the polls. As the counts were all completed at Elections NL headquarters, the official addition was overseen by the Director of Election Operations and were completed by senior Elections NL staff in the presence of scrutineers from three of the political parties and scrutineers from two candidates.

Section 10(3) of the Act requires that the Chief Electoral Officer report to the speaker within 30 days after polling day instructions issued under section 10(1). It was not possible to produce that report within that timeline as the election was still in progress. To follow the intent of that section the date for the issuance of that report would be 30 days after March 27, 2021 which would be April 26, 2021.

The final instruction was with respect to the provision of the list of electors that is provided to the registered political parties on April 1 of each year in accordance with section 74(4)(a). As the official addition was held on March 30, 2021, it was not possible to have the list prepared for April 1. As the preparation process for the issuance of the list takes approximately 6 weeks it will be delayed until May 17, 2021.

## **Applicable Legislation**

- **10.** (1) Where during the course of an election it appears to the Chief Electoral Officer that, by reason of a mistake, miscalculation, emergency or unusual or unforeseen circumstance, a provision of this Part does not accord with the exigencies of the situation, the Chief Electoral Officer may, by particular or general instructions, extend the time for doing an act, increase the number of election officers or polling stations or otherwise adapt a provision of this Part to the execution of its intent, to the extent that he or she considers necessary.
  - (2) Notwithstanding subsection (1), the Chief Electoral Officer may not
- (a) permit a nomination paper to be received by a returning officer on nomination day after the time provided for it to be received under this Part in respect of that day; or
- (b) permit a vote to be cast before or after the hours fixed in this Part for the opening and closing of the poll on an ordinary polling day or on the days on which an advance poll is held.
  - (3) The Chief Electoral Officer shall, within 30 days of polling day, report to the speaker instructions issued under subsection (1).
- (4) The speaker shall lay before the House of Assembly a report made under subsection
- (3) within 5 days after receiving it or if the House of Assembly is not then sitting within 5 days after the House of Assembly resumes sitting.
- 68. (1) Ten or more electors qualified to vote in an electoral district for which an election is to be held may nominate a candidate for the electoral district
- (a) by signing a nomination paper in the prescribed form stating the nominee's name, the place where he or she is ordinarily resident, and his or her address for service of process and papers under this Act and his or her political affiliation; and
- (b) by filing the nomination paper with the returning officer between the date of the proclamation commencing the election and the close of nominations.
- (2) A returning officer shall not refuse to accept a nomination paper for filing by reason of the ineligibility of the candidate nominated, unless the ineligibility appears on the nomination paper.
  - (3) A nomination paper that a returning officer has refused to accept for filing may be replaced by another nomination paper or may be corrected, except

that a new or corrected nomination paper shall be filed with the returning officer not later than the time for the close of nominations.

#### 74(4) The Chief Electoral Officer shall

- (a) on April 1 of each year furnish to each political party registered under Part III a copy of the list of electors for the electoral districts involved in the election; and
- **86.** (1) An elector who is qualified to vote at an election and who has reason to believe that he or she will have difficulty voting at an advance poll or at the poll on polling day may apply to vote by special ballot.
  - (2) A person who is detained in a penitentiary or jail in the province or who is in detention at the Waterford Hospital may vote only by special ballot.
  - (3) An application to vote by special ballot may be made by those methods that are acceptable to the Chief Electoral Officer.
- (4) An application to vote by special ballot may be made to the office of the Chief Electoral Officer beginning not more than 4 weeks before the issue of the writ of election and ending at 6:00 p.m. on a day to be determined by the Chief Electoral Officer.
  - (5) An application to vote by special ballot shall contain the information that the Chief Electoral Officer may require, including
  - (a) the name of the applicant and the address of the applicant's residence in the province;
  - (b) proof of the applicant's identity by reference to documents of a class determined by the Chief Electoral Officer; and
  - (c) the applicant's mailing address
  - (6) A person who knowingly makes a false statement in an application under this section is guilty of an offence.
  - (7) Section 91 and subsections 92(2) and (3) shall not apply to a special ballot.
- 86.3 (1) On receipt of an application under section 86, the Special Ballot Administrator or his or her designate shall
  - (a) ensure that the applicant's name is on the list of electors for the polling division in which he or she would otherwise vote;
  - (b) if the application is in order, issue a special ballot kit to the applicant after the close of nominations; and

- (c) cross out the name of the applicant as it appears on the list, noting in the margin "special ballot issued".
- (2) Where an application is received from a person whose name does not appear on the list of electors for the polling division in which he or she resides, the Special Ballot Administrator or his or her designate shall, if satisfied that the person is qualified to vote,
  - (a) add the person's name to the list of electors;
  - (b) if the application is in order, issue a special ballot kit to the applicant after the close of nominations; and
  - (c) cross the person's name off the list and note in the margin "special ballot issued".
- (3) Once an elector's application to vote by special ballot has been accepted, a special ballot kit shall be issued to the elector after the close of nominations.
  - (4) An elector who is issued a special ballot kit may only vote by special ballot.
- **86.4** (1) On receipt of the special ballot kit, the elector shall mark the ballot by forming the letter "X" with a pen or pencil of any colour within the space on the ballot containing the name and particulars of the candidate for whom he or she intends to vote.
- (1.1) Where a special ballot does not list the name and particulars of each candidate, the special ballot kit shall include a document with the name and particulars of each candidate.
- (2) Notwithstanding subsection (1), where the special ballot does not list the name and particulars of each candidate, the elector shall mark the ballot by printing with a pen or pencil of any colour, in the space provided, the name of the candidate, or the name of the candidate and the name of the political party of the candidate.
  - (3) After marking the ballot, the elector shall
  - (a) place the marked ballot in the ballot envelope;
  - (b) seal the ballot envelope;

- (c) place the sealed ballot envelope in the declaration envelope;
- (d) complete and sign the declaration;
- (e) place the sealed declaration envelope in the return envelope; and
- (f) seal the return envelope.
- (4) The return envelope, when sealed, shall be forwarded to the Office of the Chief Electoral Officer so that it reaches the office before a time on a day prior to polling day to be determined by the Chief Electoral Officer.
  - (5) A special ballot kit shall be distributed to an elector by an election official only.
  - (6) A special ballot kit shall be returned to the Chief Electoral Officer by the elector or an election official only.
  - (7) Where a voter requires assistance in the completion of his or her special ballot, that assistance shall be provided by an election official only.
- **86.5** (1) The leaders of registered political parties having membership in the House of Assembly at the time the writ is issued shall each designate a representative, to act as scrutineer, who may be present during the verification of the declaration envelopes referred to in subsection 86.6(2) and during each stage of the procedure for the counting of the special ballots.
- (2) The representatives designated under subsection (1) shall swear an oath or make an affirmation in the prescribed form to keep secret the results of the voting by special ballot.
- (3) The Chief Electoral Officer may appoint those special ballot officers the Chief Electoral Officer considers necessary to assist the Special Ballot Administrator.
- (4) The special ballot officers appointed under subsection (3) shall swear an oath or make an affirmation in the prescribed form to keep secret the results of the voting by special ballot.
- **87.** (1) Notwithstanding paragraph 10(2)(b), where because of obstruction or delay due to weather, or where for another appropriate reason, a returning officer or a deputy returning officer is prevented or hindered from proceeding with or taking the poll in a polling division or in a part of a division, the returning officer may, with the prior approval of the Chief Electoral Officer, direct that the taking of the poll in that polling division or part be adjourned or deferred until the next

day, not being Sunday or a holiday as defined in the Labour Standards Act, and the next succeeding day also, if necessary, in order to complete the taking of or to take the poll.

- (2) Where the taking of the poll is adjourned or deferred under subsection (1), the returning officer shall, if the circumstances permit, post a notice of the adjournment or deferral as soon as possible afterward at a conspicuous place in the polling division concerned.
- (3) Where the taking of a poll is adjourned or deferred under subsection (1), the taking of the poll shall be completed or the poll shall be taken on the day to which the taking has been adjourned or deferred.
- (4) An adjourned or deferred poll shall be conducted in all respects in the same manner as is provided by this Part for the holding of the poll on the ordinary day of polling and is, in all respects and for all purposes, of the same effect as if it had been held on the ordinary day of polling.
- **134.** At the hour fixed for the closing of the poll on the ordinary polling day, the deputy returning officer in charge of an advance poll, shall, in the presence of those candidates and scrutineers who may be present, open the ballot box, count the votes, and perform all other duties required of a deputy returning officer in charge of a polling station on the ordinary polling day.
- **153.** (1) On the 3rd day after polling day, unless prevented by inclement weather and in that case on the next day when the weather permits, the returning officer, at the place, date and hour fixed for the official addition of the polls, and in the presence of the election clerk and of the candidates or their scrutineer, shall open the ballot boxes, and, from the official statements of the poll contained in them, together with the statements of the results of the voting by special ballot communicated under section 86.7, shall add together the number of votes given for each candidate.
- (2) Where, at the official addition of the votes, none of the candidates or his or her scrutineer is present, the returning officer shall find at least 2 electors who shall remain in attendance until the official addition of the votes has been completed by the returning officer.



39 Hallett Crescent St. John's, NL A1B 4C4

Telephone (Local or Toll-Free): (1-877) 729-7987

Website: www.elections.gov.nl.ca

E-mail: enl@gov.nl.ca
Twitter: @NLElections